





Smart City



Piattaforma Km4City PISA

http://www.disit.org/km4city

Paolo Nesi, paolo.nesi@unifi.it

http://www.disit.org/7141

www.Km4City.org













Open Urban Platform for a Sentient Smart City

Km4City platform is a Smart City tools for implementing the city vision, monitoring the city evolution, diffusely providing new services for improving quality of life of city users, for the city economic grow; stimulating city users; since an attractive city is a `city that produces` in which users are happy and proud.

www.Km4City.org



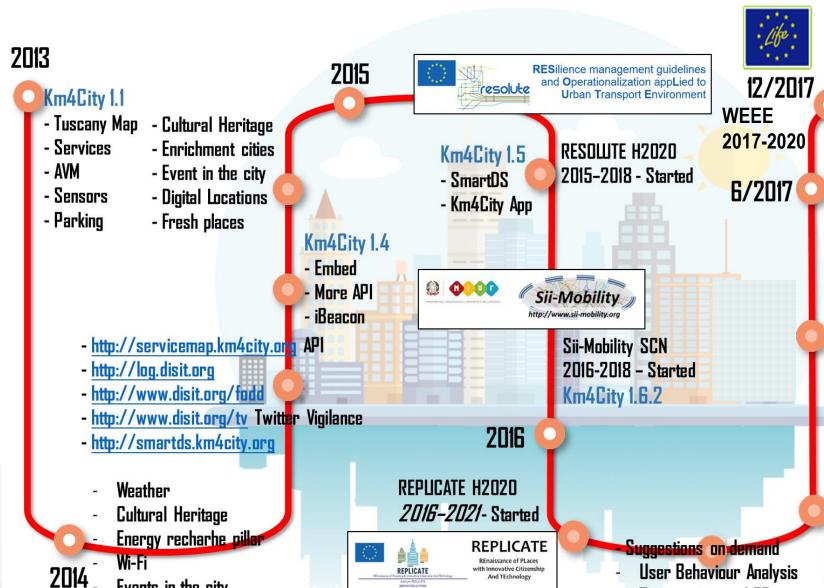
Events in the city





Km4City Roadmap





waste

Snap4City

SELECT

Territorial areas and paths

Health, Bike sharing

Statistics, Energy, ICT, ...

E-vehicles

Risk analysis

Environmental, water

Data Licensing models

Energy Meters

Fi-Ware compliant FIWARE

More Sensors, IOE, IOT

- Dashboard Builder

- Territorial areas and paths

User Engagement

- Mobility and transport

- Resilience Decision Support

GHOST SIR 2016-2019 - Started



Trajectories and OD



IOT/IOE **Monitoring**

Smart City IOT integration

Living Lab

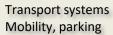


6/2018

SMARTCITY **EXPO WORLD CONGRESS**

11/2018

2021





Public Services Govern, events, ...



Sensors, IOT Cameras, ..



Slow and Real Time data flows

Static,

Cloud

architecture

parallel a

Distributed and

DISCES

Environment, Water, energy



Shops, services, operators



Social Media WiFi, network



Km4City Smart City Engine



Big Data Analytics



Smartening Tools



Development Tools



City Operators and Decision Makers

Firenze (Apress) (1.560)

Firenze (Apress) (





KM 4 CITY

Sii-Mobility

ServiceMap browser



Twitter Vigilance



Analyzers of City User Behavior



Tools for Final Users

Mobile e Web Apps







API

City

Smart

Km4City



Km4City: Open Urban Platform for Smart Sentient Cities www.km4city.org









www.disit.org





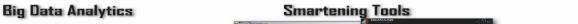
Smart City API

















Living Lab Development Tools



Smart City Living Lab Large Industries OO Early Adopters

Start-ups

Research Groups

City Operators

Community Building City Users

Advertisers

Corporations

Category Associations

Technology **Providers**

Inhouse Companies

Smart City Data Aggregator and Service Provider

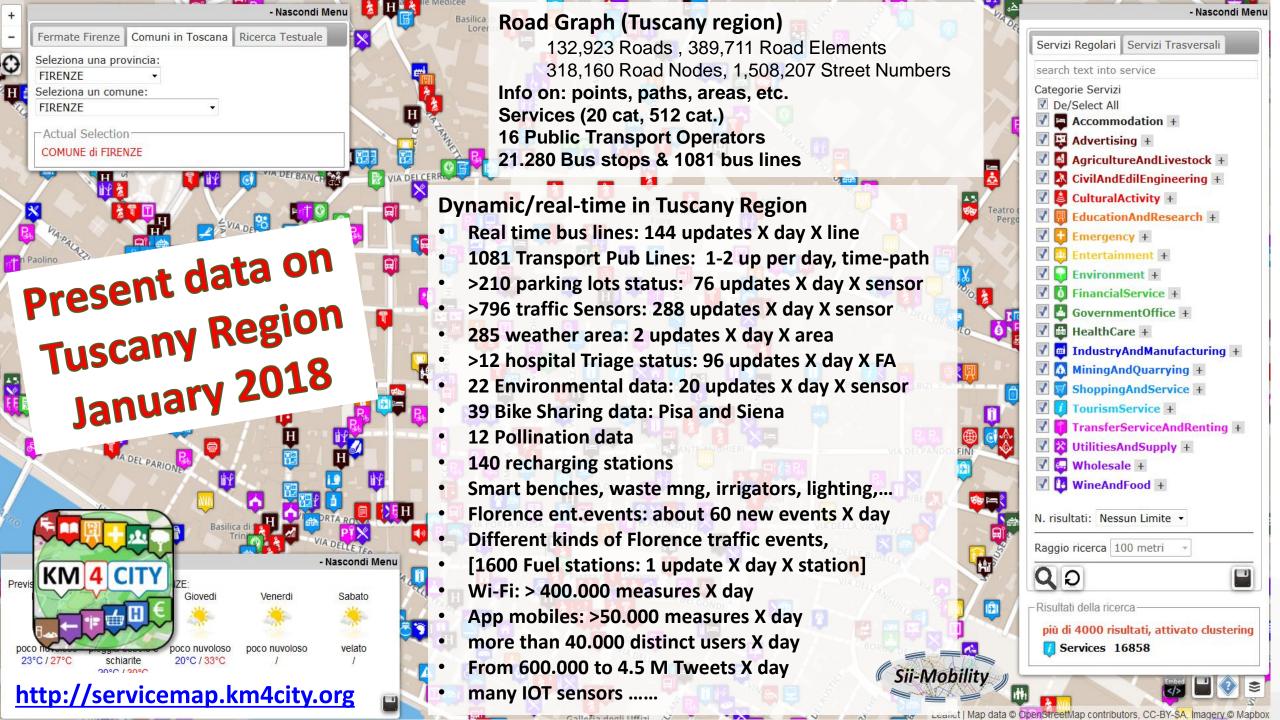


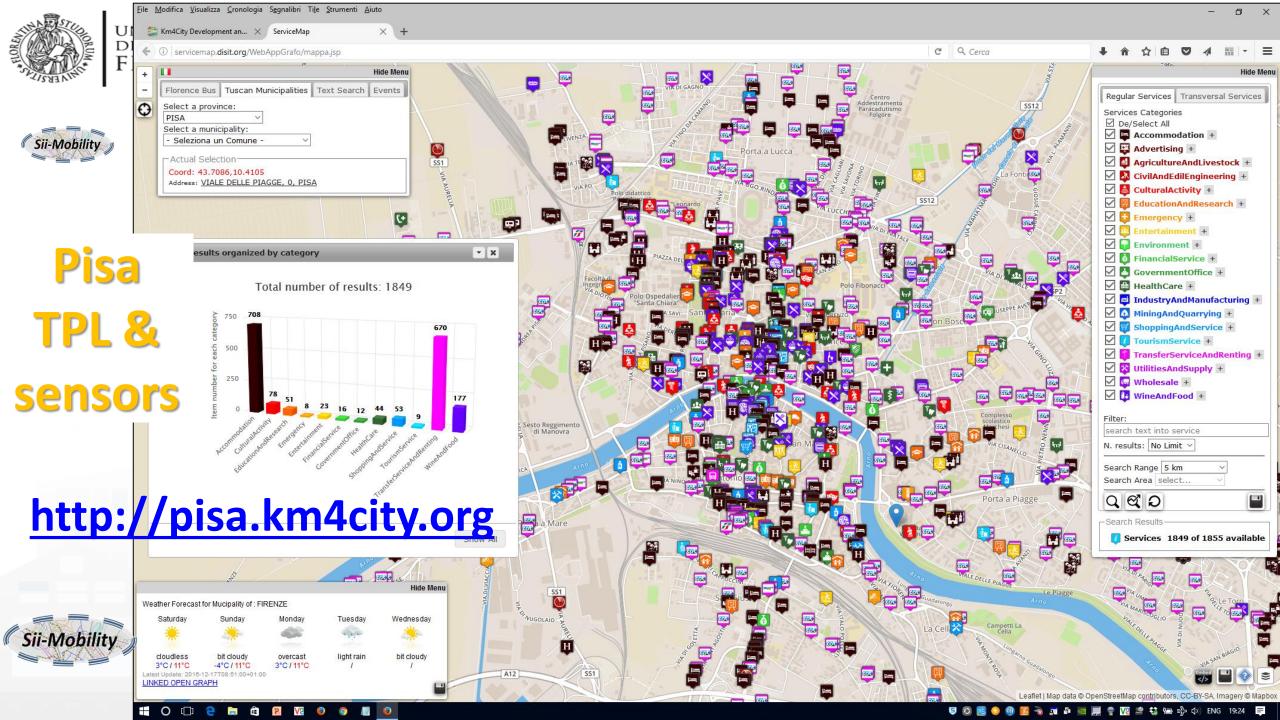










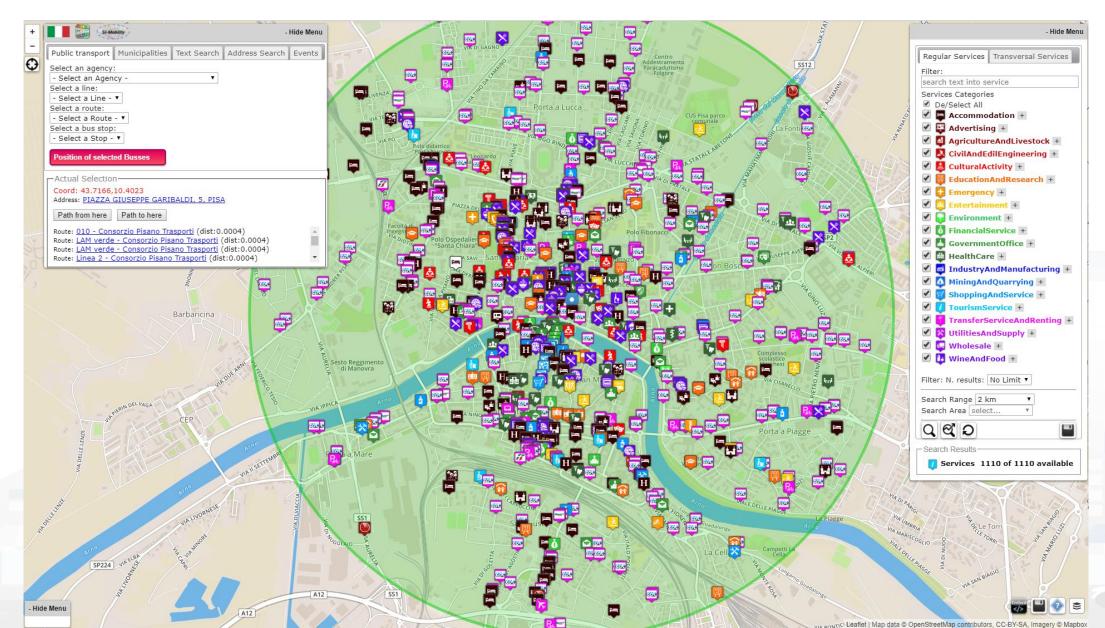


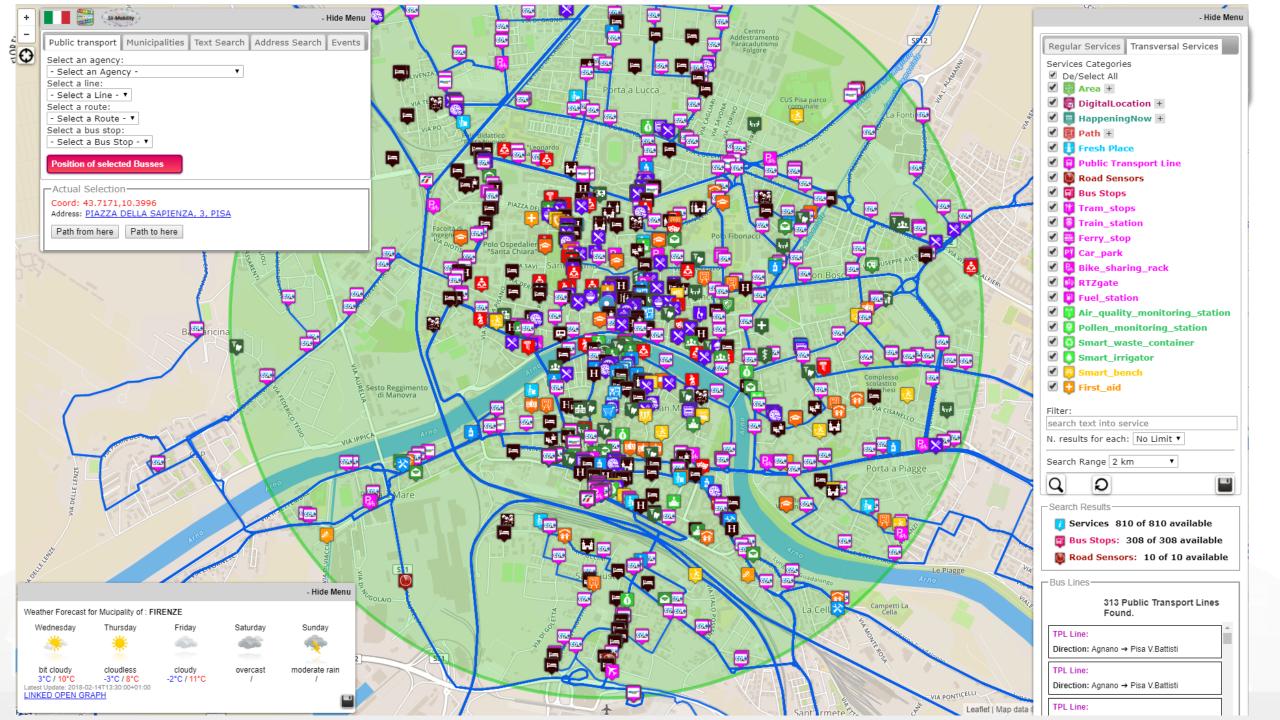


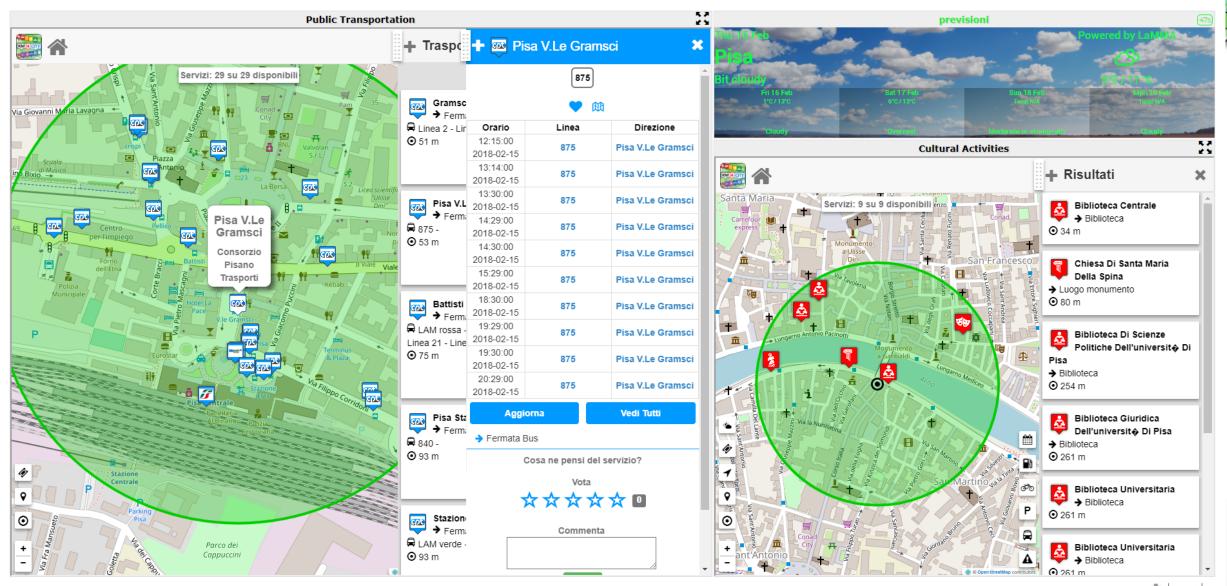
DISTRIBUTED SYSTEMS AND INTERNET TECHNOLOGIES LAB http://www.disit.org

http://pisa.km4city.org















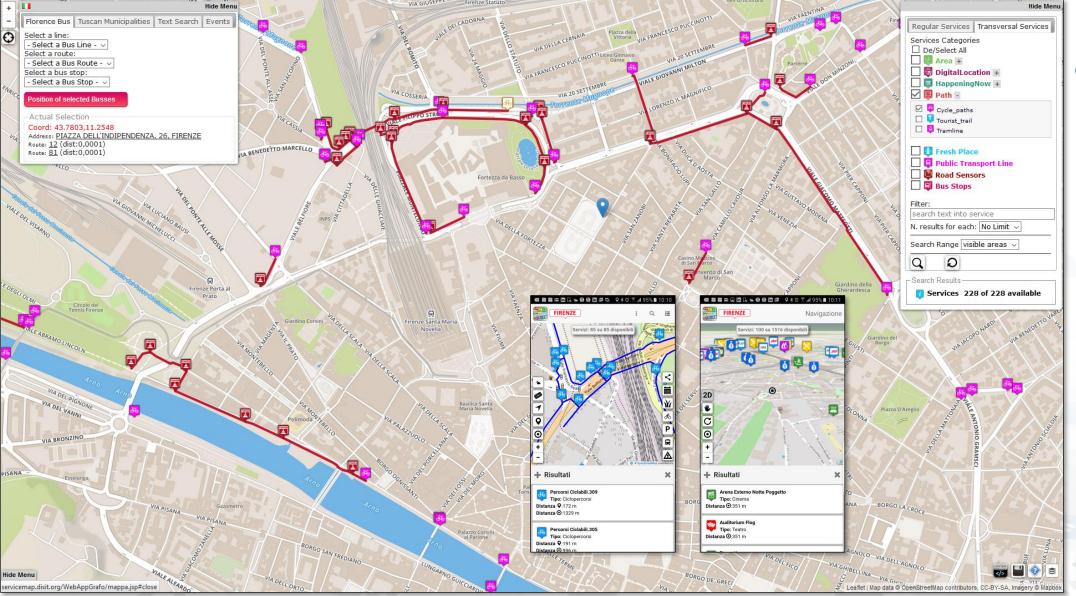




Cycling Paths







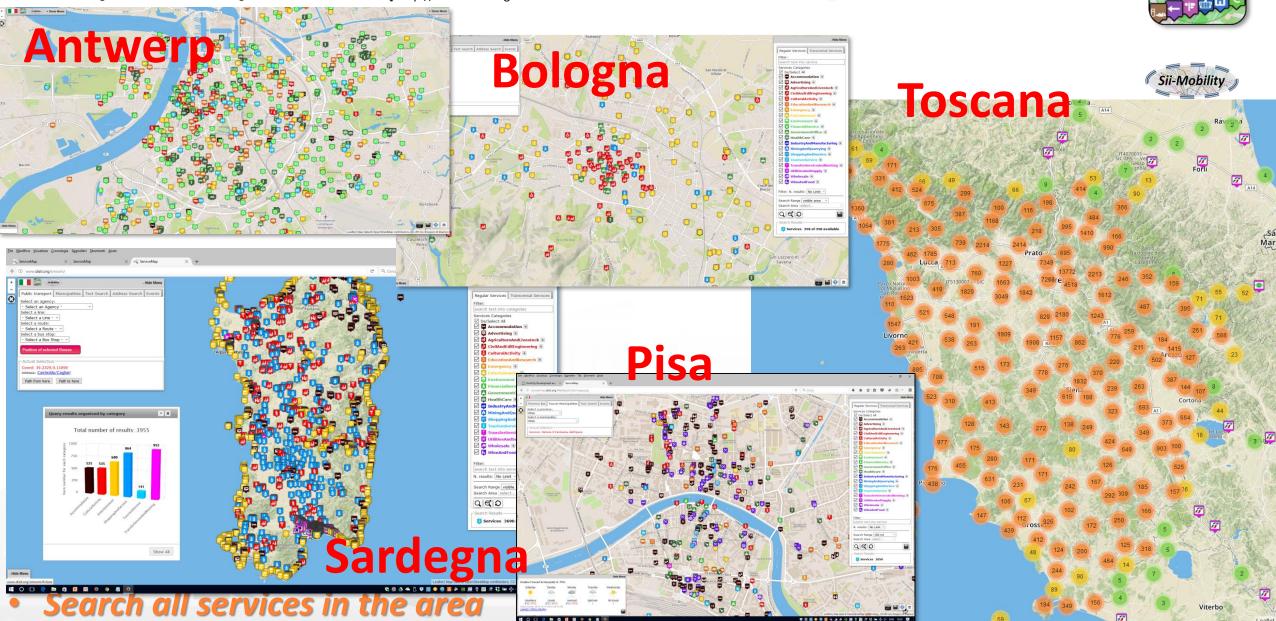


DINFO DIPARTIMENTO DI INGEGNERIA DELL'INFORMAZIONE

DISTRIBUTED SYSTEMS AND INTERNET TECHNOLOGIES LAB http://www.disit.org

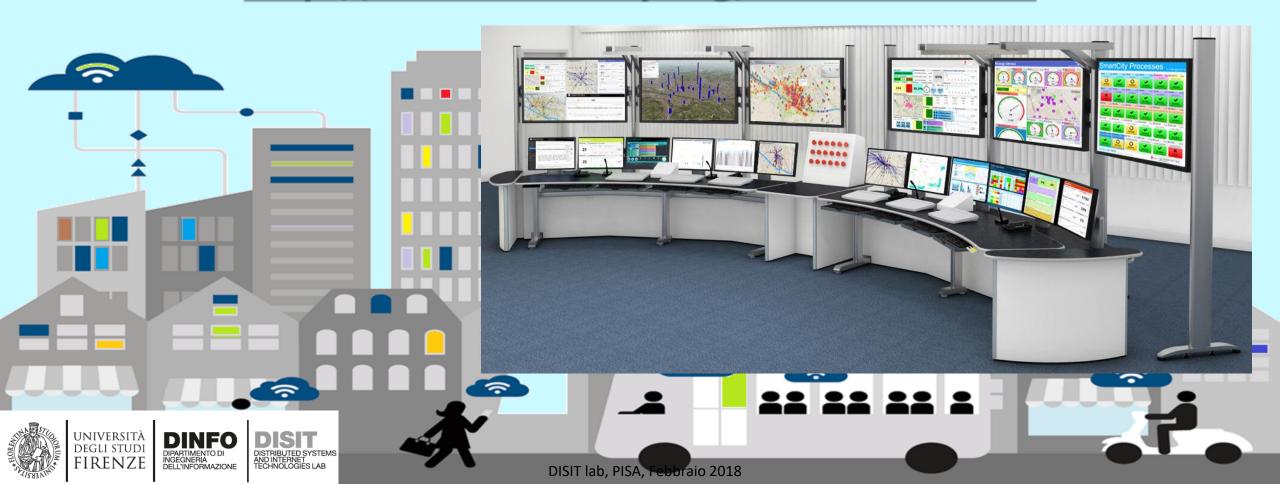
Km4City in ...





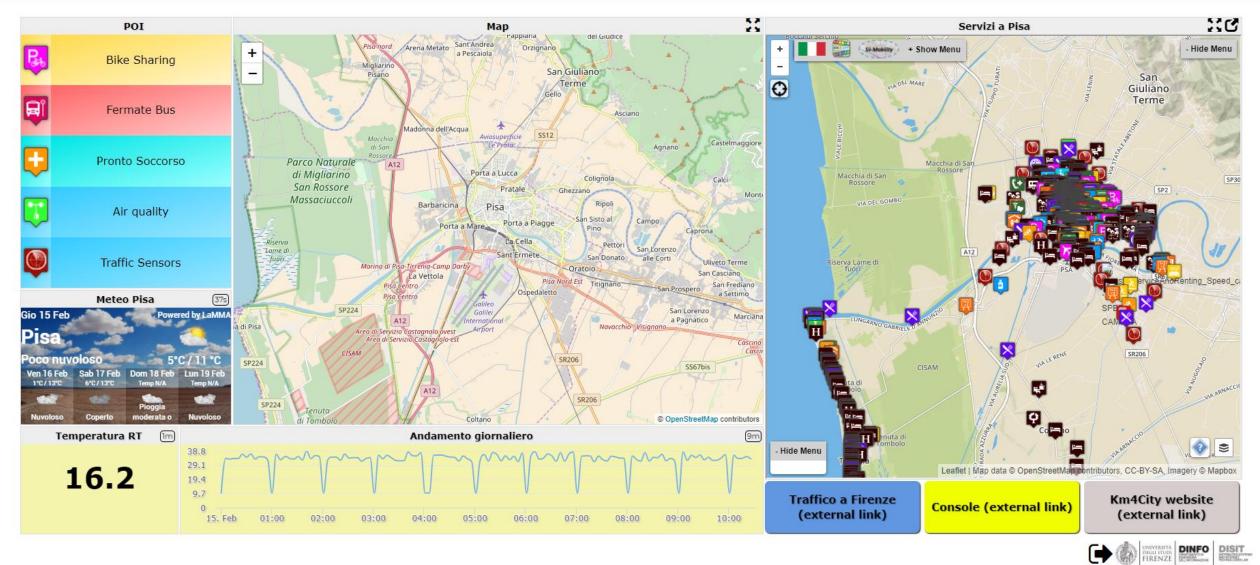
Dashboard for all

http://www.km4city.org/?controlRoom



Pisa Real Time Data

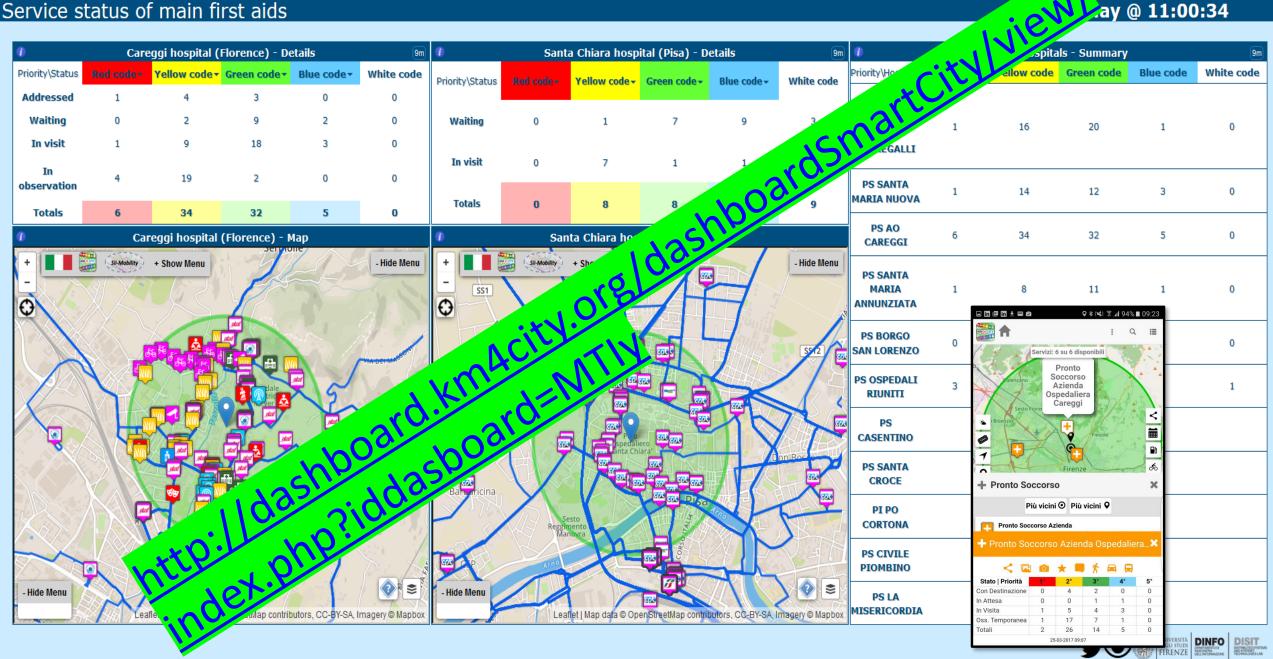




http://www.disit.org/dashboardSmartCity/view/index.php?iddasboard=MjMx

First aids overview - Tuscany

Service status of main first aids





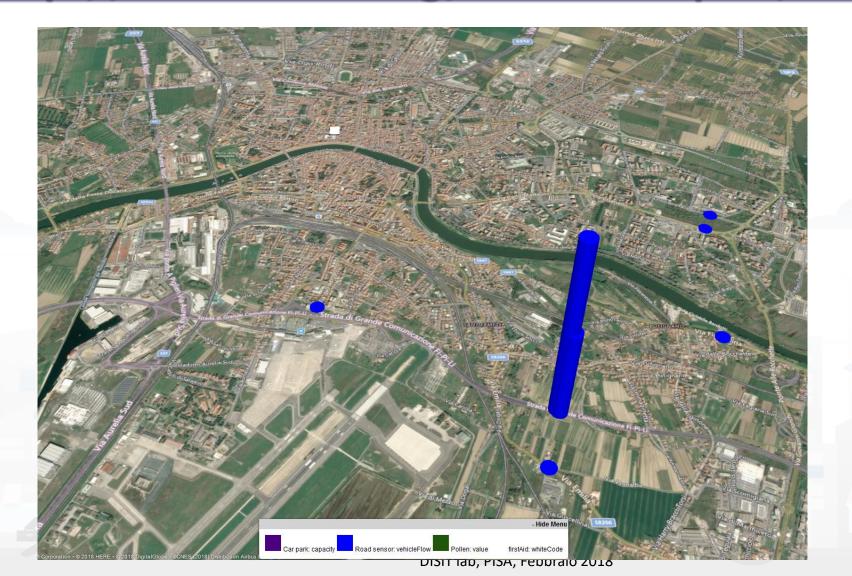








http://www.disit.org/servicemap3d/?c=pisa

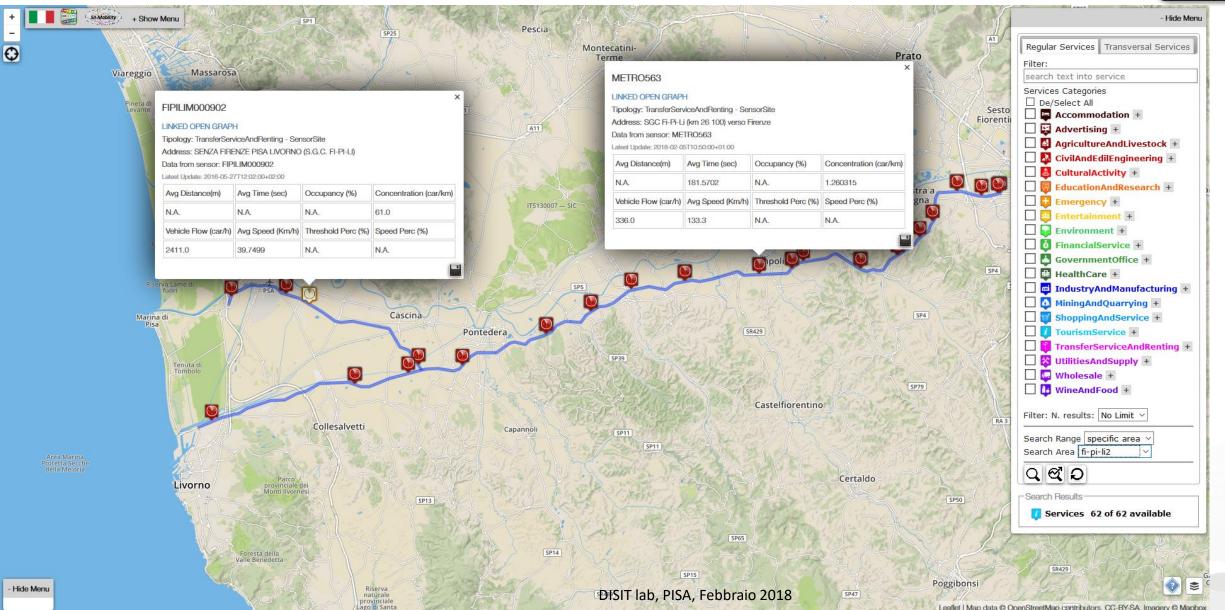






Traffico Real time

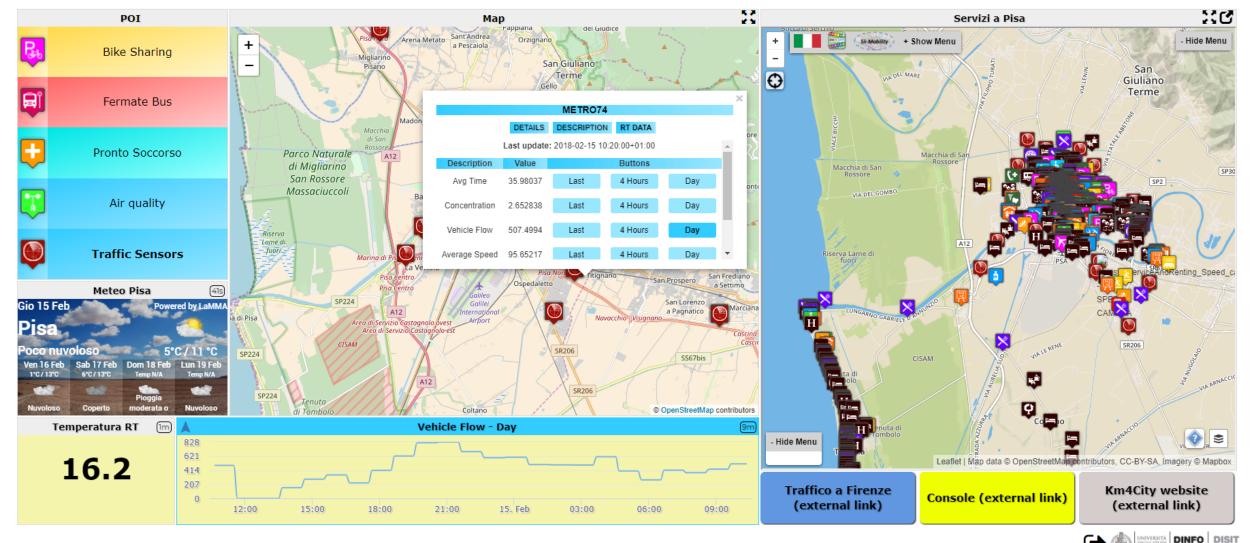




Pisa Real Time Data





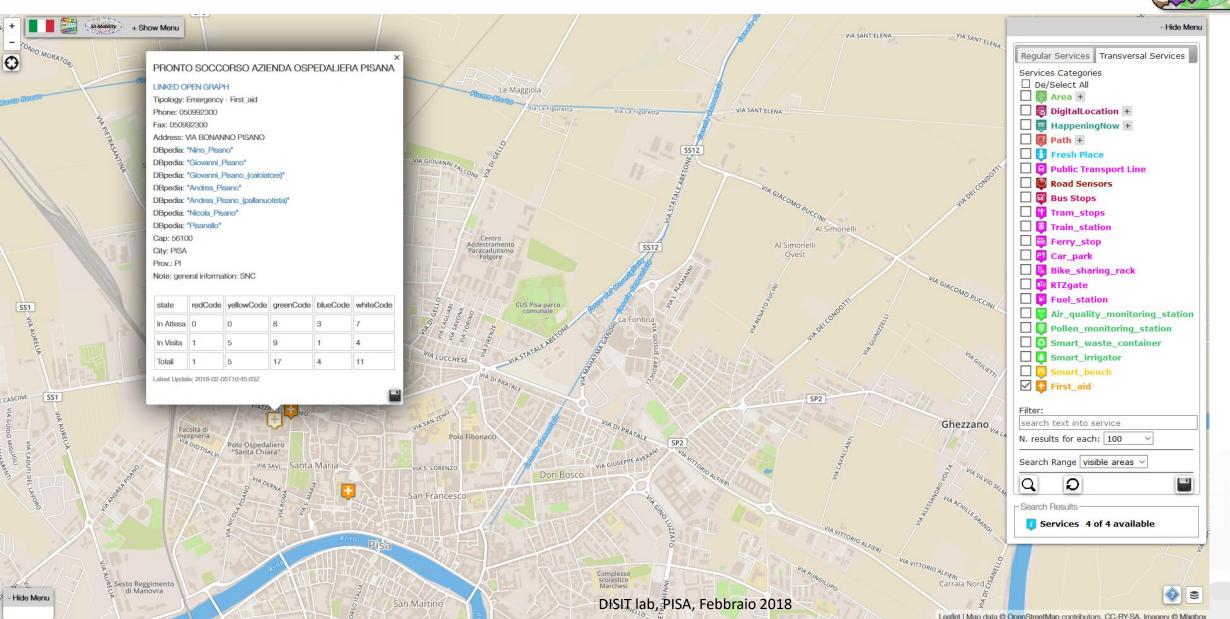






Pronto Soccorso









Qualità dell'aria



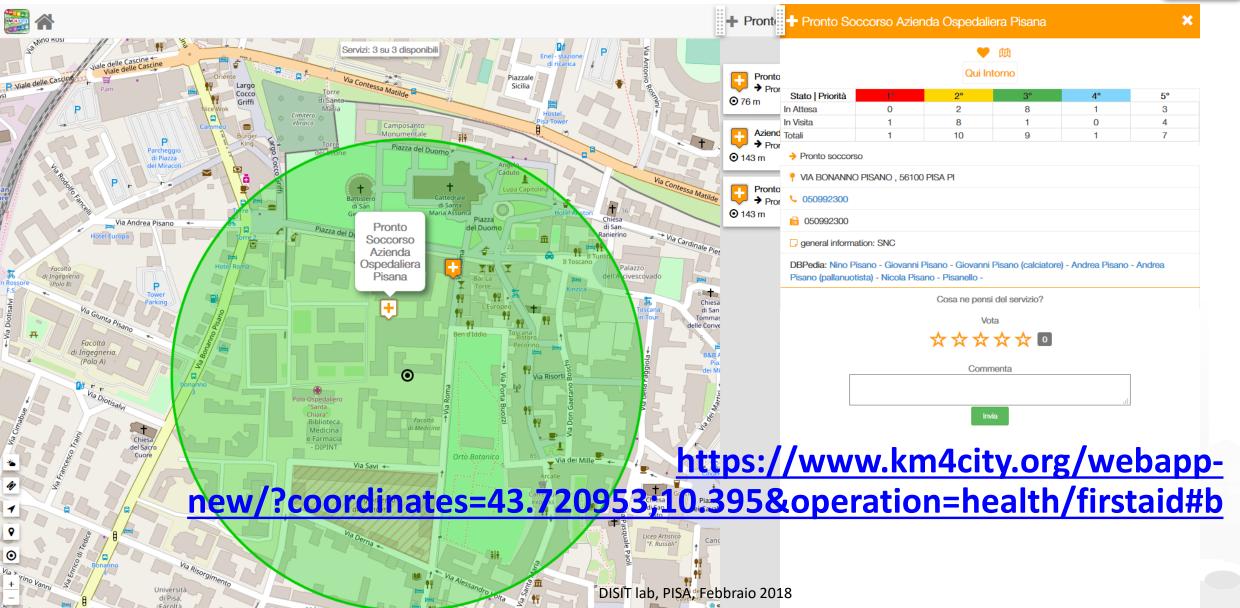






Pronto Soccorso su webApp



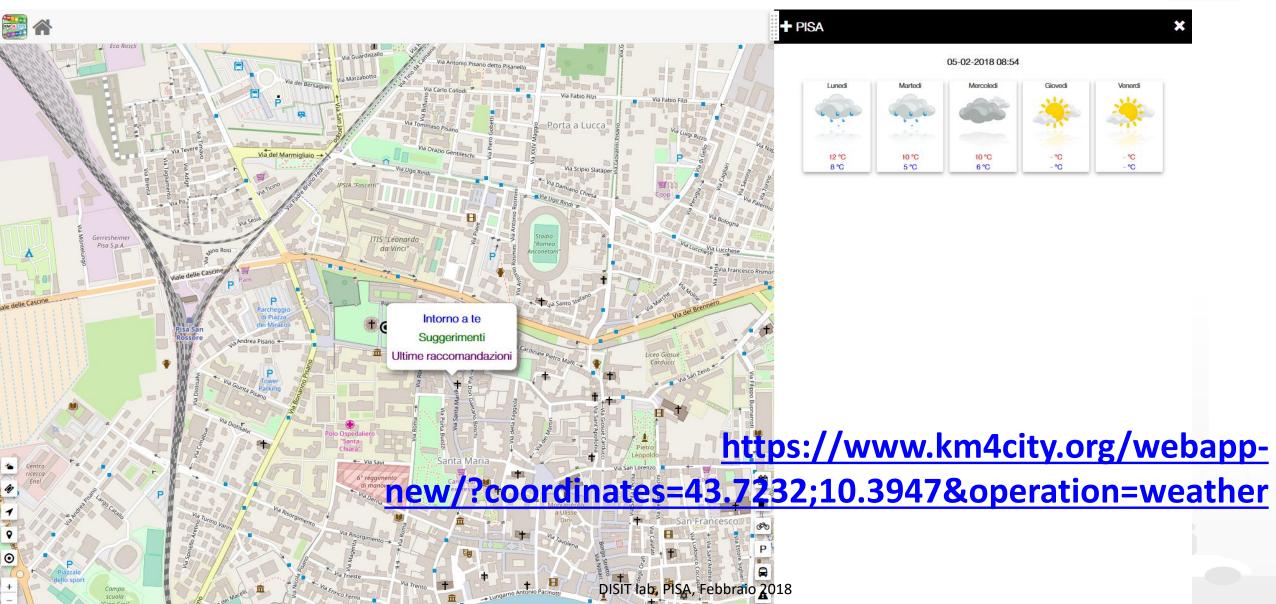






Meteo su WebApp KM4CITY



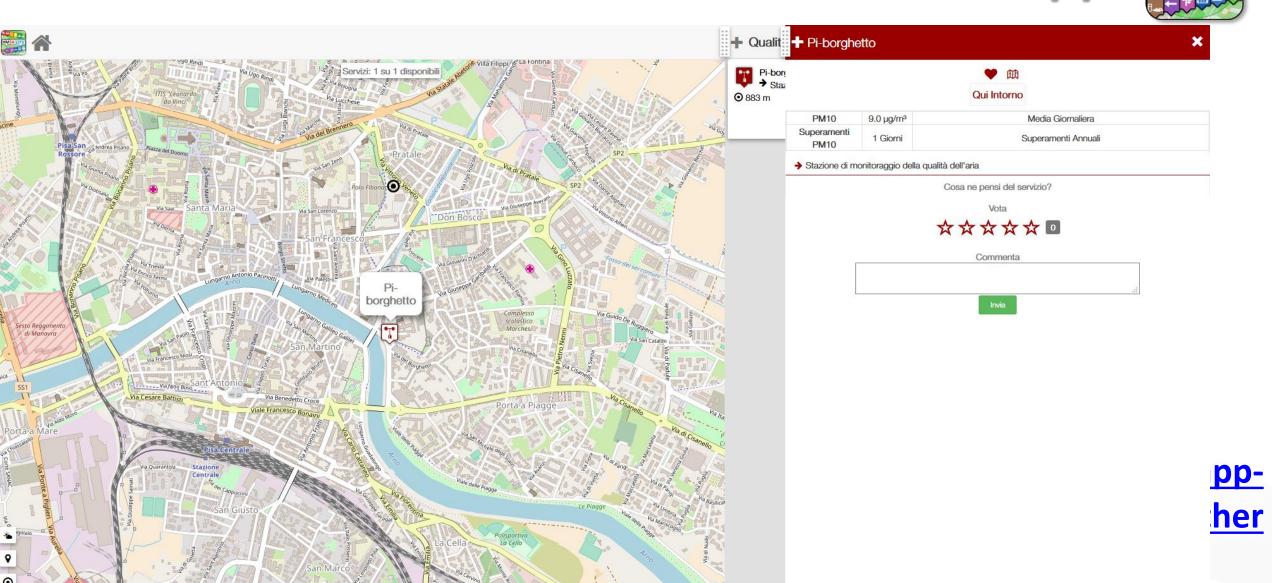






Dati su WebApp





Smart City Control Room Console

Entry point for REPLICATE dashboards



Tue 21 Nov 19:30:36





















Energy Pilot



I'mdex.D

Mobility and Transport

Web and Social

4 in one UHD (2)



Data Aggres 11 or







Resilience Management



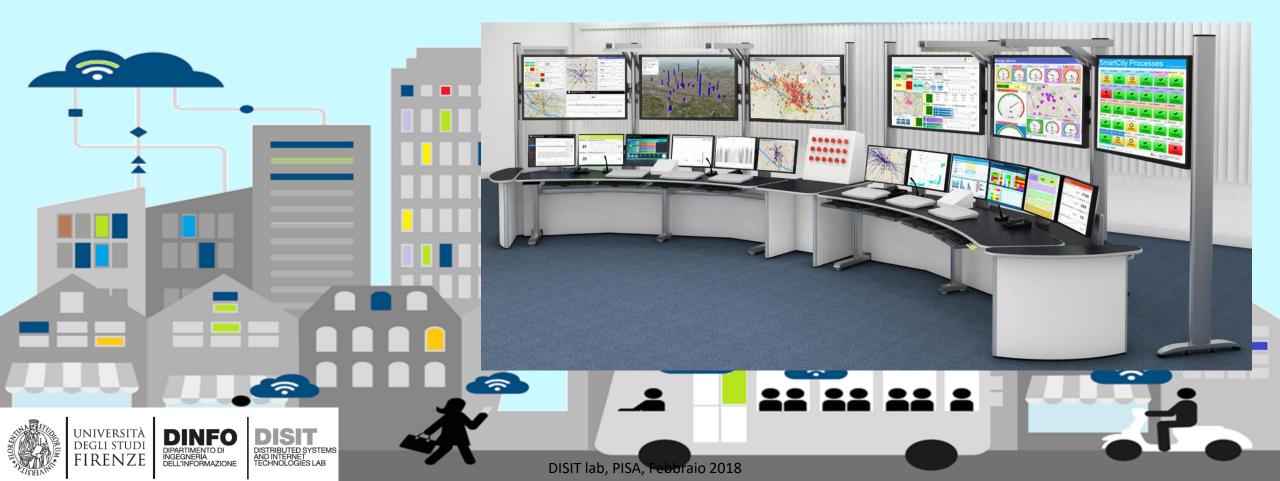
RESOLUTE







Big Data Analytics







Le sperimentazioni Big Data ...

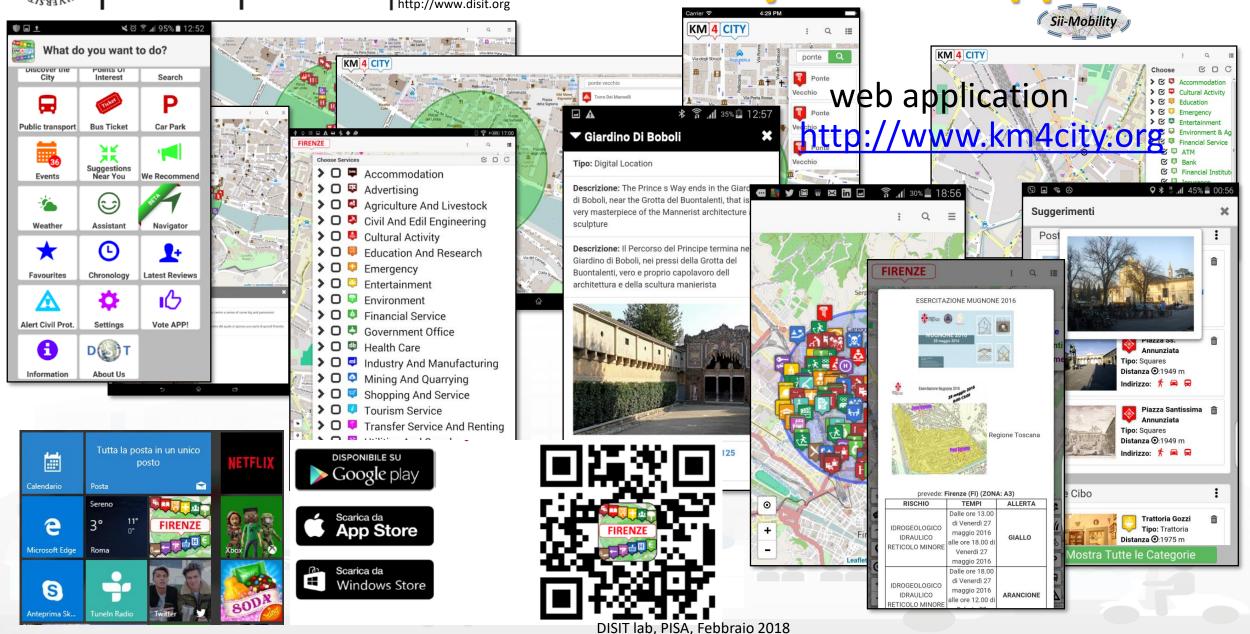
- Info Mobilità è stato l'inizio ora
- Monitoraggio flussi traffico, sensori traffico
 - Ricostruzione del traffico → predizioni → detection anomalie
- Monitoraggio parcheggi → predizioni → anomalie
- Monitoraggio comportamento utenti in mobilità via: Wi-Fi, APP, IOT app, cellular data
 - Ricostruzione traiettorie degli utenti, punti maggiore interesse, tempi di tenuta
 - Ricostruzione matrici origine destinazione degli utenti, dei mezzi, ...
- Richieste esplicite e implicite degli utenti
 - Ricerche, routing, etc...
 - Erogazione di suggerimenti, incentivi al cambiamento, etc.
- Monitoraggio e Sentiment analisi da Social Media
- User profilig:
 - IOT, APP, web, social media, user behavior,
 - GDPR



DINFO
DIPARTIMENTO DI
INGEGNERIA
DELL'INFORMAZIONE

DISTRIBUTED SYSTEMS AND INTERNET TECHNOLOGIES LAB http://www.disit.org

Km4CityMobile App



Km4City APP





Mobility

- Paths and stops, time
- Parching + prediction
- Ticketing
- Flow + prediction
- Navigation
- Connection with devices
- XXX Sharing

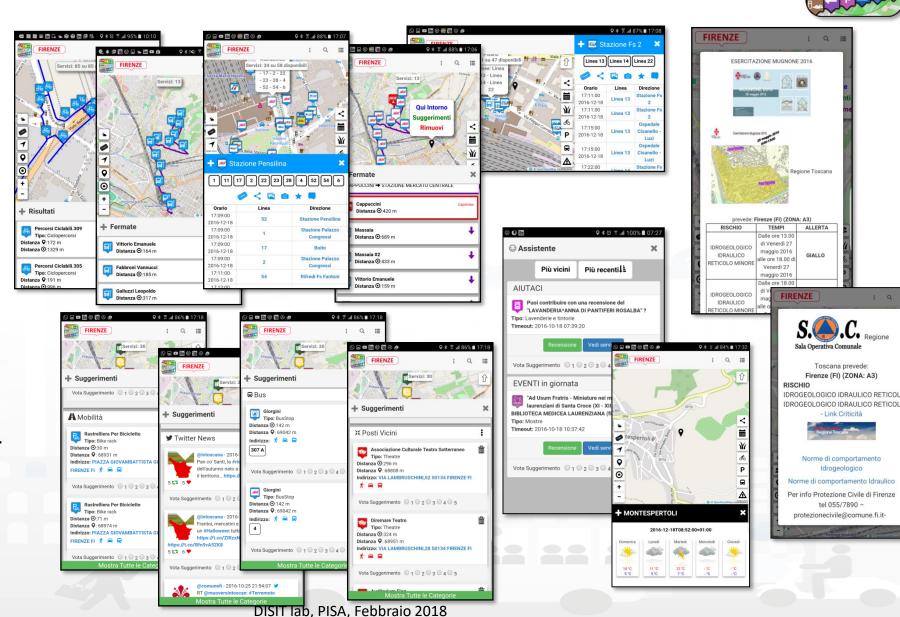
Personal Assistant

- Info, Engagement
- Help, Civil protection

Suggestions:

- Personalized and adaptive:
 banned e typed per city user.
- POI, Twitter, Events,
- Weather forecast,
- Civil Protection











Free Parking PREDICTIONS



Careggi car park			
Model	BRNN model results		
features	R-squared	RMSE	MASE
Baseline	0.974	24	1.87
Baseline + Weather	0.975	24	1.75
Baseline + Traffic sensors	0.975	24	2.04
Baseline + Weather + Traffic sensors	0.975	24	1.87

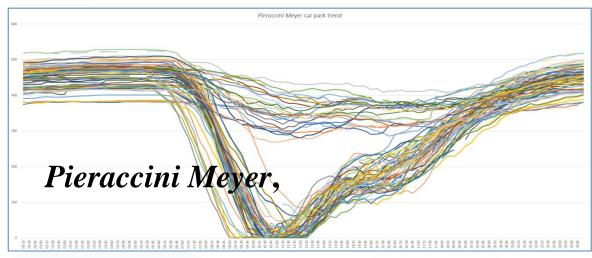
- Active on Apps
 - «Firenze dove cosa»
 - «Toscana dove cosa»

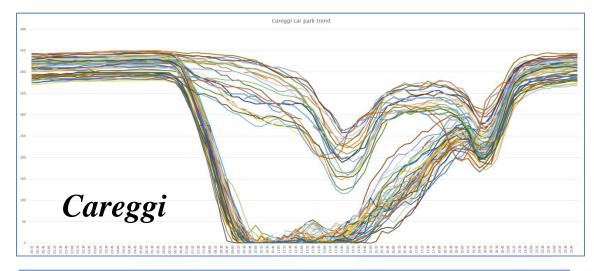


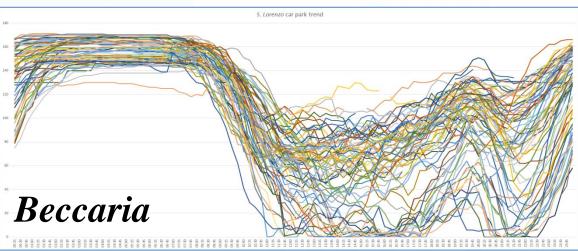


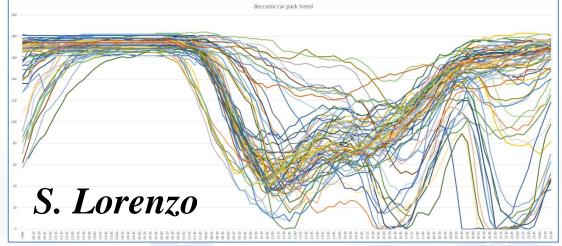


Free Parking space trends













12 parking areas in Florence

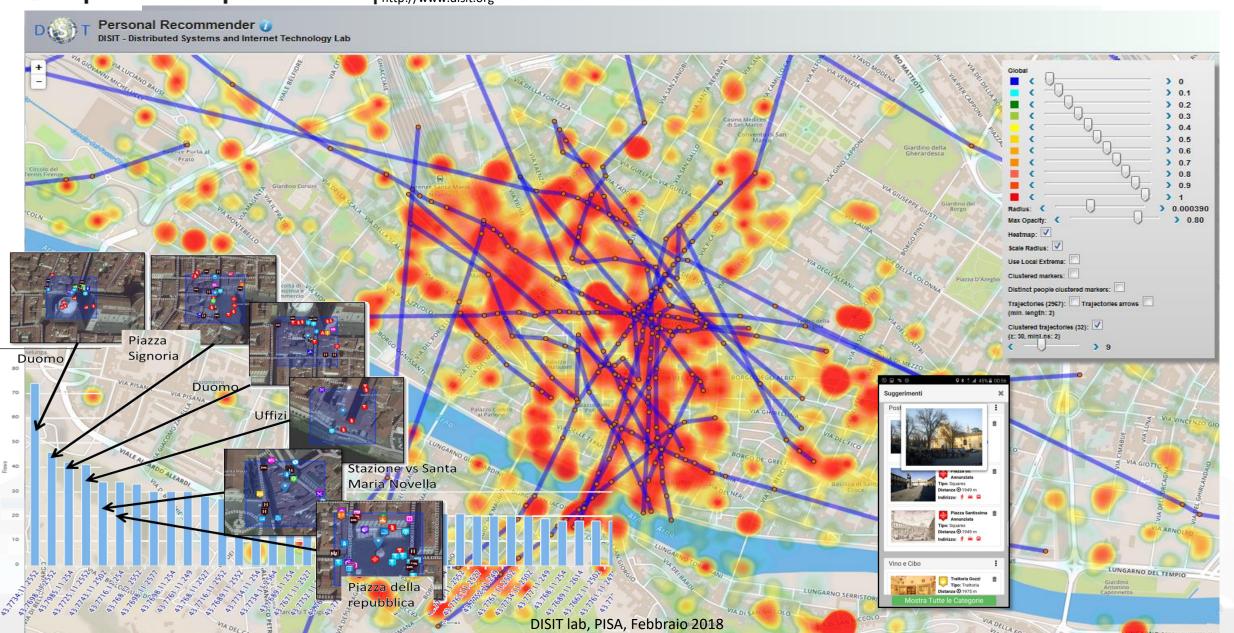




DISTRIBUTED SYSTEMS AND INTERNET TECHNOLOGIES LAB http://www.disit.org

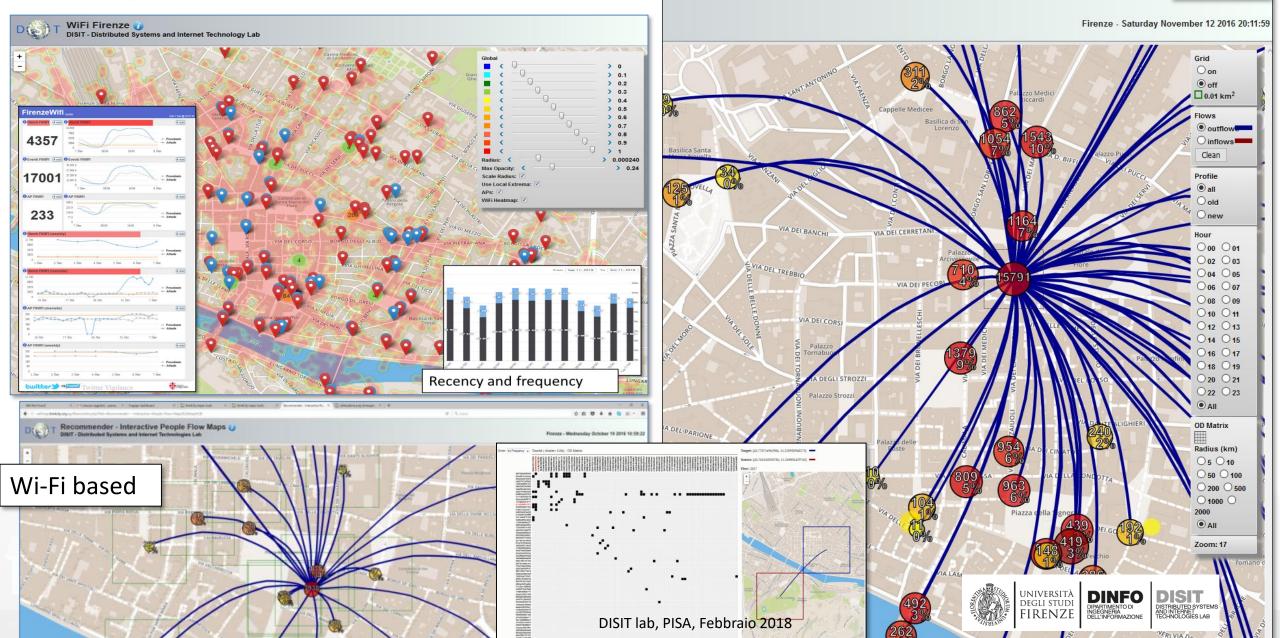
User Behavior Analyzer





Origin Destination Matrix Estimation





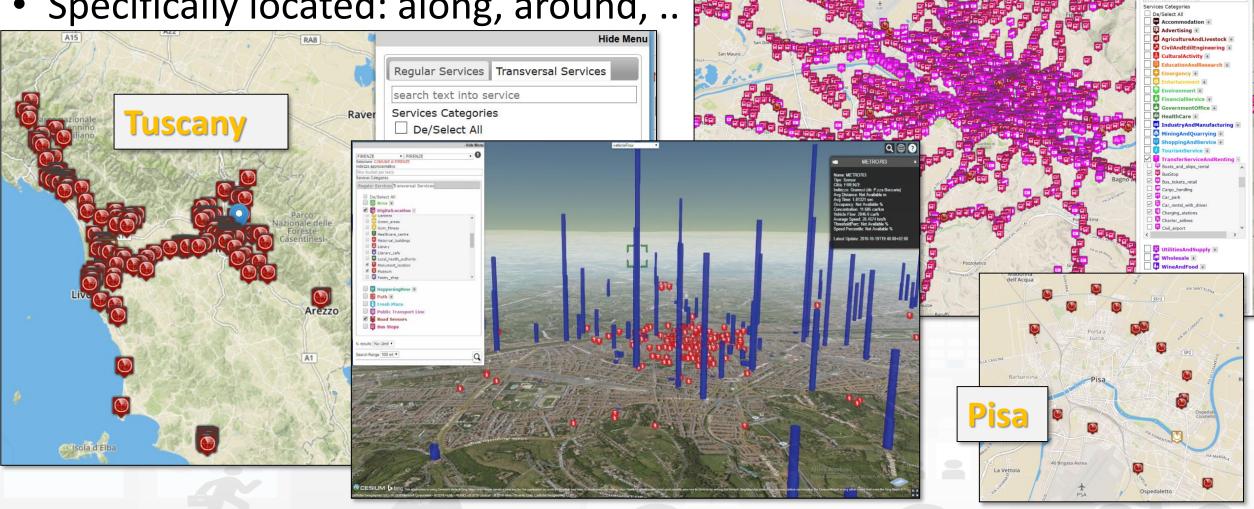


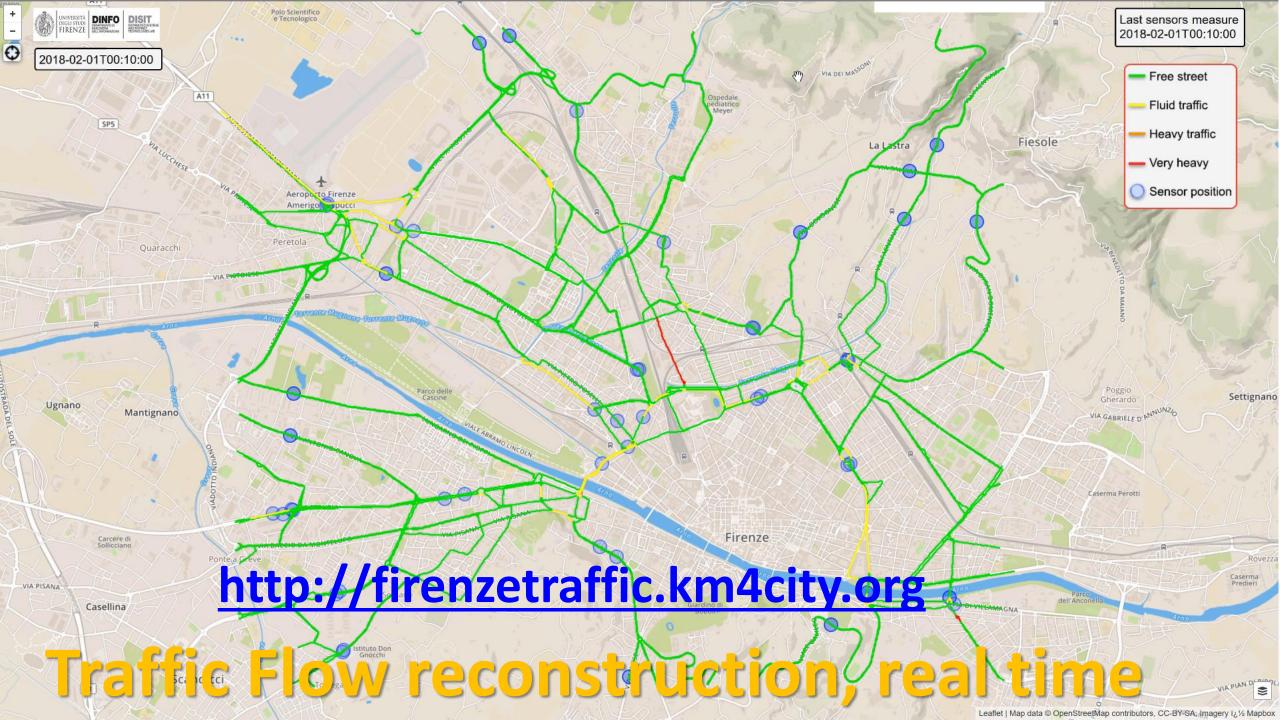
UNIVERSITÀ DEGLI STUDI FIRENZE PIRENZE DISTRIBUTED SYSTEMS AND INTERNET TECHNOLOGIES LAB



• Spire and Virtual Spires (cameras), Bluetooth, ...

Specifically located: along, around, .. §

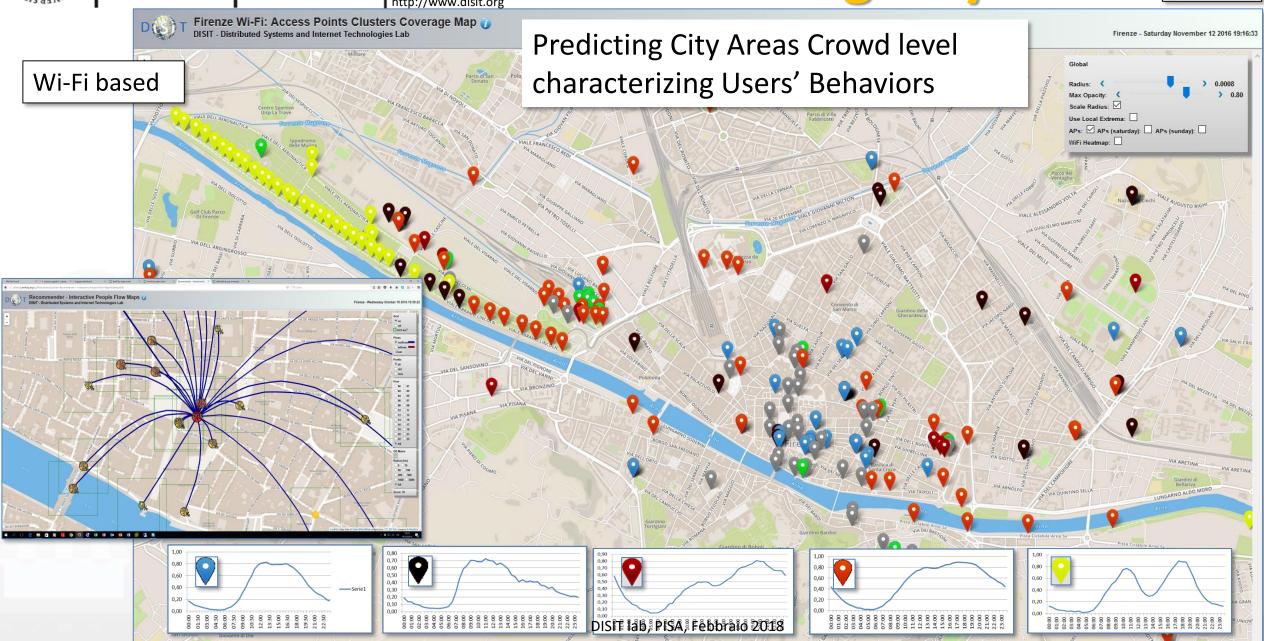






DISIT CHARGE PROPERTY AND INTERNET BY STAND INTE http://www.disit.org

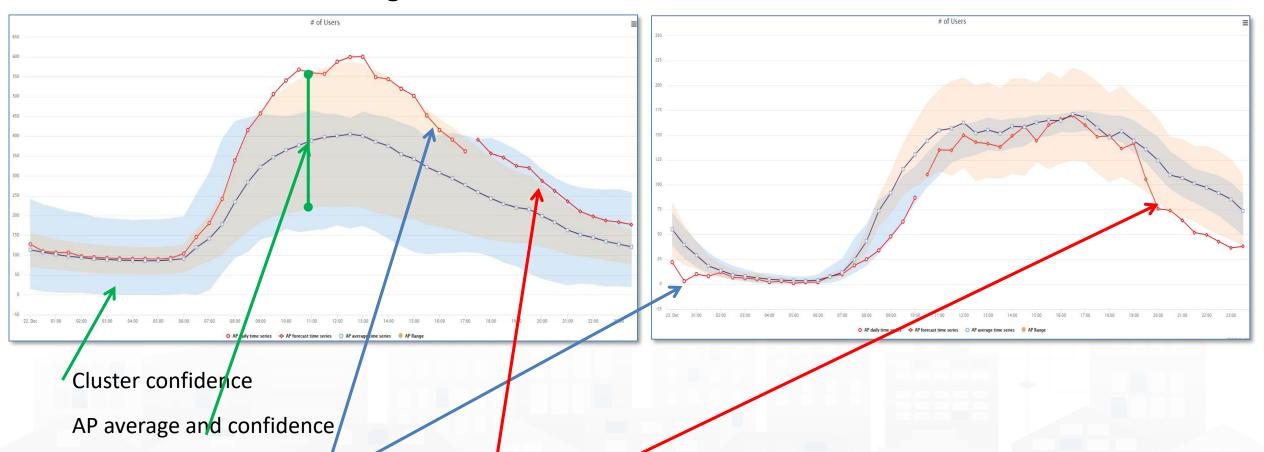




Prediction and identification of anomalies



Guessing number of users of Wi-Fi Access Points



AP prediction for the next time slot in the day on the basis of past weeks

Actual AP trend for today

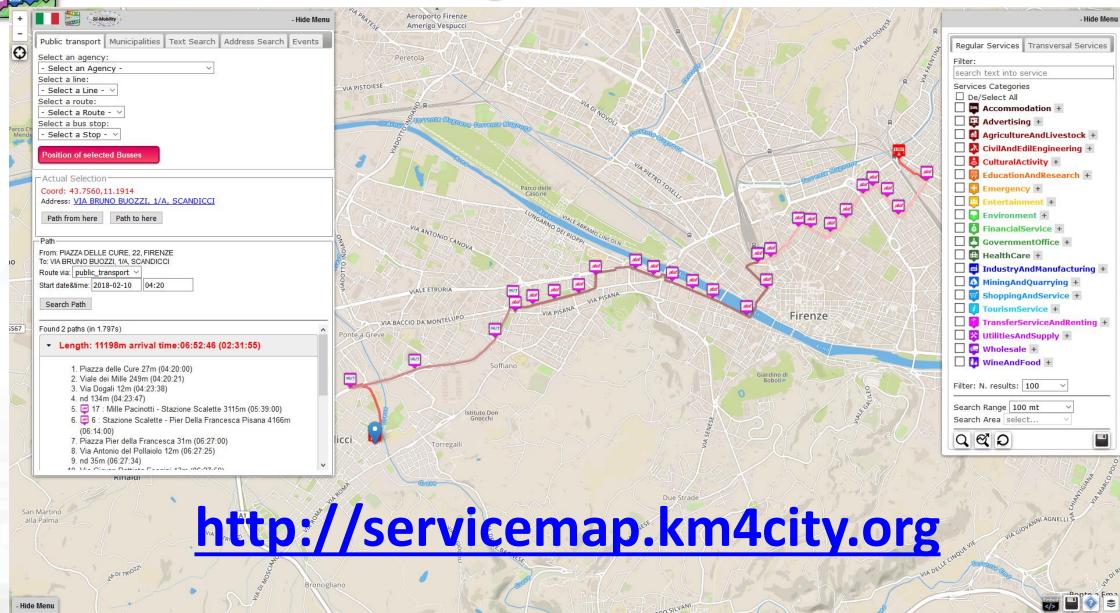








Routing Multimodale



Leaflet | Map data @ OpenStreetMap contributors, CC-BY-SA, Imagery @ Mapb



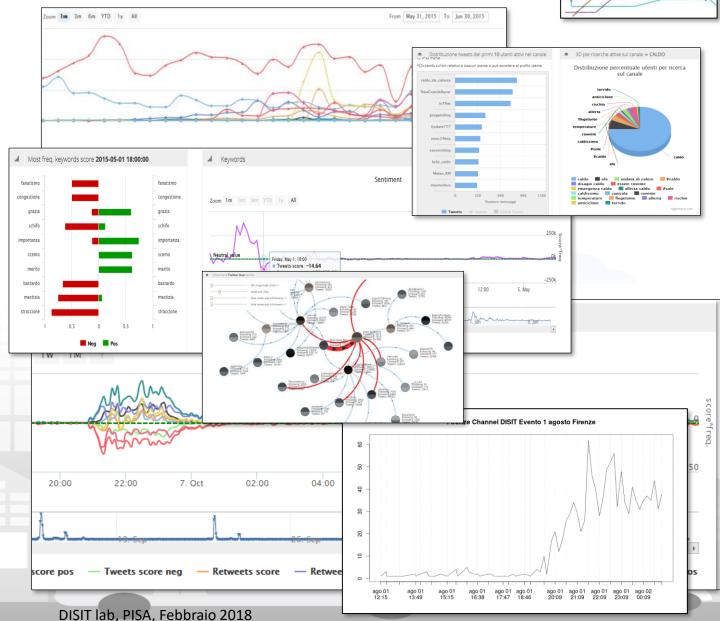




Twitter Vigilance

resolute

- http://www.disit.org/tv
- http://www.disit.org/rttv
- Citizens as sensors to
 - Assess sentiment on services, events, ...
 - Response of consumers wrt...
 - Early detection of critical conditions
 - Information channel
 - Opinion leaders
 - Communities
 - Formation
 - Predicting volume of visitors for tuning the services



Twitter Vigilance









http://www.disit.org/tv/index.php?p=chart_singlechannel&dashboard=&canale=Pisa

Channel active from 2018-02-02 to today

Q Data processed from 2017-10-21 to 2018-01-28

NLP SA





Channel active from 2018-02-02 to today



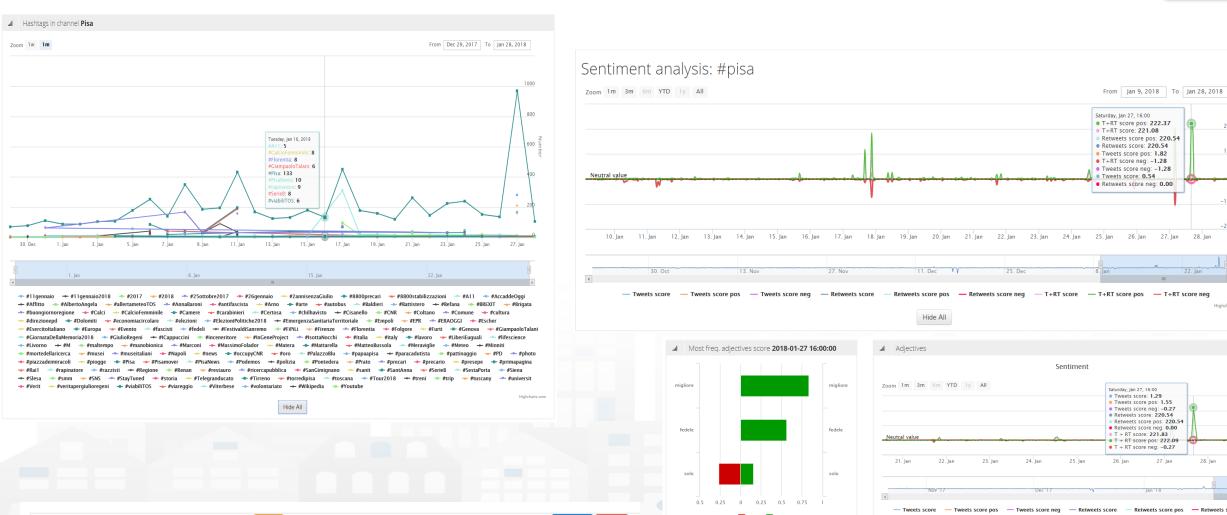
Data processed from 2017-10-21 to 2018-01-28

DISTRIBUTED SYSTEMS AND INTERNET SECHNOLOGIES LA COMPANDING TECHNOLOGIES LA



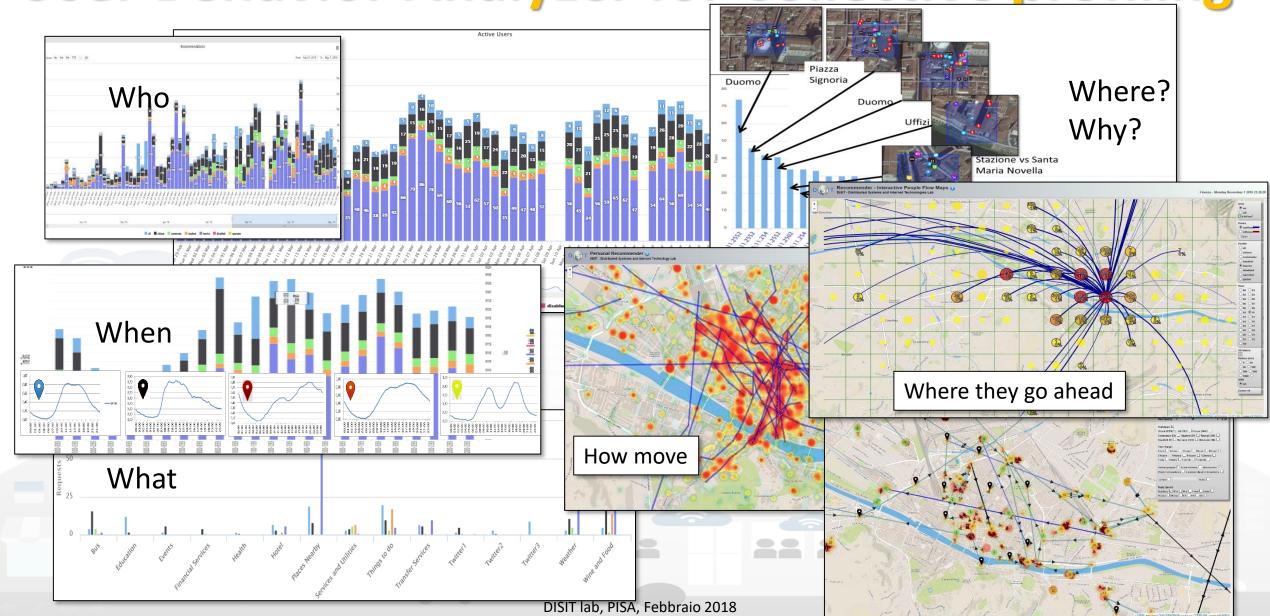
-100

Hide All



Sii-Mobility

User Behavior Analyzer for Collective profiling





UNIV User influencing, engaging, monitoring &

#sent

187 (0.23%)

68 (0.08%)



Follow Up

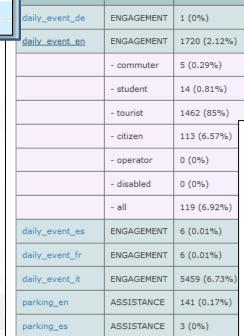
City & City Operators
Strategy Editor



Any Mobile

and Web

App



ENGAGEMENT

Type

Rule name

parking it

shoot_a_photo_de

0 (0%) 0% Suggest (in german) an event currently on in 70 (7.1%) 4.07% Suggest (in english) an event currently on in 0 (0%) 0 (0%)

0 (0%) 25 (35.71%) 25 (1.71%)

Description

#viewed on

#sent

17. Oct 18. Oct 19. Oct 20. Oct 21. Oct 22. Oct 23. Oct

Km4City ..

Inform

#viewed

You have parked out of your residential parking zone The Road cleaning is this night The waste in S.Andreas Road is full

Engage

Provide a comment, a score, etc..

Stimulate / recommend

Events in the city, services your may be interested, etc..

Provide Bonus

Since you have parked here you we can get 1 Bonus We suggest you to leave the car out of the city, this bonus can be used to by a bus ticket

29 min

Development

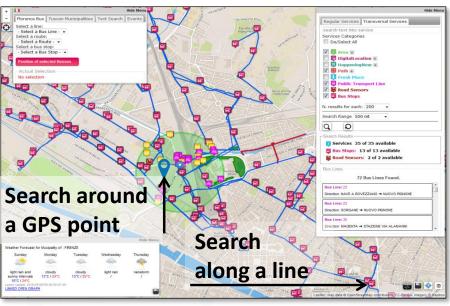
http://www.disit.org/7044



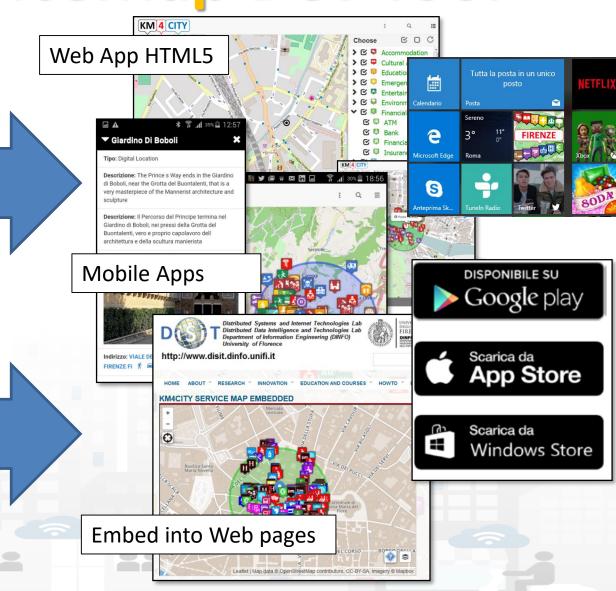


DISTRIBUTED SYSTEM SERVICE VICE VIAD DEV TOO http://www.disit.org













Generating API Call: ServiceMap

- Navigating on maps
- Navigating on the semantic model worldwide
- Loading Data via DataGate tool
- Creating Widgets: dashboard builders, ServiceMap3D, MicroApplications









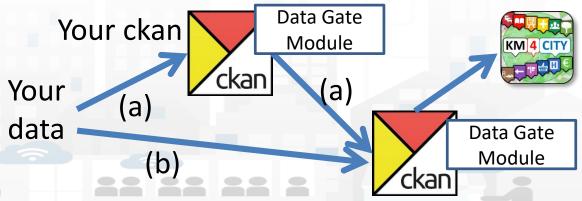
DISTRIBUTED SYSTEMS AND INTERNET TECHNOLOGIES LA THE CHNOLOGIES LA



DISIT DataGate

- To load new data into Km4City model in short time ..
 - Upload your CSV, XLS, XLSX directly on our CKAN DataGate.
- DataGate allows you
 - fastening the data ingestion, from your CKAN to our model
 - formatting and improving your data, assisting you in the process















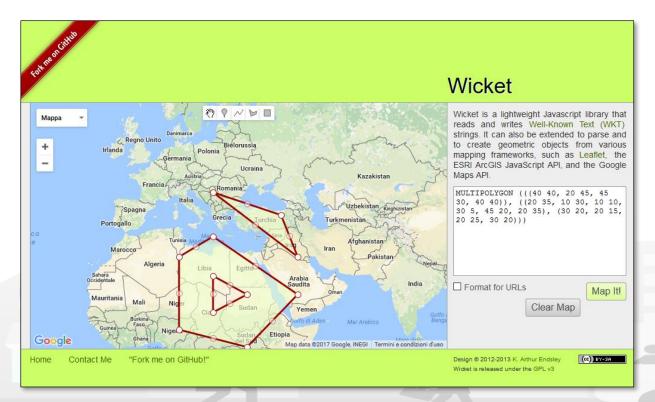




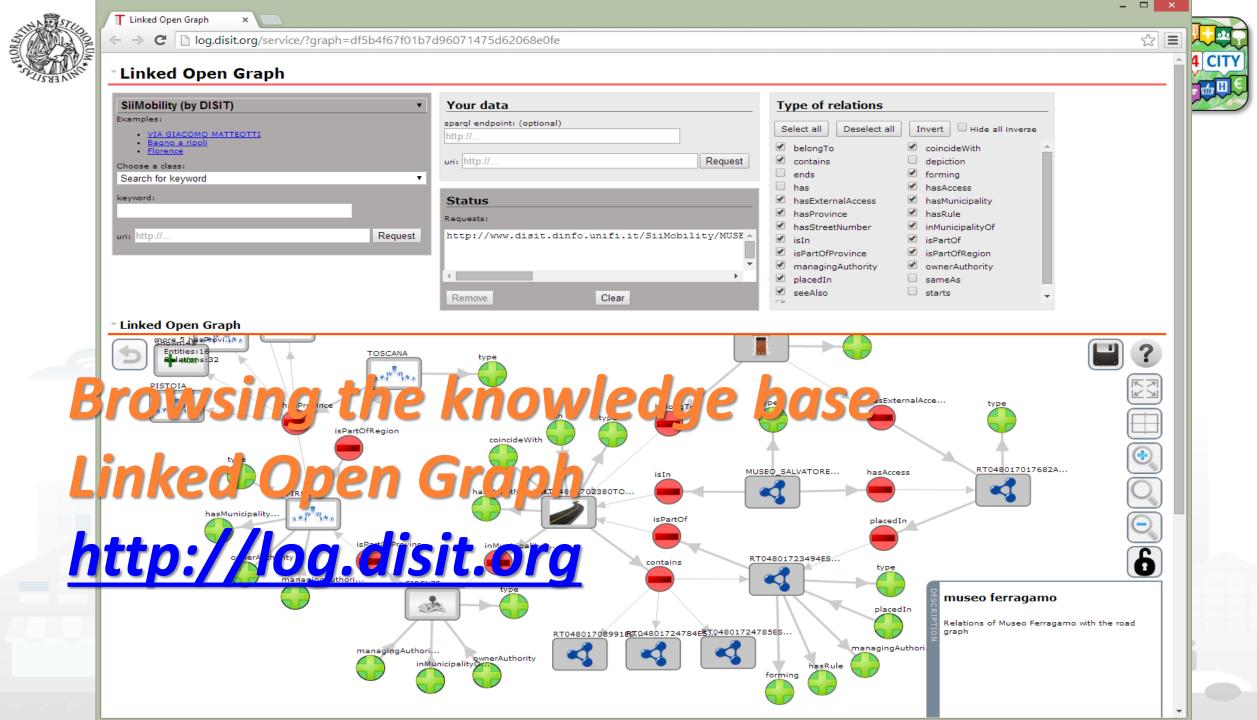
Loading Shapes and Paths for search

https://arthur-e.github.io/Wicket/sandboxgmaps3.html

http://www.km4city.org/wkt/



Upload a SHP file or paste a WKT You can add SHP files to the system to convert them in WKT or paste a valid WKT.				
SHP File	Paste a WKT			
Sfoglia Nessun file selezionato. Upload	WKT			
	Enter			





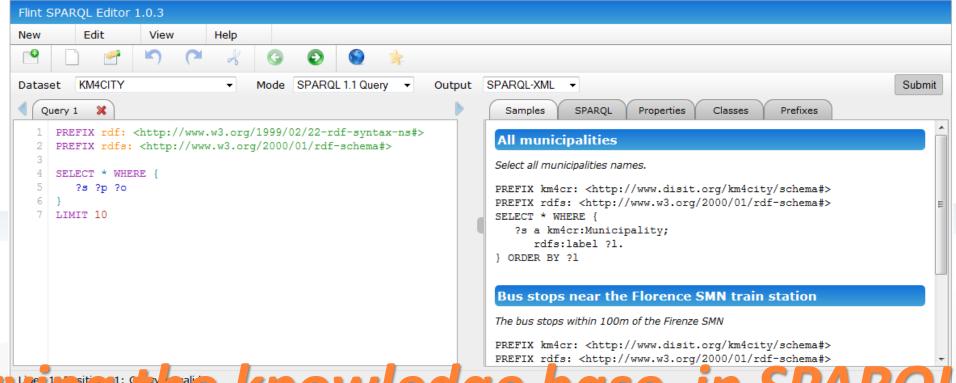
DINFO DIPARTIMENTO DI INGEGNERIA DELL'INFORMAZIONE







http://log.disit.org/spqlquery/



Query the insity of the knowledge base in SPAR and the special of the knowledge base in the special of the special of the knowledge base in the special of the knowledge base in the special of the s

#	s	p	0	
1	http://www.w3.org/1999/02/22-rdf-syntax-ns#type	http://www.w3.org/1999/02/22-rdf-syntax-ns#type	http://www.w3.org/1999/02/22-rdf-syntax-ns#Property	
2	http://www.w3.org/2000/01/rdf-schema#subPropertyOf	http://www.w3.org/1999/02/22-rdf-syntax-ns#type	http://www.w3.org/1999/02/22-rdf-syntax-ns#Property	=
3	http://www.w3.org/2000/01/rdf-schema#subClassOf	http://www.w3.org/1999/02/22-rdf-syntax-ns#type	http://www.w3.org/1999/02/22-rdf-syntax-ns#Property	
4	http://www.w3.org/2000/01/rdf-schema#domain	http://www.w3.org/1999/02/22-rdf-syntax-ns#type	http://www.w3.org/1999/02/22-rdf-syntax-ns#Property	
5	http://www.w3.org/2000/01/rdf-schema#range	http://www.w3.org/1999/02/22-rdf-syntax-ns#type	http://www.w3.org/1999/02/22-rdf-syntax-ns#Property	
6	http://www.w3.org/2002/07/owl#equivalentProperty	http://www.w3.org/1999/02/22-rdf-syntax-ns#type	http://www.w3.org/1999/02/22-rdf-syntax-ns#Property	
				4











Scenarious vs SmartCity API

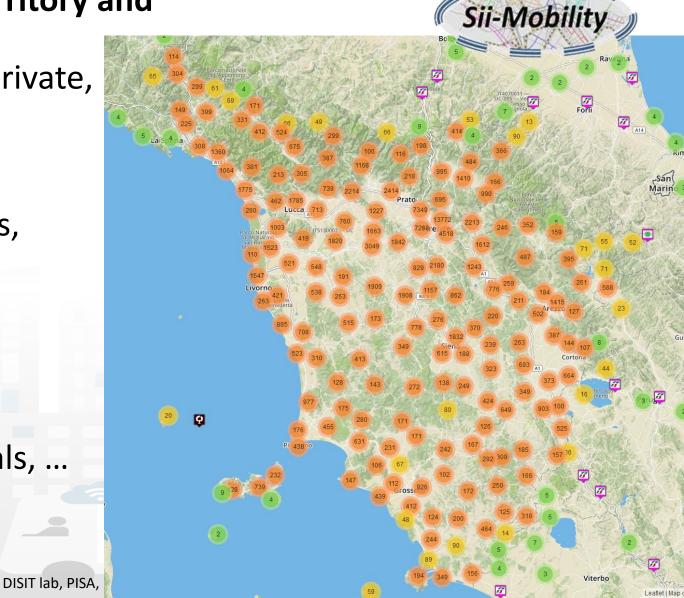
- Search data: by text, near, along, etc...
 - Resolving text to GPS and formal city nodes model
- Empowering the city users
- Access to event information
- Supporting City Users in using Public Mobility
- Supporting City Users in using Private Mobility
- New Experience to access at Cultural and Touristic info
- New way to access at health services
- Access at Environmental information
- Profiled Suggestions to City Users
- Personal Assistant
- Sharing knowledge among cities



DISTRIBUTED SYSTEMS PRODUCTION OF THE PRODUCTION

 Street and geoinformation of the territory and details for routing, navigation, ...

- Mobility and Transport: public and private, public transport, parking status, fuel stations prices, traffic sensors, etc.
- Culture and Tourism: POI, churches, museum, schools, university, theatres, events in Florence
- **Environmental**: pollution real time, weather forecast, etc.
- Social Media: twitter data
- Health: hospital, pharmacies, status
 of the first aid triage in major hospitals, ...
- Alarms: civil protection alerts, hot areas, ...



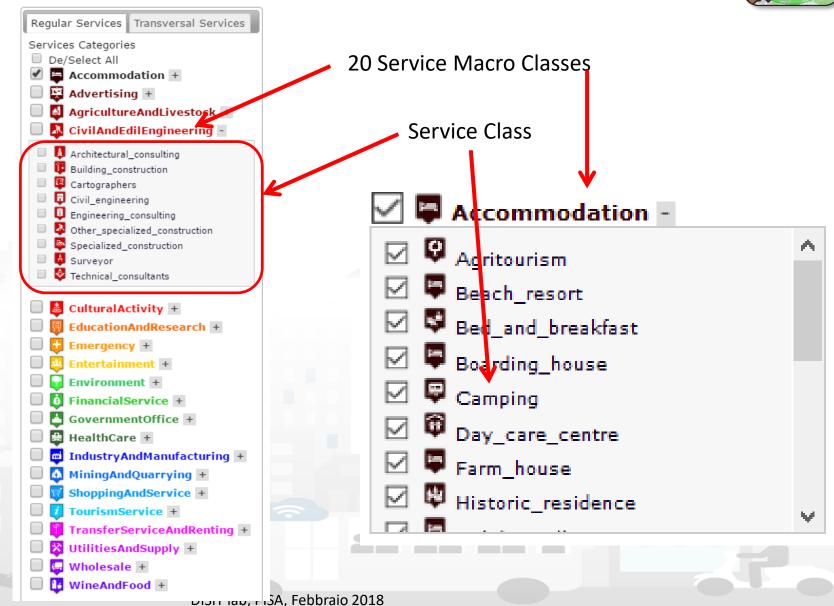








Concepts of Services: Macro and subcathegory





Access to Point of Interest information,

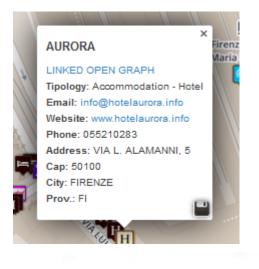
- **POI**: point of interest
- type: macro and subcategories
- Position: GPS, address, telephone, fax, email, URL, ..
- Description: textual, multilingual, with images, ...
- Link to dbPedia, Linked Open Data
- Links to other services
- Real time data if any: sensors data, timeline, events, prices, opening time, rules of access, status of services, status of queue, etc..
- See transversal services on ServiceMap
 - Regular and in test platform





SIRENZE DIPARTIMENTO DI DISTRIBUTED SYSTEMS AND INTERNET TECHNOLOGIES LAB TECHNOLOGIES LAB





ZCS 1 D

Cap: 50124

Prov.: FI

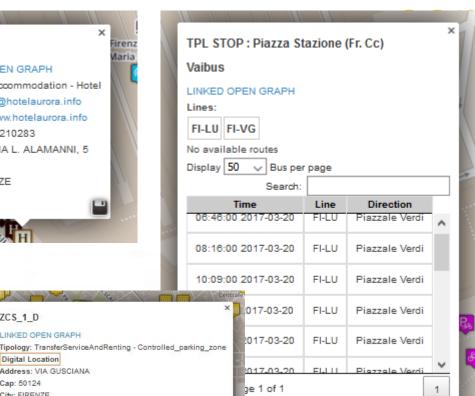
City: FIRENZE

LINKED OPEN GRAPH

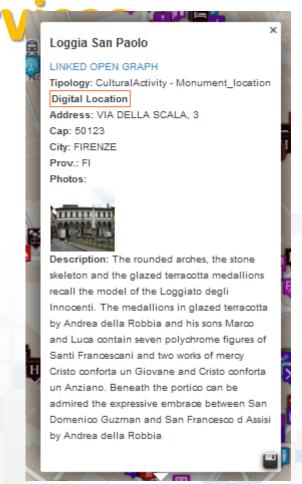
Address: VIA GUSCIANA

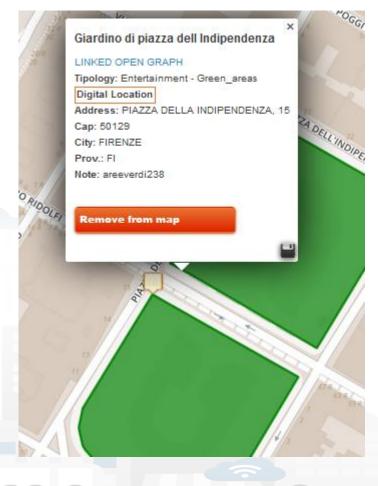
Remove from map

Digital Location



ata currently not available







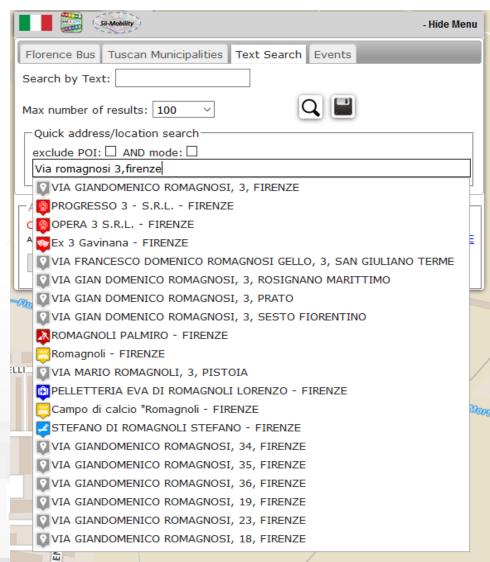






General Text Search Features

- Search by text for POIs via
 - Full text: description, title, macro and category name
 - Filtering by macro-cat and subcategory
 - Filtering on distance and geometric shape
- Search by text with assisted suggestion to get:
 - Streets and civic numbers, or POI, locations







DISIT DISTRIBUTED SYSTES EARCH by Shape and Distributed System Earch Base Earc

Around a point or POI



Each request or search in the Km4City model can be referred to a point and a ray, to an area, to a polyline

Inside a closed polyline

VIA DIL TERRITORIO

VIA DI

Along a polyline

Sii-Mobility











Main ServiceMap features

- Search: provides a set of different searches on MAP and LOG
- Save & Get API Call: saves the performed visual query to send via e-mail the Rest call to the developer
- Save & Get QueryID API Call: saves the performed visual queries and send via e-mail a Rest call with a simplified syntax referring to a QueryID and not reporting the complexity of the query.
- Save & Get Embed Code: saves the visual query of the user in visually recall smart city elements on the map, and gives the HTML Iframe code for embedding the view on a third party web page;









Empowering City Users

- Allow city users to
 - provide comments, images and scores associated with a certain Service (or place, via GPS)
 - Get list of last contributions of the same kind provided by other users
- They can be:
 - used as feedbacks
 - moderated by a back office personnel
 - **–** ..
- In the future (→) connection with a more powerful server based on 311 standard would be possible





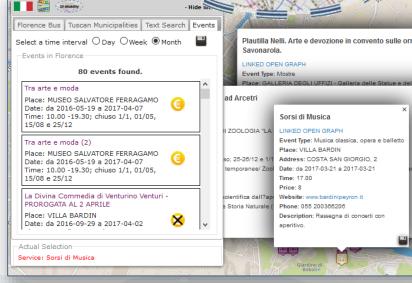




Access to Event information

- Getting Traffic Events
- Getting Critical Events
- Getting Events in the city
 - Theater, museum, show, sport, etc.
 - Getting Event details
 - Event kind, and thus ordering
 - in the day, week, and month
 - Location, and thus ordering, or selecting events per area, per residence
 - General information
 - Opening and cost (if any)
 - Etc.











Mobility

- Public Transport, PT
 - Getting tickets
 - Getting bus stops, lines, and timelines for bus, train and tramline (GTFS, ETL, ..)
 - Searching Services along a Pub. Transport line or closer to a stop
 - Searching the closest bus stops
 - searching for BUS stops via name
 - real time delays of busses
 - modal routing for Pub. Transport





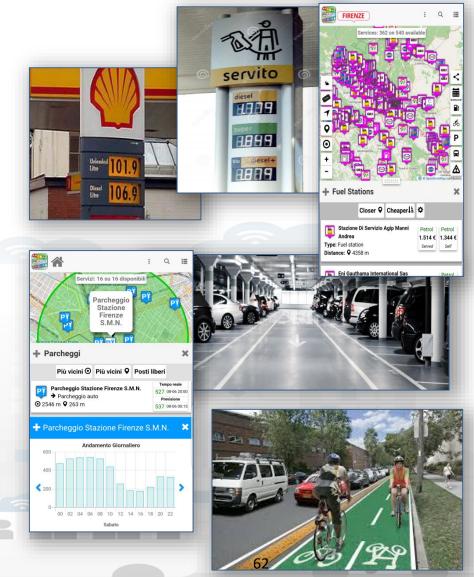
DISTRIBUTED SYSTEMS AND INTERNET TE PHYSICAL STREET THE PHYSICAL S



Private Transport

- Getting closer parking
- Getting parking forecast
- Getting closer free space on parking
- Getting fuel stations location and fuel product prices
- Getting bike sharing rack status
- Searching Services along a path or closer to a point or Service as Hotel, Restaurants, square, etc.
- Getting closer cycling paths
- Recharging stations: location and status
- Getting traffic information



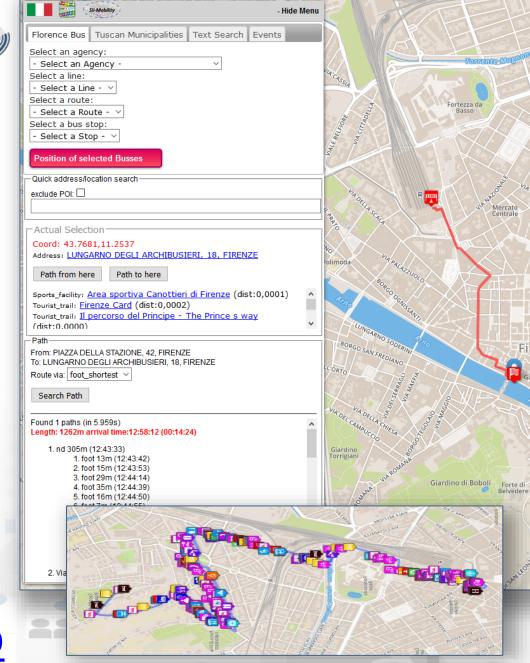






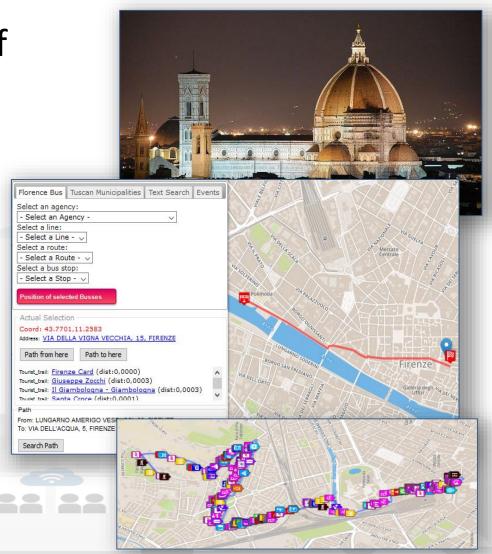
Private Mobility: routing and navigation paths

- To get the path from two points/POIs:
 - Shortest for pedestrian
 - Quietest for pedestrian
 - Shortest for private vehicles
- Search for POIs along the identified Path!
- http://www.disit.org/ServiceMap





- Getting location and description of Point of Interests, POIs: culture and tourism first
 - Location, images, phone, URL, etc.
 - Get image, video, audio, ...
- Search for POIs in areas and closer
- Get routing to reach location or POI by walking downtown
 - searching Services along the path
- Search for location, full text assisted
- Leave a score, take a picture, etc..





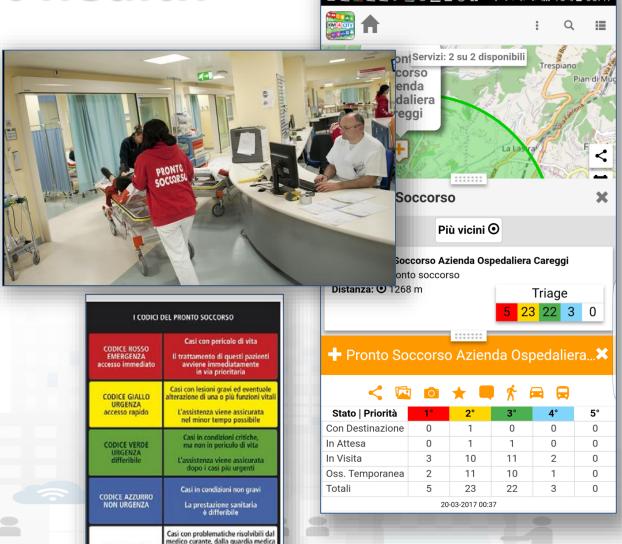
New way to access at health

Searching for pharmacies and

hospitals

 Getting the closest hospital first aid locations and status

 Getting real time updated information about the first aid status of major hospitals (triage)



CODICE BIANCO

o da ambulatori specialistici Tempi di attesa molto lungh







Access at Environmental

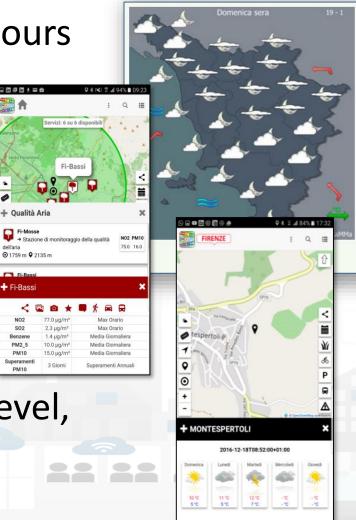


Getting weather forecast for the next hours

and days

 Getting alert information from Civil protection

- Getting air quality status
- Getting pollination status
- getting actual weather status: temperature, humidity, pressure, rain level,
- etc.









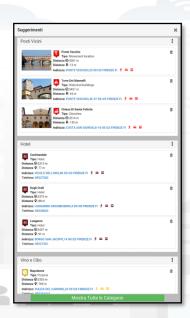




Profiled Suggestions to City Use

- Personalized suggestions
 - The server provide suggestions in the user context (location and time) arranged in a number of categories
 - Culture, mobility, food and drink, etc.
 - Alerts: civil protection, city council, twitter data, etc.
 - The city user may reject some of them, thus the suggestion engine learns about preferred topics and category











Personal Assistant Profiled Engagements to City



- The user are profiled to learn habits:
 - Personal POI and paths
 - Mobility habits

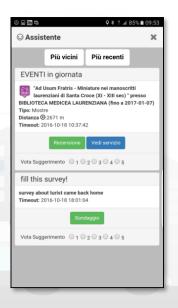
 Information and engagements sent to the city users are programmed according to the user

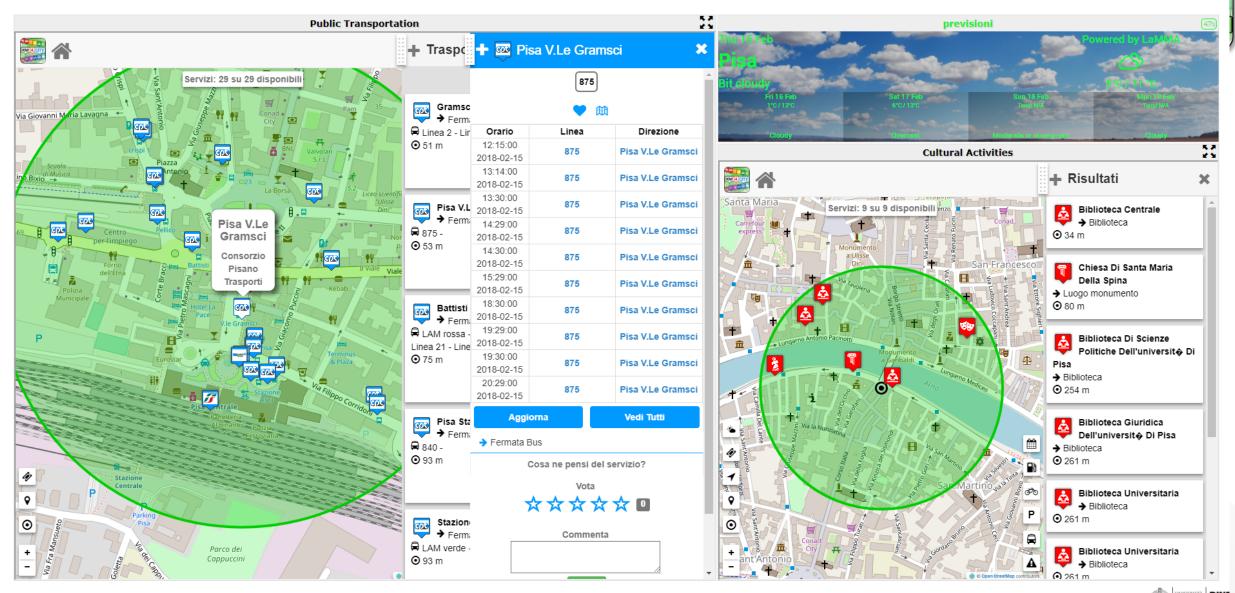
evolution to:

- Stimulate virtuous habits
- More sustainable habits
- More healthy habits, etc.
- Get feedbacks
- Provide bonus and prices,
- Send alerts,





















- Dashbaord Builder: https://dashboard.km4city.org/ User Manual to download: https://www.disit.org/7074
- ServiceMap: https://servicemap.km4city.org
- ServiceMap3D: https://www.disit.org/servicemap3d/
- Km4City WebApp: https://www.km4city.org/webapp/
- App Development Kit Tutorial: http://www.disit.org/6977
- Advanced Smart City API: http://www.disit.org/6991
- Km4City Ontology download: http://www.disit.org/6506
- Km4City ontology SVG: http://www.km4city.org/img/Km4City-v1-6-4.svg
- Tutorial for App developers: http://www.disit.org/7044
- Linked Open Graph and FLINT, SPARQL: LOG: http://log.disit.org/service/
- Guida e strumenti: Programmazione ETL per Data Warehouse: http://www.disit.org/6690
- GitHub: https://github.com/disit
- Twitter Vigilance su Pisa: http://www.disit.org/tv/index.php?p=chart_singlechannel&dashboard=&canale=Pisa







http://www.disit.org/7109

M4 CITY KM4 CITY

Magari siete interessati a lavorare al DISI

BANDO: 2 POSTI ASSEGNISTA, STUDIO E SVILUPPO DI SOLUZIONI PER L'INTERNET DELLE COSE, IOT/IOE, PER VARI AMBITI APPLICATIVI

TITOLO: Studio e sviluppo di soluzioni per l'internet delle cose, IOT/IOE, per vari ambiti applicativi (in inglese) Study and development of solutions for Internet of Thing/Everything for different applications scenarios

Il Bando e le istruzioni possono essere scaricate da

https://titulus.unifi.it/albo/viewer?view=files%2F002633971-UNFICLE-9ea2d448-2dd3-41e8-a41b-912a8ccfbed3-000.pdf

Campo principale della ricerca ICT
Sottocampo della ricerca Sistemi distribuiti, IOT, Big data
Area CUN 09

Settore Scientifico Disciplinare ing/inf05

Descrizione sintetica in italiano

L'assegno di ricerca ha come obiettivo lo studio e lo sviluppo di soluzioni distribuite basate su microservizi l'elaborazione dati in ambito internet of thing/everything, IOT/IOE. Lo studio sarà orientato allo sviluppo di soluzioni su architetture distribuite (hadoop, spark, GPU, cloud, nodeRED) per la gestione di processi e la raccolta dati su architetture parallele, con modelli di scaling su VM/clound e container, processi big data di data mining (modelli predittivi e di identificazione di anomalie), soluzioni di machine learning. Il lavoro si svolge nel contesto dei progetti Snap4City/Select4Cities H2020 (http://www.disit.org/7113) (Su Helsinki e Antwerp), Coll@bora del MIUR, Sii-Mobility http://www.sii-mobility.org MIUR (su tutta la regione Toscana), http://www.km4city.org (su Venezia) e WEEE LIFE della EC (http://www.disit.org/7114) su Firenze, REPLICATE H2020 e RESOLUTE H2020 su Firenze. Molti di questi progetti sono in collaborazione con importanti partner nazionali ed internazionali come: Leonardo, Thales, ECM, SWARCO, TIM, ENEL, etc., e moltissimi centri di ricerca (ENEA, CNR, UNIMI, UNICA,) e pubbliche amministrazioni: Firenze, Helsinki, Compenaghen, Antwerp, Pisa, Venezia, Cagliari, etc.

L'assegnista si troverà ad avere compiti specifici che potrà sviluppare in modo autonomo e al contempo ad

Acknowledgement

- Thanks to the European Commission for founding. All slides reporting logo of **RESOLUTE H2020** are representing tools and research founded by European Commission for the RESOLUTE project. **RESOLUTE** has received funding from the European Research Council (ERC) under the European Union's Horizon 2020 research and innovation program (grant agreement n° 653460).
- Thanks to the European Commission for founding. All slides reporting logo of **REPLICATE H2020** are representing tools and research founded by European Commission for the REPLICATE project. **REPLICATE** has received funding from the European Research Council (ERC) under the European Union's Horizon 2020 research and innovation program (grant agreement n° 691735).
- Thanks to the MIUR for co-fouding and to the University of Florence and companies involved.
 All slides reporting logo of Sii-Mobility are representing tools and research founded by MIUR for the Sii-Mobility SCN MIUR project.
- Thanks to the European Commission for founding. All slides reporting logo of Snap4City
 http://www.snap4city.org of Select4Cities H2020 are representing tools and research founded
 by European Commission for the Select4Cities project. Select4Cities has received funding from
 the European Research Council (ERC) under the European Union's Horizon 2020 research and
 innovation program (grant agreement n° 688196)
- **Km4City** is an open technology exploited by those projects and line of research of DISIT Lab. Some of the innovative solutions and research issues developed into the above mentioned projects are also compliant and contributing to the Km4City approach and thus are contributing to the open Km4City model of DISIT lab.

























Smart City



Piattaforma Km4City PISA

http://www.disit.org/km4city

Paolo Nesi, paolo.nesi@unifi.it

http://www.disit.org/7141

www.Km4City.org







