









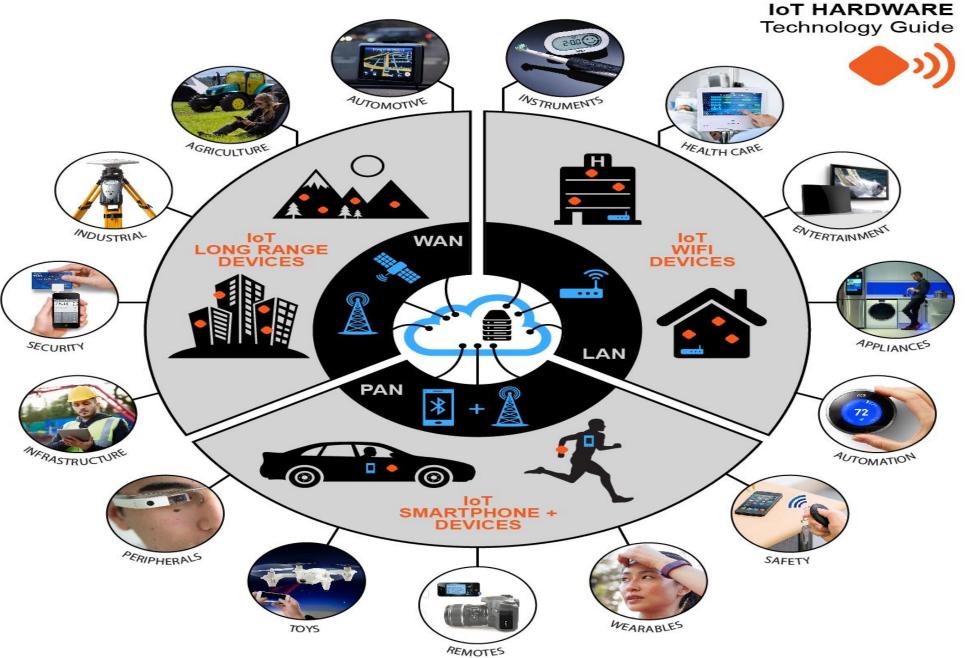
# Sistemi Distribuiti, Architetture e Soluzioni IOT

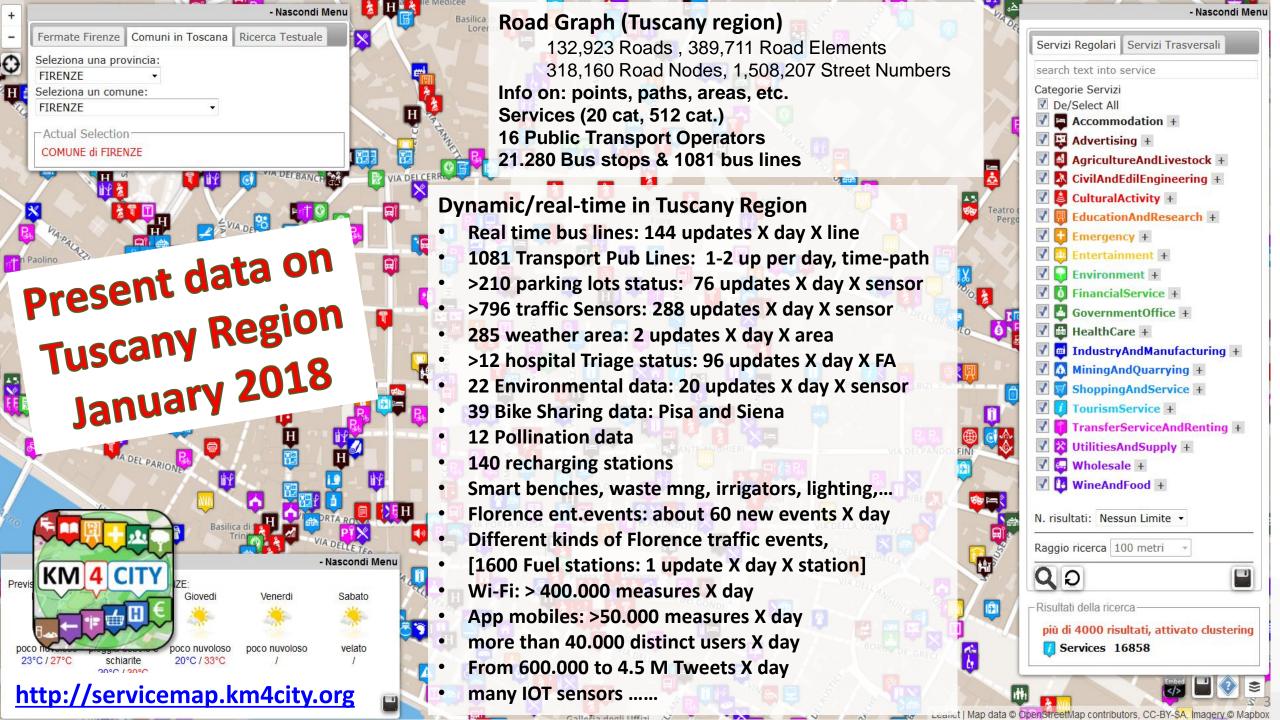
https://www.snap4City.org

https://www.Km4City.org





















# 10T Solutions

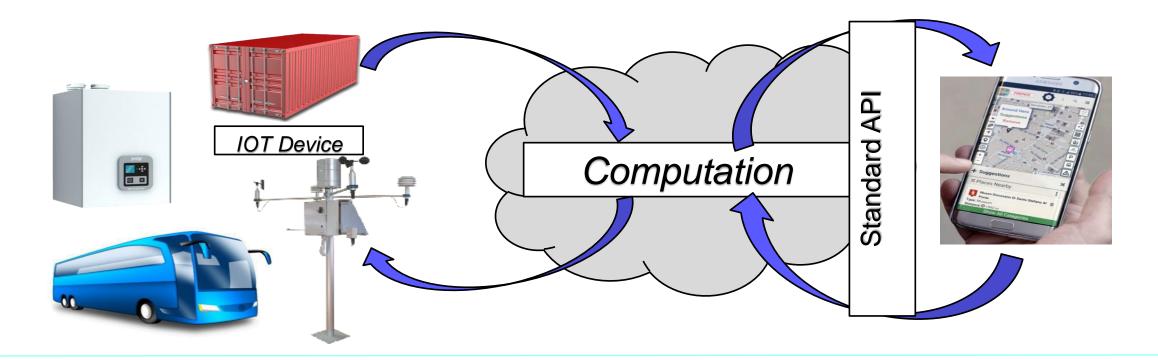




## **IOT Main Concept**

The implementation of smart services may implies the:

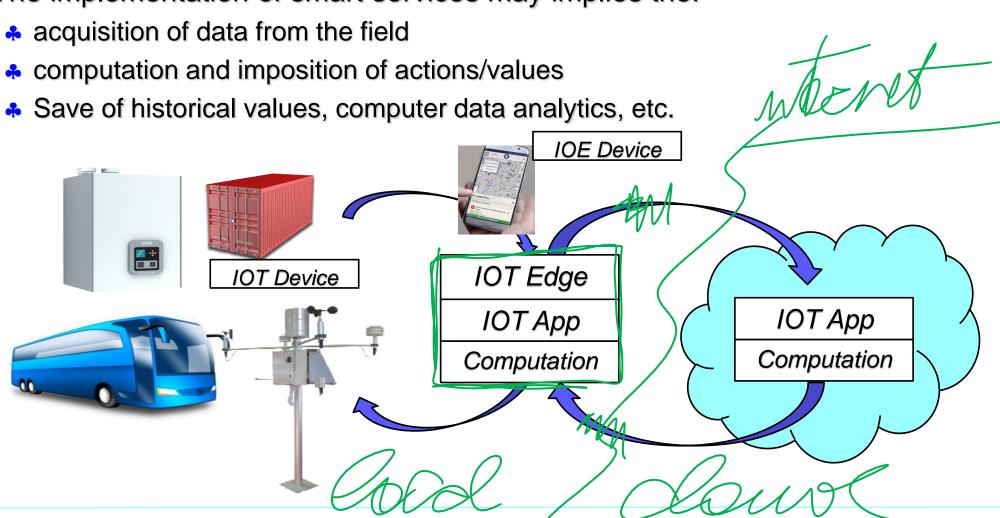
- acquisition of data from the field
- computation and imposition of actions/values
- Save of historical values, computer data analytics, etc.





## **IOT Main Concept**

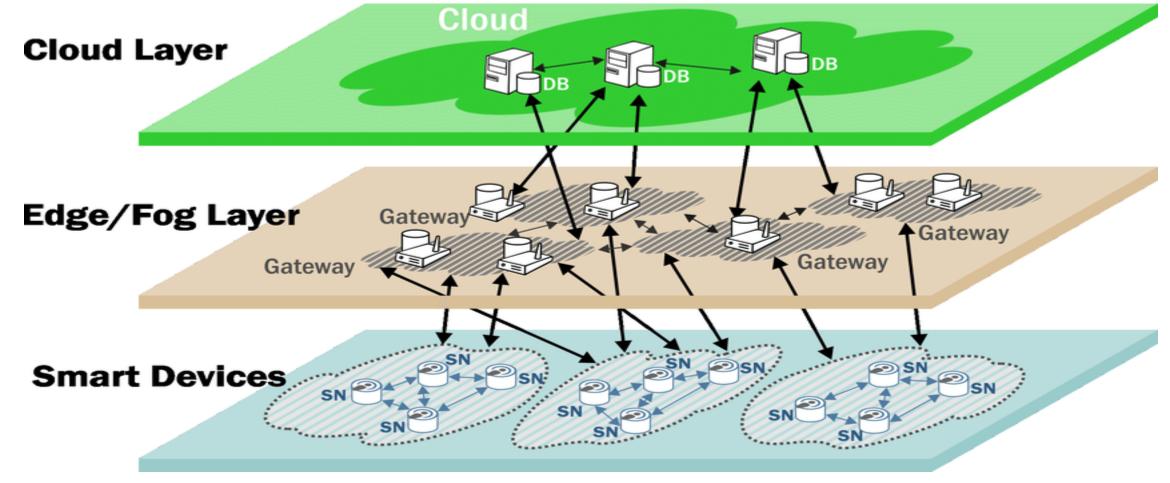
The implementation of smart services may implies the:

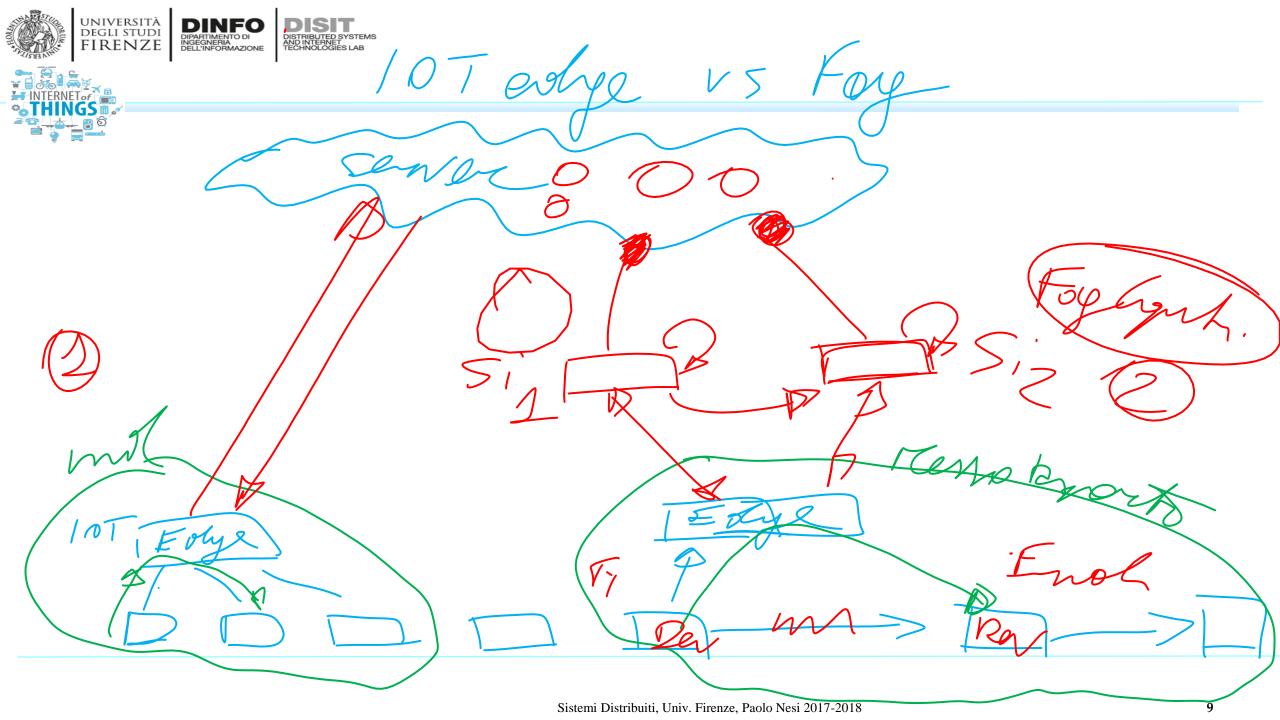










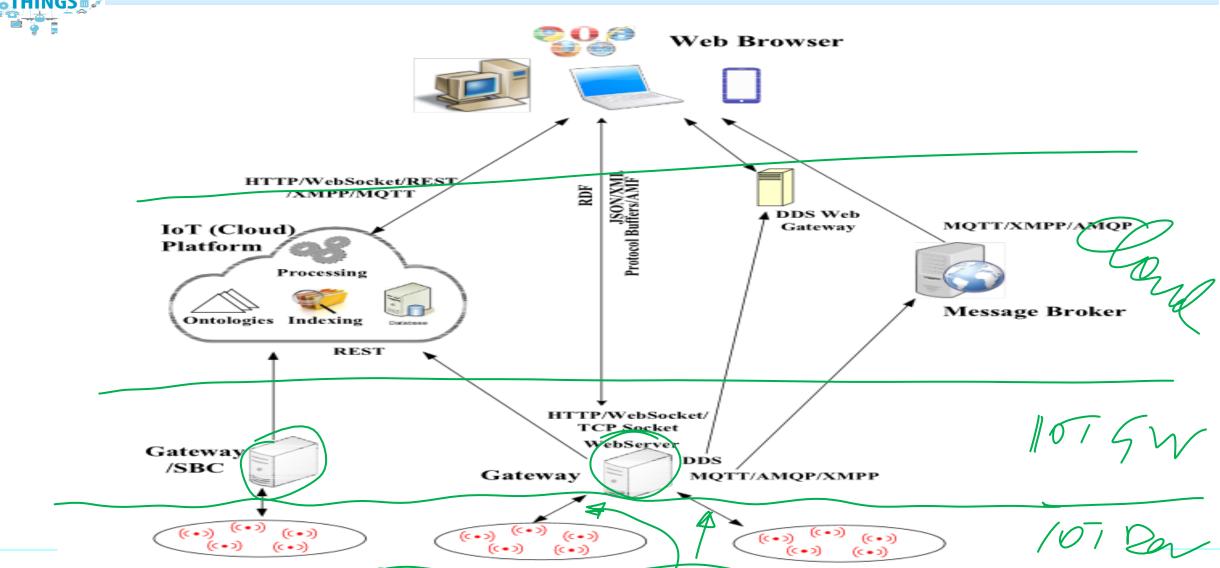










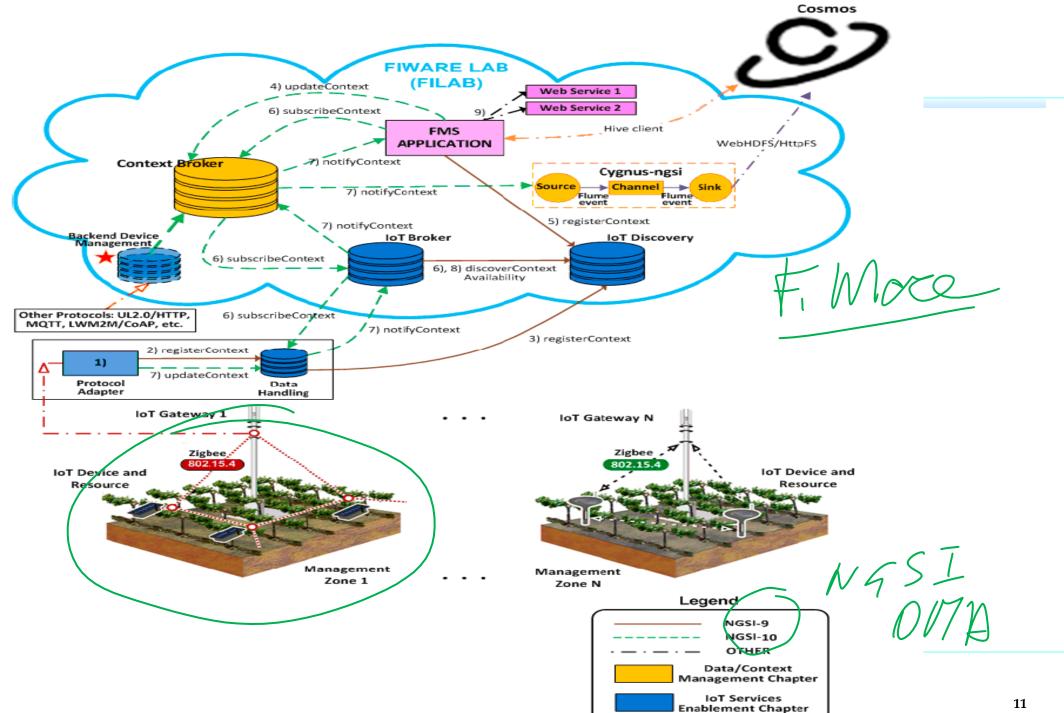


ZigBee/6LoWPan/BlueTooth/RFID readers

Sistemi Distribuiti, Univ. Firenze, Paolo Nesi 2017-2018







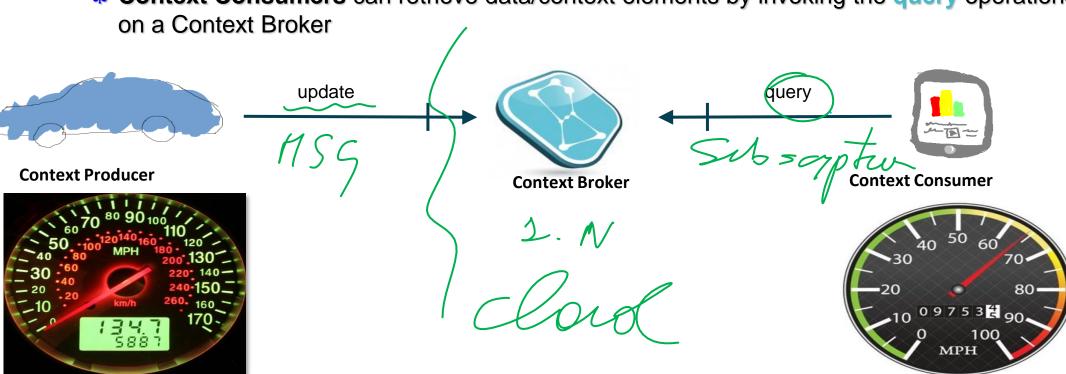


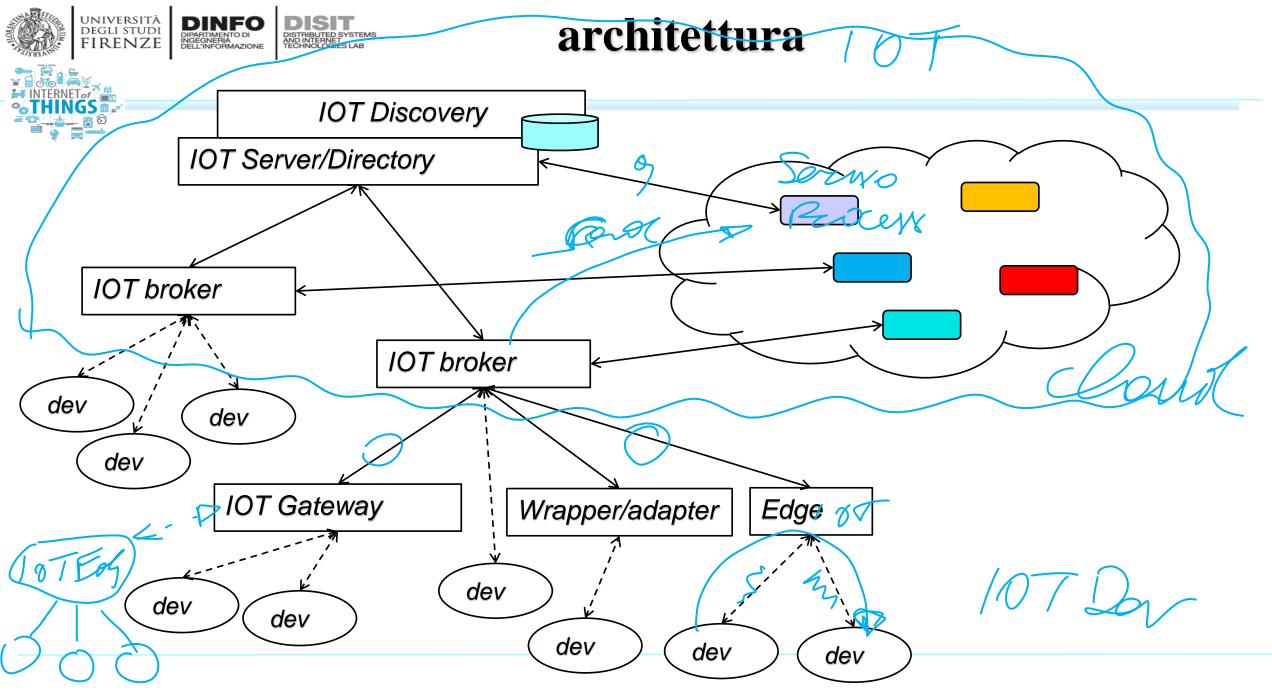
#### **IOT Context Broker**

#### Context Broker operations: create & pull data

Context Producers publish data/context elements by invoking the update operations on a Context Broker.

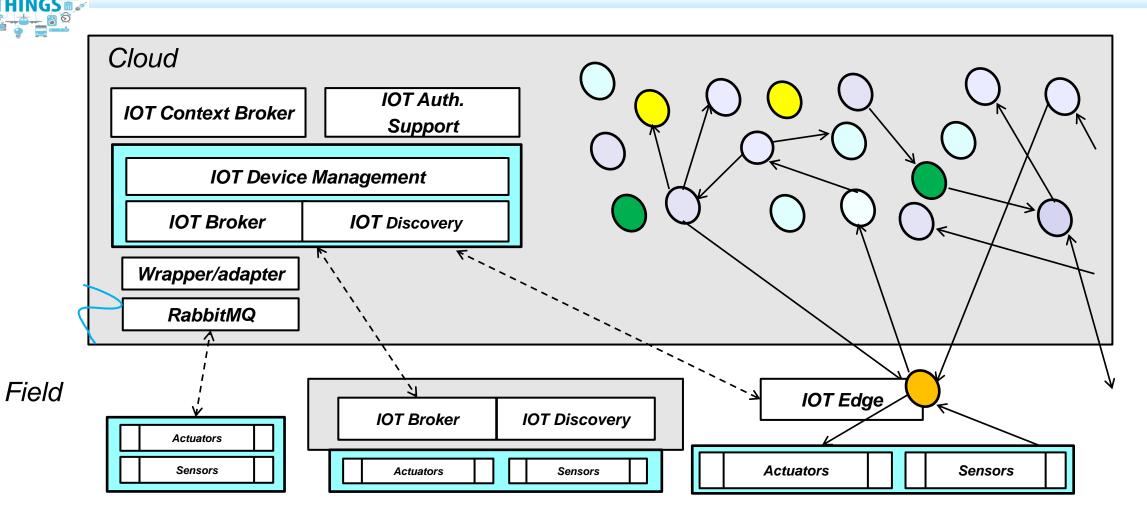
Context Consumers can retrieve data/context elements by invoking the query operations







# **Conceptual architecture**

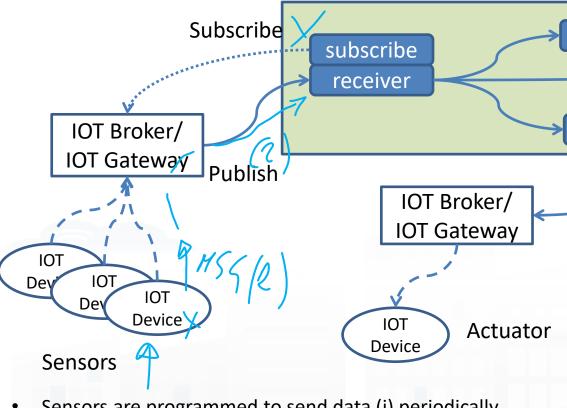






#### **IOT Basic**





- Sensors are programmed to send data (i) periodically, or (ii) when a relevant change occurs in the sensor value, or (iii) when events occur (for example a change of status of something), etc.
- Actuator perform some action on the field: change of status, reset, turn on something, change setting value, etc.

- IOT Application are data driven functional programs for data transformation.
- The IOT Application can subscribe to some IOT Brokers to receive data in Push from a specific IOT Device (sensor)
- The IOT App can publish some message toward some IOT Device (Actuator), passing via an IOT Broker.
- Continuous lines are messages via TCP/IP

**IOT Application** 

- Dashed lines are message via some radio channel (Lora, BT, Wi-Fi, ...)
- IOT Brokers and IOT Gateway can be distinct servers
- IOT Brokers can be on cloud

Publish

IOT Gateway performs the SW update, the business management, access in Push and Pull





**IOT Broker** 

**IOT Broker** 

IOT

Device

Device

Device

**IOT Gateway** 

IOT

IOT

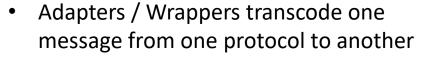
Dev

### **Definitions**



**IOT Application** 

IOT Brokers can be connected each other



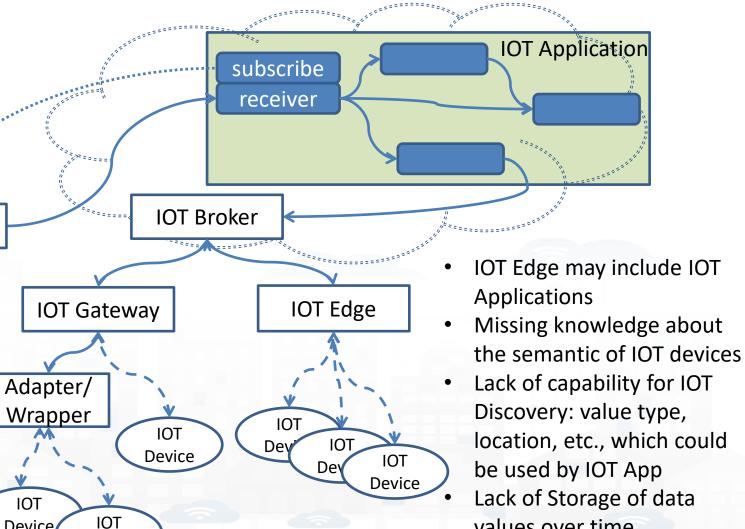
**IOT Gateway** 

IOT

**Device** 

IOT

Dev



- location, etc., which could be used by IOT App
- Lack of Storage of data values over time

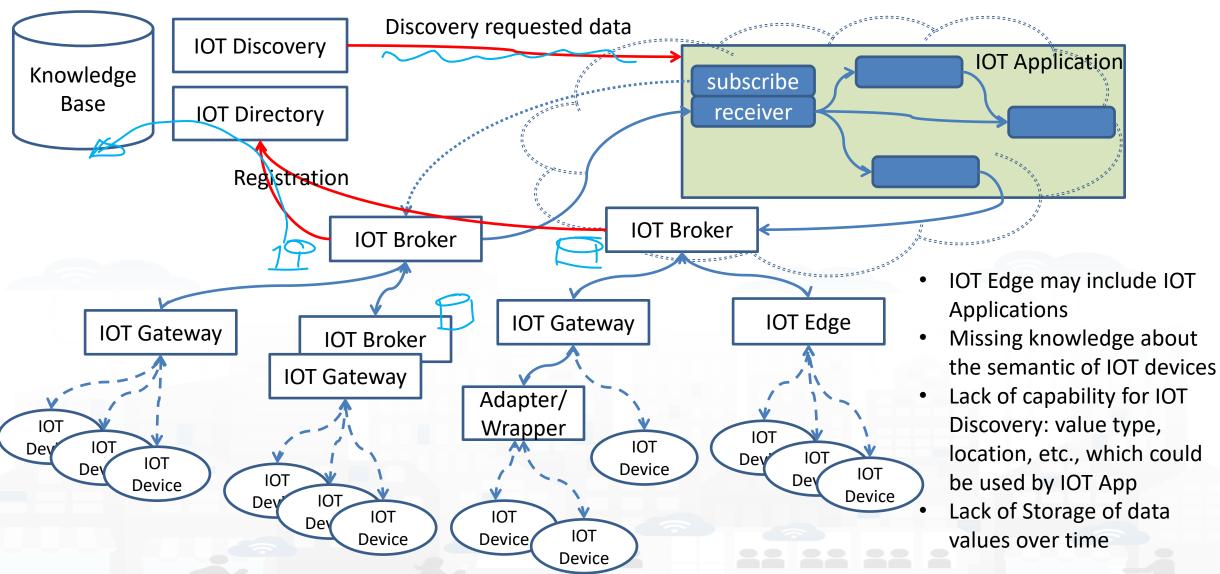






# **Definitions**












# **IOT/IOE Protocols**

# **Communication Patterns**






Discover register and "thrust" new devices on the network

Registration Search and registration



Telemetry Information Flows From device to another system for conveying status changes in the device


Push



to initiate activities



**Bulk action** 



**Notifications** Information flows from other systems to a device or a group for conveying status changes in the world

- **MQTT**
- HTTP(s)
- **AMQP**
- COAP
- NGSI
- OneM2M
- WebSocket

S

- Etc.

18





# **Note on Communication patterns**


- Not all Communication Patterns are supported by all Protocols
- Protocols implement Patterns, + formats, + sequences, etc.
- They are referred at level of communications
  - IOT Device  $\leftarrow$  → IOT Gateway  $\leftarrow$  → IOT Broker
- IOT Protocols mostly used at level of IP are:
  - NGSI V1/2, MQTT, COAP, AMQP, OneM2M, WS, ModBUS, ....
- Radio protocols are: Lora, ZigBee, 3G, Wi-Fi, etc.
- Formats: JSON, Geo-JSON, Linked Data, XML, CSV, ...
- Coding and compression: ZIP, base64, etc...





#### **IOT Brokers**

	AMQP	STOMP	JMS	COAP	NGSI	MQTT OASIS
RabbitMQ	X	X	X	X		X
Mosquitto						X
ActiveMQ	X	X	X			X
StormMQ	X					
HIVEMQ			X			X
ORION BROKER				X	X	X





# DINFO DIST DISTED SYSTEMS AND INTERNET TECHNOLOGIES LAB OF STACK PROTOCOLS

Session		MQTT, SMQTT, CoRE, DDS, AMQP, XMPP, CoAP,
Network	Encapsulation	6LowPAN, 6TiSCH, 6Lo, Thread,
	Routing	RPL, CORPL, CARP,
Datalink		WiFi, Bluetoeth Low Energy, Z-Wave, ZigBee Smart, DECT/ULE, 3G/LTE, NFC, Weightless, HomePlug GP, 802.11ah, 802.15.4e, G.9959, WirelessHART, DASH7, ANT+, LTE-A, LoRaWAN,

Management Security TCG, **IEEE 1905**, Oath 2.0, **IEEE 1451**, SMACK, SASL, ISASecure, ace, DTLS. Dice, ...

https://www.cse.wustl.edu/~jain/cse570-15/ftp/iot\_prot/



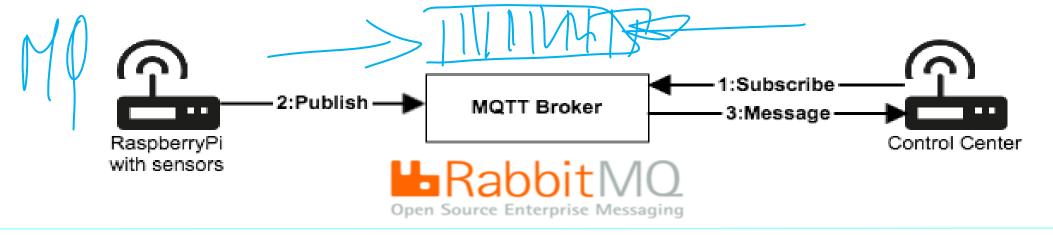


	GET	POST		
BACK button/Reload	Harmless	Data will be re-submitted (the browser should alert the user that the data are about to be re-submitted)		
Bookmarked	Can be bookmarked	Cannot be bookmarked		
Cached	Can be cached	Not cached		
Encoding type	application/x-www-form-urlencoded	application/x-www-form-urlencoded or multipart/form-data. Use multipart encoding for binary data		
History	Parameters remain in browser history	Parameters are not saved in browser history		
Restrictions on data length	Yes, when sending data, the GET method adds the data to the URL; and the length of a URL is limited (maximum URL length is 2048 characters)	No restrictions		
Restrictions on data type	Only ASCII characters allowed	No restrictions. Binary data is also allowed		
Security	GET is less secure compared to POST because data sent is part of the URL Never use GET when sending passwords or other sensitive information!	POST is a little safer than GET because the parameters and not stored in browser history or in web server logs		
Visibility	Data is visible to everyone in the URL	Data is not displayed in the URL		



#### **IOT Brokers**

	AMQP	STOMP	JMS	COAP	NGSI	MQTT OASIS
RabbitMQ	X	X	X	X		X
Mosquitto						X
ActiveMQ	X	X	X			X
StormMQ	X					
HIVE MQ.			X			X
ORION BROKER				X	X	X





# Comparison high level IOT protocols

Protocols	UDP/TCP	Architecture	Security and QoS	Header Size (bytes)	Max Length(bytes)
MQTT	TCP	Pub/Sub	Both	2	5
AMQP	TCP	Pub/Sub	Both	8	-
CoAP	UDP	Req/Res	Both	4	20 (typical)
XMPP	TCP	Both	Security	-	-
DDS	TCP/UDP	Pub/Sub	QoS	-	-
NGSI	TCP/IP			7	

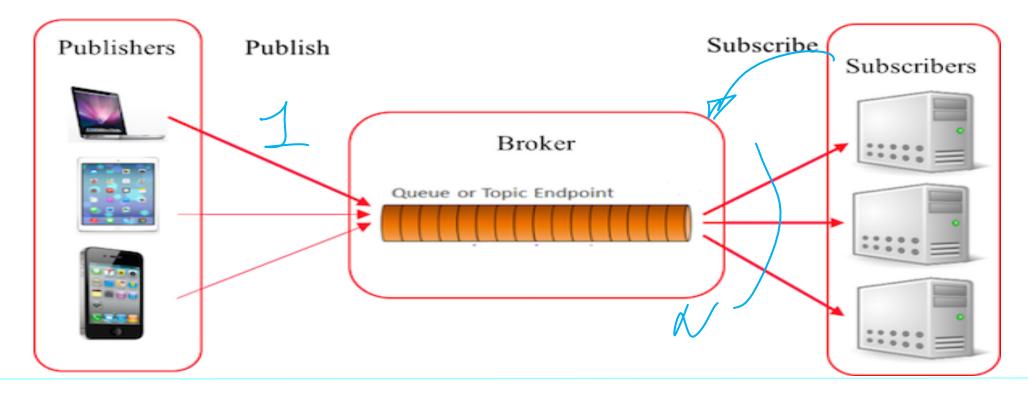






# MQTT: Message Queue Telemetry Transport

- security obtained with SSL/TLS since it is over TCP
- **ISO/IEC PRF 20922**
- Over TCP/IP, Async, pub/subscribe,
- payload agnostic (can be encrypted)

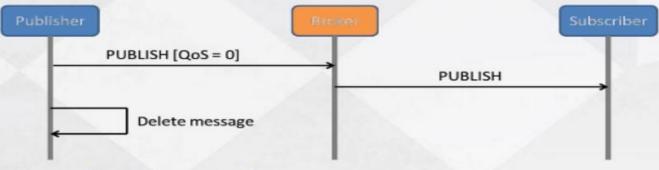




# MQTT QoS

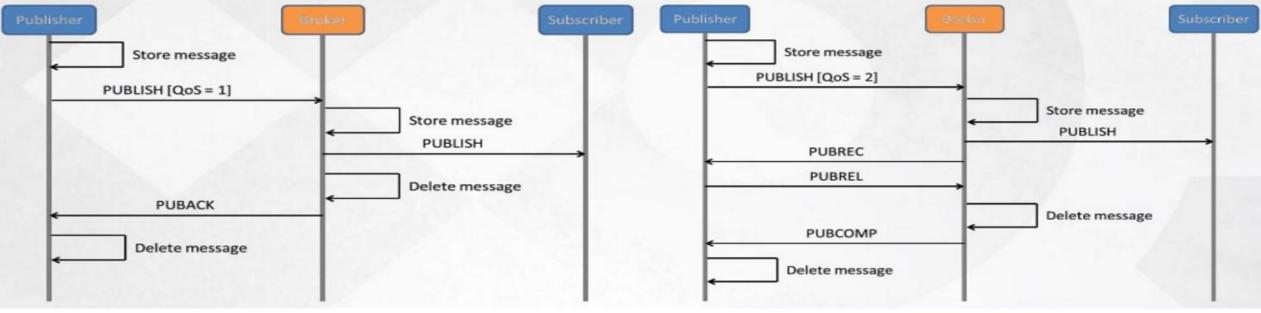


#### QoS 0: At most once (fire and forget)



#### QoS 1: At least once

#### QoS 2: Exactly once

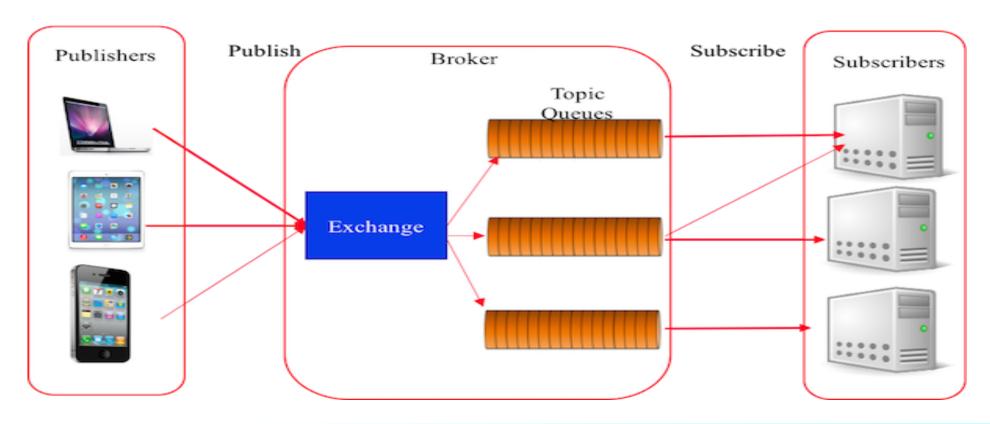






# **AMQP Advanced Message Queuing Protocol**

- □Over TCP, binary wire protocol
- □Exchange decoupling

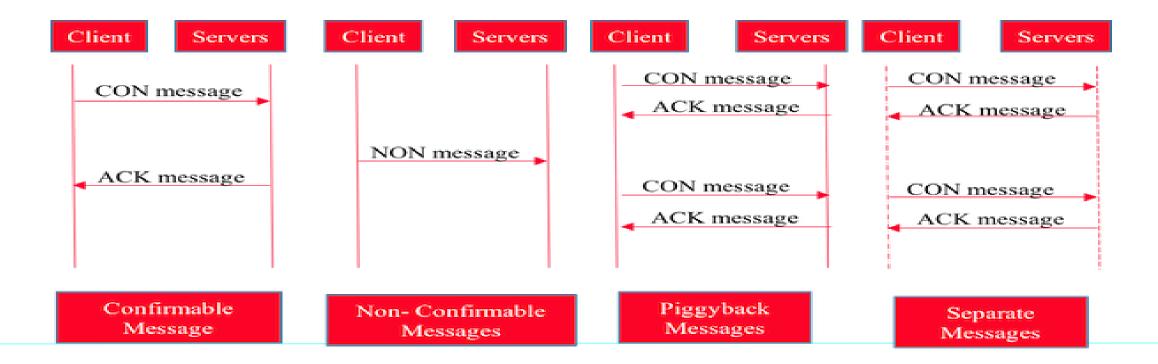






# CoAP: Constrained Application Protocol

- OMA LWM2M over IETF CoAP (Internet Engineering Task Force)
- security obtained with DTLS, Datagram TLS
- HTTP like over UDP with fixed header, no TCP





#### Other protocols

- **STOMP**: Streaming Text Oriented Messaging Protocol
  - Similar to HTTP
- XMPP: Extensible Messaging and Presence Protocol
  - Based on XML, proposed by IETF
  - Over TCP, can use HTTP
- WAMP: Web Application Messaging Protocol
  - WebSocket protocol by IANA
  - Over level 6
- SNMP by IETF, level 7
  - Over UDP, or IP
  - Monitoring status of servers
- SigFOX
- OneM2M AIOTI
  - a strategic enabler for IoT applications and companies developing IoT solutions





# DISIT DISTRIBUTED SYS Comparison of lowlevel IOT prot.

Protocolli	Standard	Frequenza	Range	Data Rates
IoT Bluetooth	Bluetooth 4.2	2.4GHz (ISM)	50-150m (Smart/BLE)	1Mbps (Smart/BLE)
		, ,	` '	
ZigBee	ZigBee 3.0 based on	2.4GHZ	10-100m	250kbps
	IEEE802.15.4			
6LoWPAN	RFC6282	(adapted and used over a variety	Vedi protocollo di	Vedi protocollo di supporto
		of other networking media	supporto	
		including Bluetooth Smart		
		(2.4GHz) or ZigBee or low-power		
		RF (sub-1GHz)		
WiFi		2.4GHz and 5GHz bands	Approximately 50m	600 Mbps maximum, but 150-200Mbps is
	802.11n (most		* * / *	more typical, depending on channel
	common usage in			frequency used and number of antennas
	homes today)			(latest 802.11-ac standard should offer
	nomes today)			500Mbps to 1Gbps)
Cellular	GSM/GPRS/EDGE	900/1800/1900/2100MHz	251rm may for CCM.	
Cenular		900/1800/1900/2100MHZ 	35km max for GSM;	(typical download): 35-170kps (GPRS), 120-
	(2G), UMTS/HSPA		200km max for HSPA	384kbps (EDGE), 384Kbps-2Mbps (UMTS),
	(3G), LTE (4G)		·	600kbps-10Mbps (HSPA), 3-10Mbps (LTE)
NFC	ISO/IEC 18000-3	13.56MHz (ISM)	10cm	100–420kbps
LoRaWAN	LoRaWAN	Various (europe, 868Mhz)	2-5km (urban	0.3-50 kbps
			environment),	200nst
		NAM ITS	15km (suburban	2 20,104
		VIN 4 ) UX	environment)	

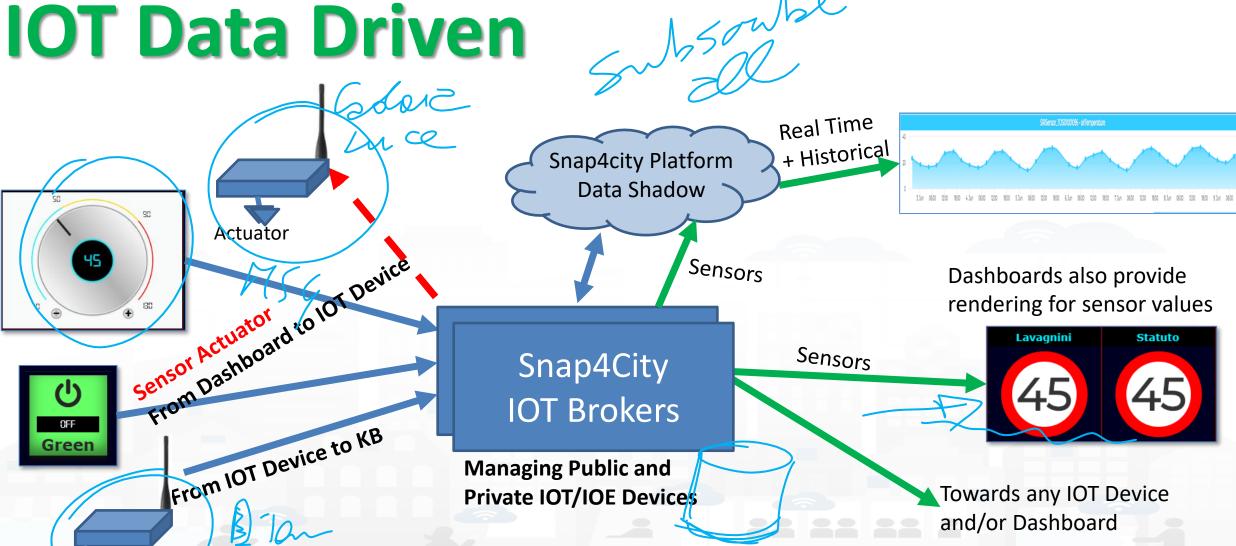


Sensors















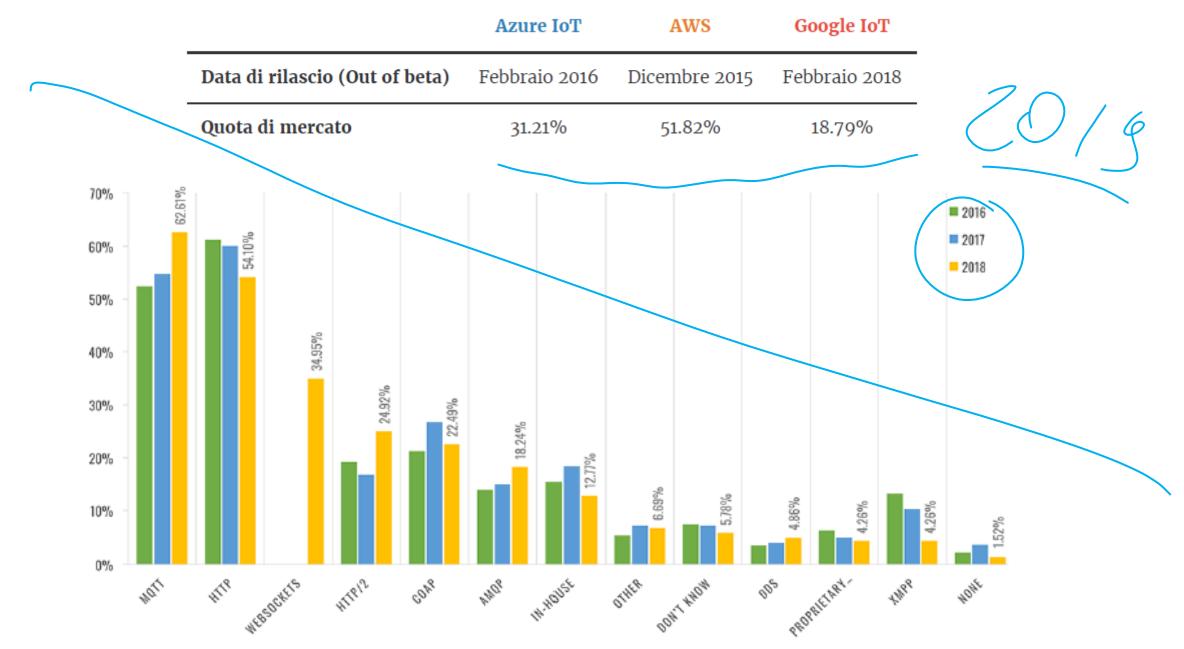




# IOT Architectures Comparison



Market S	ol		QI	ns					" Bus			OTAPP	*	3 oh				S	NAP4city
	OT Discovery Abstraction	Authentication, Authorization	Security end-2-end, secure on OT and Dashboards	Open HW and Open SW	ntegrated Community nanagement	Data Types: IOT Devices, IOT App, Dashboard, Data	Data Type: Publish/share, Delegation, Consent and change	Data Type: Download and Delete	Auditing on Data Type Access	Open Source end-to-end	Scalability IOT	Visual Programming end-to-end applications	Advanced Smart City API, MicroServices	Multi Domain Semantic $_{\mathcal{M}}$	Standard based Modules and OT, Open Devices	Resource Sharing	Data Analytics integrated	Dashboard H24/7, protected connection	Multi-protocol on IOT
		G				G	G	G	G										_
Snap4City	Υ	Υ	Υ	Υ	Υ	Υ	Υ	Υ	Υ	Υ	Υ	Υ	Υ	Υ	Υ	Υ	Υ	Υ	Y
KAA [53]	Υ	Υ	Υ	Υ	Υ	Υ	N	Υ	Υ	Υ	Υ	N	Υ	N	(Y)	N	N	Υ	Y
Thingsboard [55]	Υ	Υ	Υ	Υ	N	Υ	N	Υ	Υ	Υ	Υ	N	N	N	N	N	N	Υ	MQTT,coap, http
IOT eclipse.org [56]	N	N	N	(Y)	N	Υ	N	N	N	Υ	Υ	N	N	N	Υ	N	N	N	$\mathcal{O}$
IOT IGNITE [57]	N	Υ	N	Υ	N	Υ	N	Υ	Υ	Υ	Υ	Υ	N	N	N	N	N	Υ	MQTT
FIWARE [47]	N	Υ	N	Υ	N	N	N	Υ	N	Υ	(Y)	(N)	Υ	N	Υ	N	N	Υ	<u>(Y)</u>
ARM mbed IoT [48]	Υ	Υ	Υ	Υ	Υ	N	(N)	N	Υ	Υ	Υ	N	N	N	Υ	N	N	Υ	Limited
Airvantage [51]	<u> </u>	Υ	Υ	Υ	N	Υ	N	Υ	Υ	Υ	Υ	N	N	Ŋ	N	N	N	Υ	MQTT, HTTP
AWS [43]	Υ	Υ	Υ	Υ	N	Υ	(N)	Ŷ	Υ	Ν	Υ	Ν	N	N	Υ	Υ	(Y)	Υ	Limited
Azure IOT [44]	Υ	Υ	Υ	Υ	Υ	Υ	Υ	Υ	Υ	Ν	Υ	N	N	N	Υ	Υ	(Y)	Υ	Limited
PTC ThingWorkx [59]	N	Υ	Υ	Υ	Υ	Υ	N	N	Υ	N	Υ	Υ	N	N	Υ	N	Ν	Υ	Υ
<b>Bosch IoT Suite [58]</b>	Υ	Υ	Υ	Υ	Υ	(Y)	(N)	Υ	Υ	N	Υ	Υ	Υ	N	Υ	N	Υ	Υ	Υ
CISCO Jasper [55]	Υ	Υ	Υ	Υ	N	(Y)	(N)	N	Υ	Ν	Υ	Ν	N	N	Ν		(Y)	Υ	N
Siemens MindSphere [60]	Υ	Y	Υ	(Y)	N	Y	(N)	Υ	Υ	N	Υ	Υ	N	N	Υ	N	Υ	Υ	Υ
Carriots [54]	Υ	Υ	Υ	(Y)	N	Υ	N	N	Υ	Ν	Υ	N	N	N		N	N	Υ	MQTT
Google IOT [45]	Υ	Y	Υ	Υ	Υ	Υ	N	Υ	Υ	N	Υ	N	N	N	N	N	(Y)	(Y)	MQTT, HTTP
Homekit Apple [50]	Υ	Υ	Υ	Υ	N	Υ	N	N	Υ	Ν	(Y)	N	N	N	Ν	Υ	N	Υ	Limited
Smarthing Samsung [52]	Υ	Υ	Υ	Υ	Υ	Υ	(Y)	Υ	Υ	N	(Y)	N	N	N	N	N	N	Υ	Limited

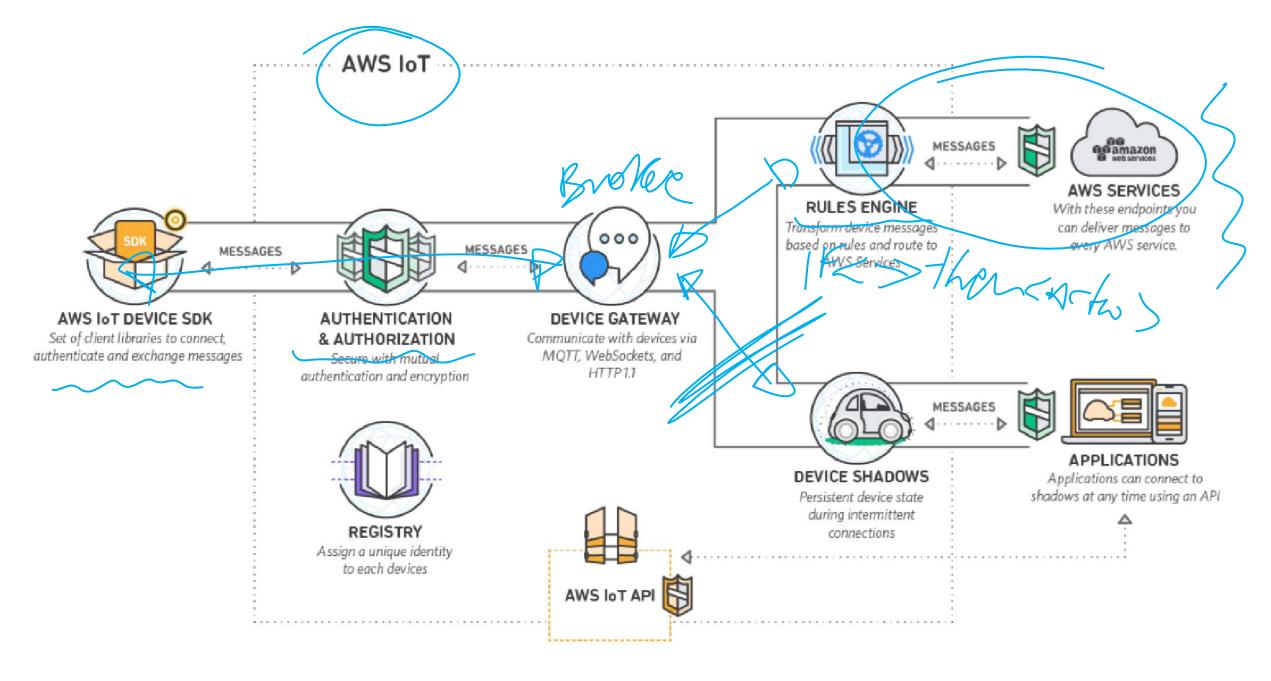


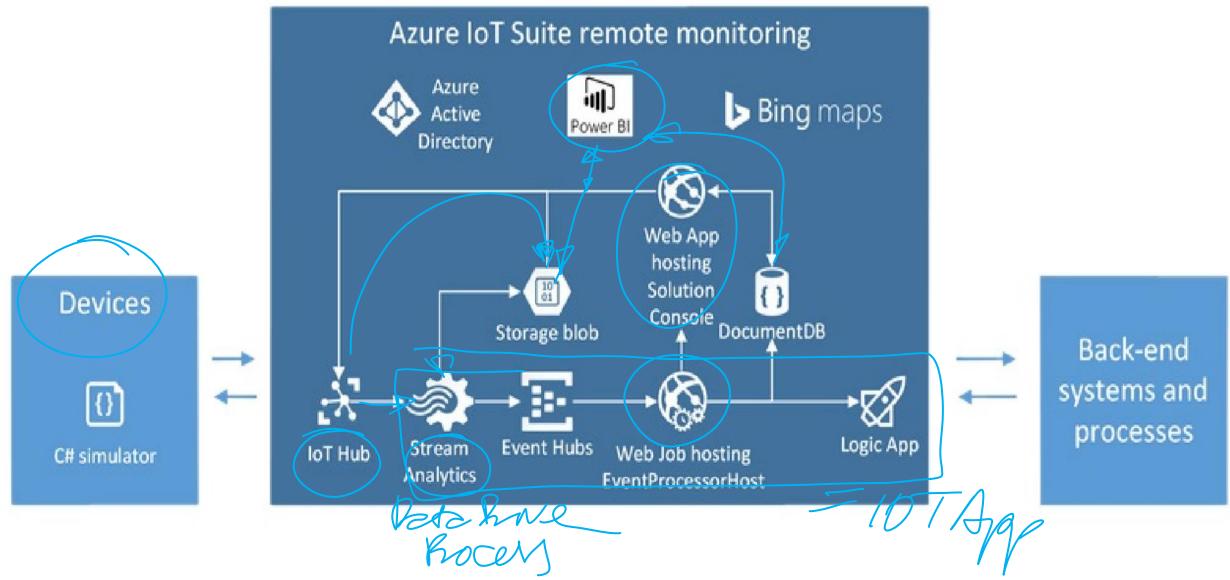
	Azure IoT	AWS	Google IoT
Data di Rilascio (Out of Beta)	Febbraio 2016	Dicembre 2015	Febbraio 2018
Documentazione	Ottima	Molto Buona	Sufficiente
Certificazione	Ottenibile inviando l'applicazione sviluppata	Ottenibile sostenendo esami relativi a specifici ambiti	Ottenibile sostenendo esami relativi a specifici ambiti
Tipologia Certificazione	Non definita	Per specializzazione (Big Data, Security ecc) oppure per ruolo (Architect, Developer ecc)	Cloud Architect, Data Engineer, Suite Administrator
Vantaggi	Logo, crediti, sottoscrizioni, consulenze, accesso alla community ed eventi	Accesso alla community, logo, merchandise, accesso ad eventi	Non previsti

		Azure IoT	AWS	Google IoT		
,	Architettura	Hub che comunica con tutti gli altri servizi.	I dati vengono raccolti dal Rules Engine e dal Device Shadows. A partire da questi si attivano i vari servizi.	Core che comunica con Funzioni, Pub/Sub e Dataflow. Questo si interfaccia agli altri servizi		
	API	REST	REST	REST		
•	Protocolli	MQTT, AMQP, MQTT on WebSocket, AMQP on WebSocket, HTTPS, (1)	MQTT, MQTT on WebSocket, HTTPS	MQTT, HTTP		
	Sicurezza	TLS	TLS (mutual)	TLS		
•	Autenticazione	SAS Token, IAM, x.509	x.509, IAM, Amazon Cognito, Federated, (2)	JSON Token, IAM, x.509		
•	SDK	.NET, Java, Node.js, C, Python, (3)	C, Javascript, Java, Python, IOS, Android, Arduino Yun	Go, Java, .NET, Javascript, IOS, Android, PHP, Ruby, Python		
	Starter Kit	Intel. Raspberry Pi, Freescale, Texas Instruments, Seeed, resin.io, MinnowBoard, BeagleBoard	Broadcome, Marvell, Renesas, Texas Instruments, Intel, Microchip, Seeed, Mediatek, Qualcomm, BeagleBoard	Microchip, Adafruit, Marvell, TechNexion, Grove, Realtek, Allwinner, MangOH.		

	Azu	re IoT AWS	Google IoT					
Edge					Azure Io	T AW	7S Google IoT	
Storage	Blob SQL	o, CosmosDB,	0	Protocolli	MQTT, AM MQTT or WebSock	n on Webs	Socket,	
Big Data		$\mathcal{I}$	7		HTTPS, AMQP o	,	13	
Data Visualizatio	on Pow	ver Bi			WebSock	tet		
Artificial Intellig	gence	× ×	<b>X</b>	\Communicati Patterns	Notificati	on, Notific	ation, Notification,	
Intelligence API	Intelligence API Language, Speech, Vision, Knowledge				Commar	nd Comn	nand Command	
	Azure IoT	AWS	Google IoT		Azure IoT	AWS	Google IoT	
in bas	e fasce di prezzo se al numero di aggi scambiati	Costo unitario per messaggio e per tempo di connessione del dispositivo	Costo basato sul volume di dati scambiati	Scalability	Scaling da configurare mediante funzione	Servizio di scaling automatico	Servizio di scaling automatico	
	Azure IoT	AWS	Google IoT	Rimborsi	10% di rimborso fino al	10% di rimborso fino al	10% di rimborso fino al 99%, nella fascia fino al	
Sicurezza	TLS	TLS TLS (mutual)		_	99%, al di sotto viene	99%, al di sotto viene	95% viene restituito il 25% e al di sotto di questa il 50%	
Autenticazione	SAS Token, IAM, x.509	x.509, IAM, Amazon Cognit Federated Identities	o, JSON Token, IAM, x.509	_	rimborsato il 25%	rimborsato il 30%		

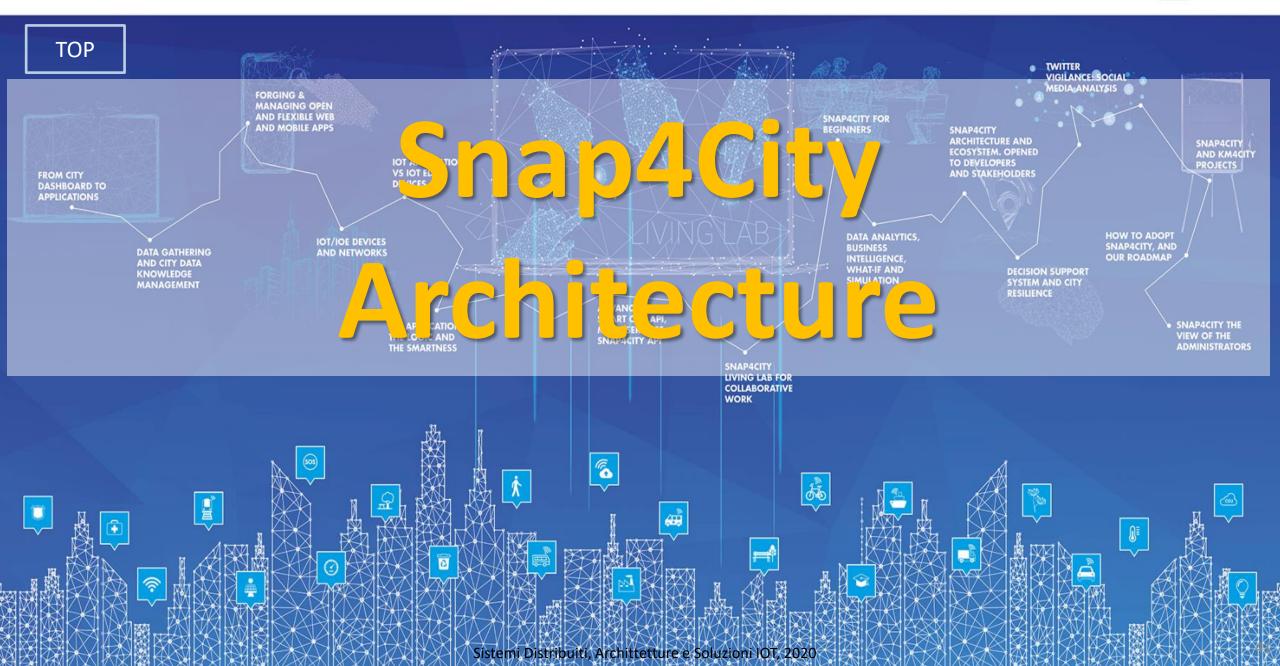
37






#### **SCALABLE SMART ANALYTIC APPLICATION BUILDER FOR SENTIENT CITIES**











SCALABLE SMART ANALYTIC APPLICATION BUILDER FOR SENTIENT CITIES















#### **URBAN PLATFORM: SMART CITY IOT AS A SERVICE AND ON PREMISE**

**DASHBOARDS & APPLICATIONS** 





**CONTAINERS** 

- LOCAL GOVERN
- STAKEHOLDERS
- IN-HOUSE
- ENERGY OPERATORS
- MOBILITY OPERATORS
- COMMERCIAL **OPERATORS**
- SECURITY OPERATORS
- INDUSTRIES
- RESEARCHERS
- START-UPS **ASSOCIATIONS**



TEST CASES, SCENARIOUS, VIDEOS, HACKATHONS

TRAINING TUTORIALS, COMMUNITY MANAGEMENT

OPEN SOURCES, COMMUNITY OF CITIES

- GDPR
- SECURITY
- PRIVACY
- ASSESSMENT
- AUDITING
- PENTESTED

- **OPEN IOT DEVICES**
- IOT EDGE
- IOT GATEWAY
- PAX COUNTERS
- IOT BUTTONS

#### OT DIRECTORY - ERVICE MAP .





MICTOSERVICES & ADVANCED SMART CITY API



PST • SIMULATIONS • RISK ANALYSIS • PESILIENCE ANALYSIS



KM4CITY DATA AGOREGAT KNOWLEDGE BASE - EXPERT SYSTEM OF THE CITY - BIG DATA STORE

IOT MNG - DATA MNG - DATA INSPECTOR - PROCESS MNG - USER ENGAGEMENT - GDPR MNG ...



















MOBILE & WEB APPLICATIONS

DEVELOPMENT SUGGESTIONS - MOBILE APPS - MCGROOV G ANELS - PLATFORM UTILITIES -RECOVER SMART APPLICATIONS

DATA ANALYTICS TOOLS - MICRO-APPLICATIONS



















**IOT APPLICATIONS - INSTANT APPS** 

OP VEN APPLICATIONS . P.CAL TIME VING . BATCH PROCESSING ANY PROTOCOL & TORMAT

LIVING LAB - DEV TOOLS - COWORKING















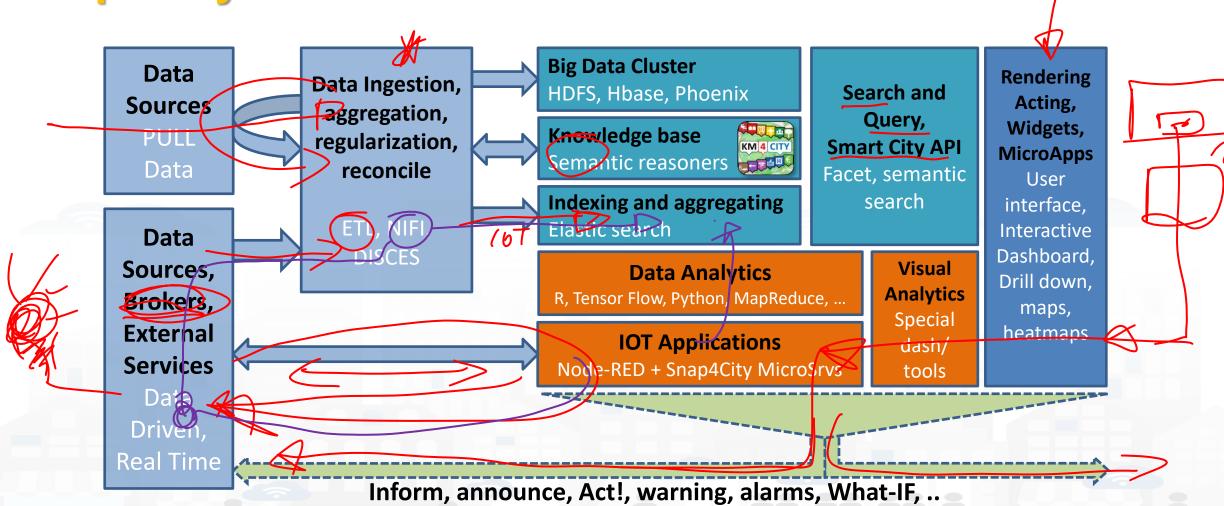












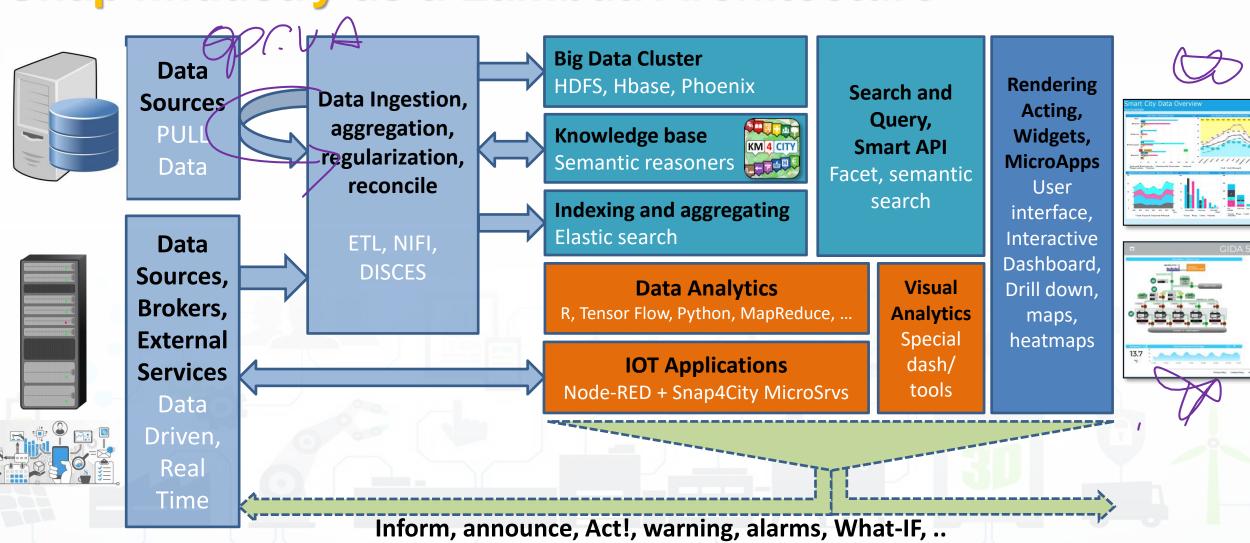








### Snap4Industry as a Lambda Architecture











### **Smart City Functional Architecture**

Transport systems Mobility, parking



Public Services. Govern, events, ...



Sensors, IOT Cameras,



Environment, Water,

energy



Shops, services,



Social Media









#### **Data** Sources

**PULL** Data

**Data** 

Sources,

Brokers,

**External** 

**Services** 

Data

Real Time

#### Data Ingestion, aggregation, regularization, reconcile

ETL, NIFI, DISCES

#### **Big Data Cluster** HDFS, Hbase, Phoenix

**Knowledge base** 



Indexing and aggregating Elastic search

#### **Data Analytics**

KM 4 CITY

R, Tensor Flow, Python, MapReduce, .

#### **IOT Applications**

Node-RED + Snap4City MicroSrvs

Search and Query, **Smart City API** Facet, semantic

search

#### **Analytics** Special

dash/


Rendering Acting, Widgets, **MicroApps** 

User interface. Interactive Visual Dashboard **Drill** down

maps, heatmaps









Inform, announce, Act!, warning, alarms, What-IF, ..

#### www.snap4city.org

Home How and Why To Use it ▼

Tools ▼

Login

Tutorials and Videos ▼



- ② Dashboards (Public)
- Knowledge and Maps . Service Map (Toscana)

  - Service Map 3D (Firenze)
  - Helsinki Service Map
  - Garda Lake Service Map
  - Cagliari Service Map
  - Service Map 3D (Helsinki)
- Micro Applications
- External Services
- Data Set Manager: Data Gate
- Resource Manager
- Management ▼
- Help and Contacts .
- Documentation and Articles
- Km4City portal
- ☑ DISIT Lab portal



Home / Snap4City - scalable Smart aNalytic Application builder for sentient Cities

#### Snap4City - scalable Smart aNalytic APplication builder for sentient Cities

















Installations



What People say







**IOT Applications** 





Data Analytics









**Smart City API** 











Smart Cities need to set up a flexible Living Lab to cope with the city evolution in terms of services and city users' needs and sustainability. Snap4City solution (https://www.snap4city.org) provides a flexible method and solution to quickly create a large range of smart city applications exploiting heterogeneous data and enabling services for stakeholders by IOT/IOE, data analytics and big data technologies. Snap4City applications may exploit multiple paradigms as data driven, stream and batch processing, putting cocreation tools in the hands of: (i) Smart Living Lab users and developers a plethora of solutions to develop applications without vendor lock-in nor technology lock-in, (ii) final users customizable / flexible mobile Apps and tools, (iii) city operators and decision makers specialized / sophisticated city dashboards and IOT/IOE applications for city status monitoring, control and decision support. Snap4City satisfies all the expected requirements of Select4Cities challenge PCP and much more, and it is 100% open source, scalable, robust, respects user needs and privacy; provides MicroServices and easily replaceable tools; compliant with GDPR; provides a set of tools for knowledge and living lab management, and it is compliant



Registration

New Registration

Request a new passwork





















## **IOT Device Registration**







### Standards and Interoperability

Compliant with: AMQP, COAP, MQTT, OneM2M, HTTP, HTTPS, TLS, Rest Call, SMTP, TCP, UDP, NGSI, LoRa, LoRaWan, TheThingsNetwork, SigFOX, DATEX II, SOAP, WSDL, Twitter, FaceBook, Telegram, SMS, OLAP, MySQL, Mongo, HBASE, SOLR, SPARQL, EMAIL, FTP, FTPS, WebSocket, WebSocket Secure, ModBUS, OPC, GML, RS485, WFS, WMS, ODBC, JDBC, Elastic Search, Phoenix, XML, JSON, CSV, db, GeoJSON, Enfuser FMI, Android, Raspberry Pi, Local File System, ESP32, Libelium, IBIMET, OBD2, SVG, XLS, XLSX, TXT, HTML, CSS, etc.





























#### Level 3 user: add personal devices and create Dash

- With Smart city data and information +
- Personal IOT/IOE, which can be registered and created **IOT** and City data World My Dashboard







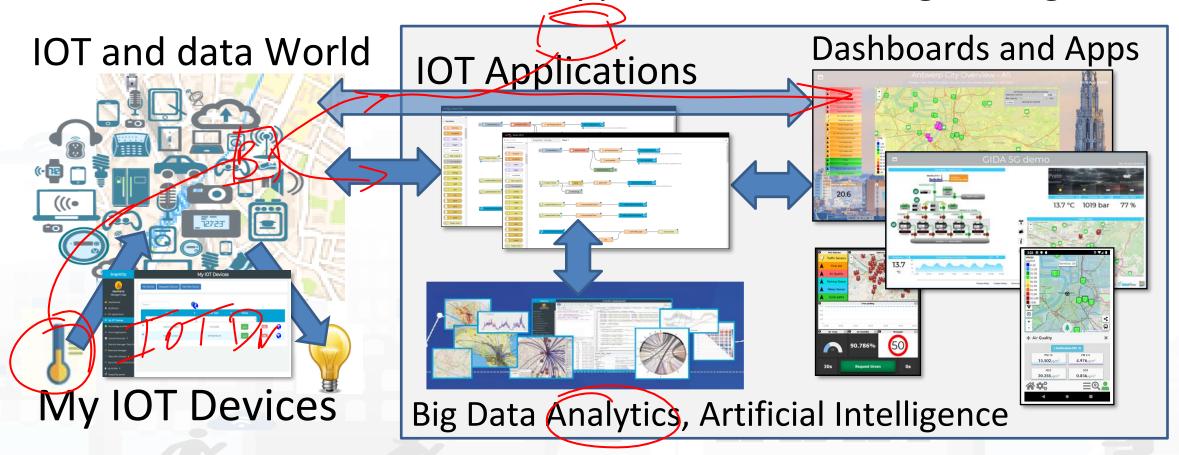






#### **Sentient Solutions**

Dashboards with data driven IOT Applications enforcing intelligence



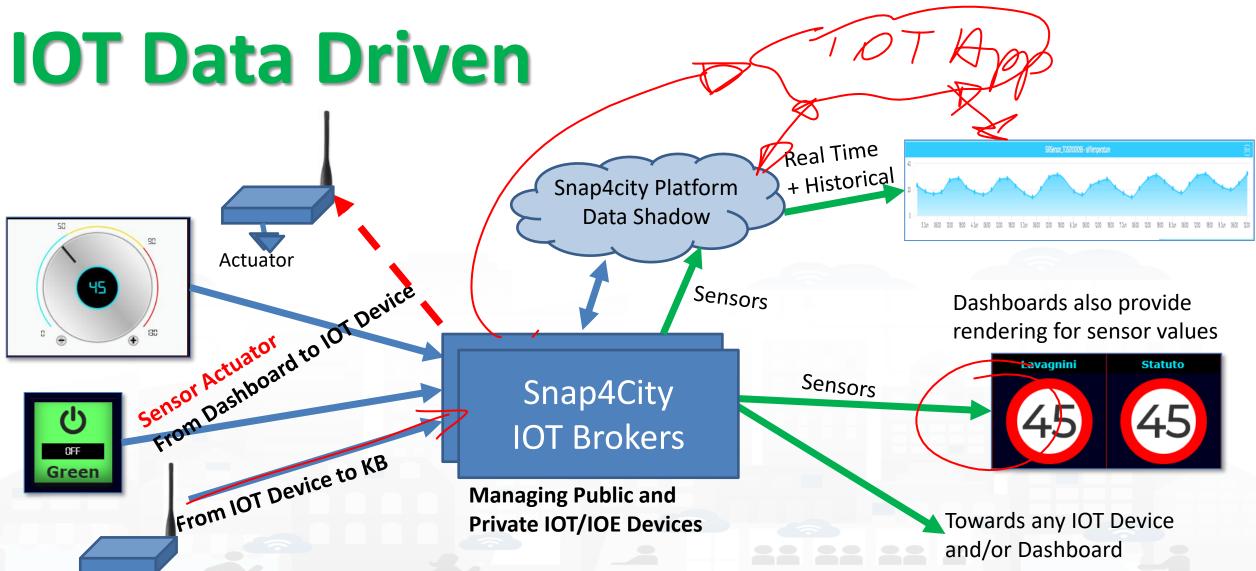


Sensors













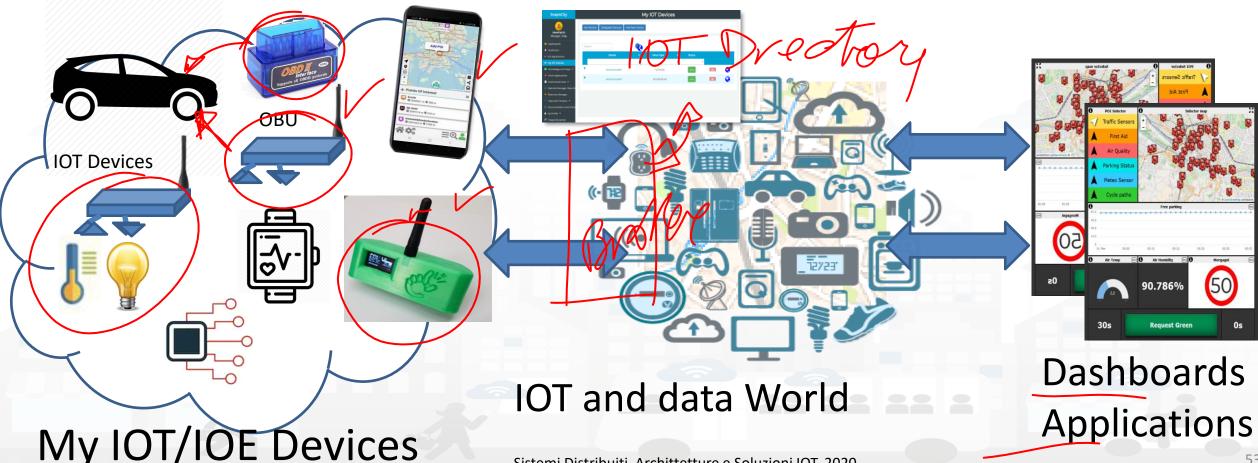






### To Start we are going to use Direct Dashboards

Dashboards accessing data available on Platform, including your own data coming from Mobile App, already registered!!!



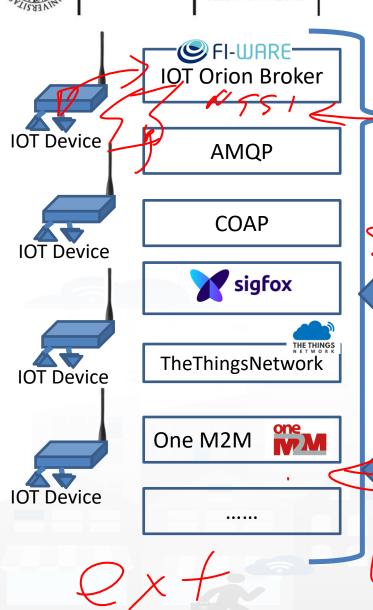


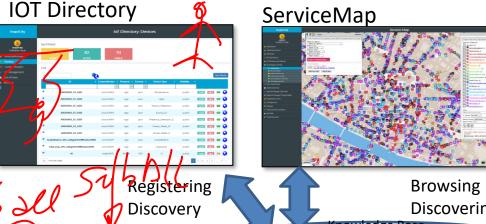




### **IOT Architecture**




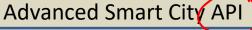


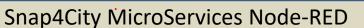


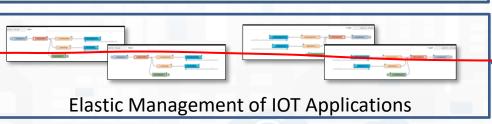
Data Shadow, Elastic Search











Clarid (



Types

Level

High





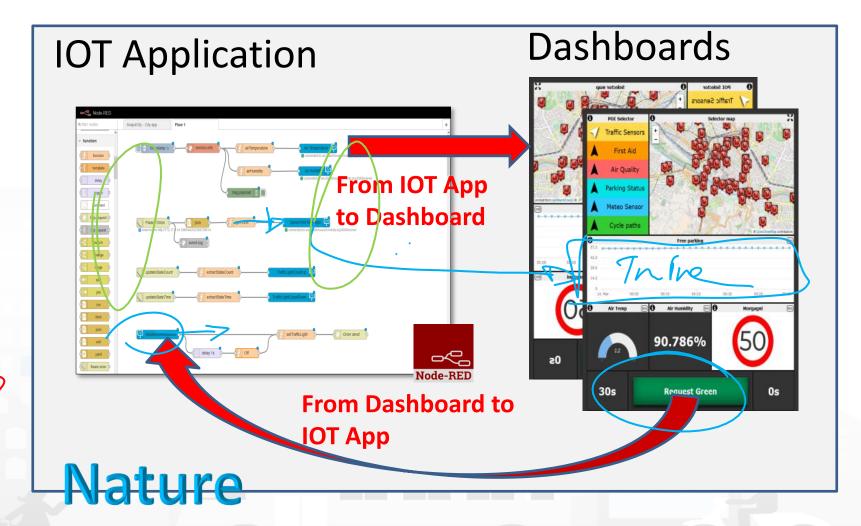
### **HLT:** Sensors-Actuators

- Complex Event
  - **Dashboard-IOT App**
- External Service
- Heatmap
- **KPI** (Key Performance Indicator)
- MicroApplication
- My Personal Data
- MyKPI

MyPOI

POI (Point of Interest)

- Sensor
- Sensor Actuator
- Special Widget | 1/1/7 \
- Wfs (GIS)

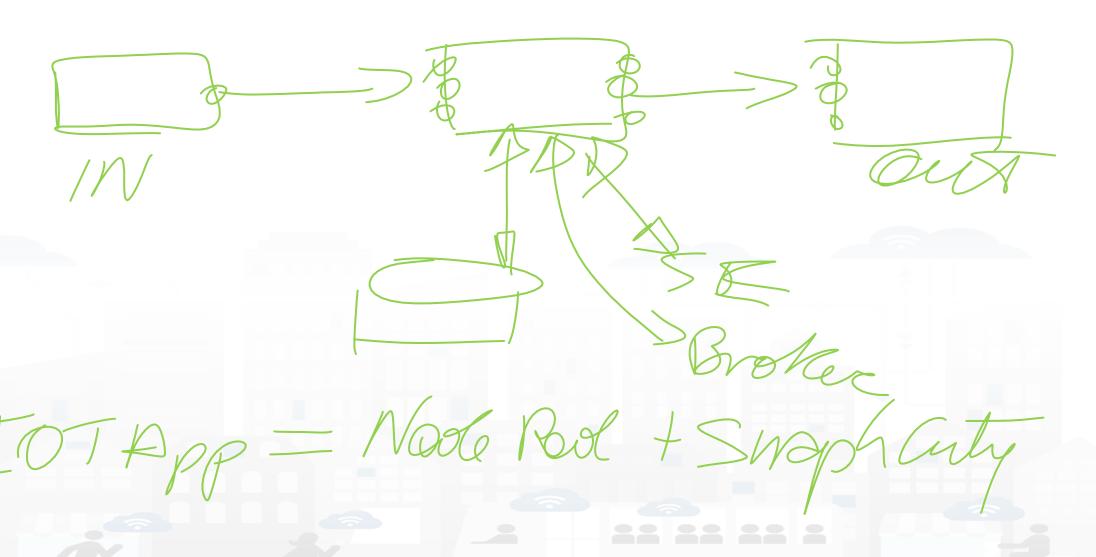
















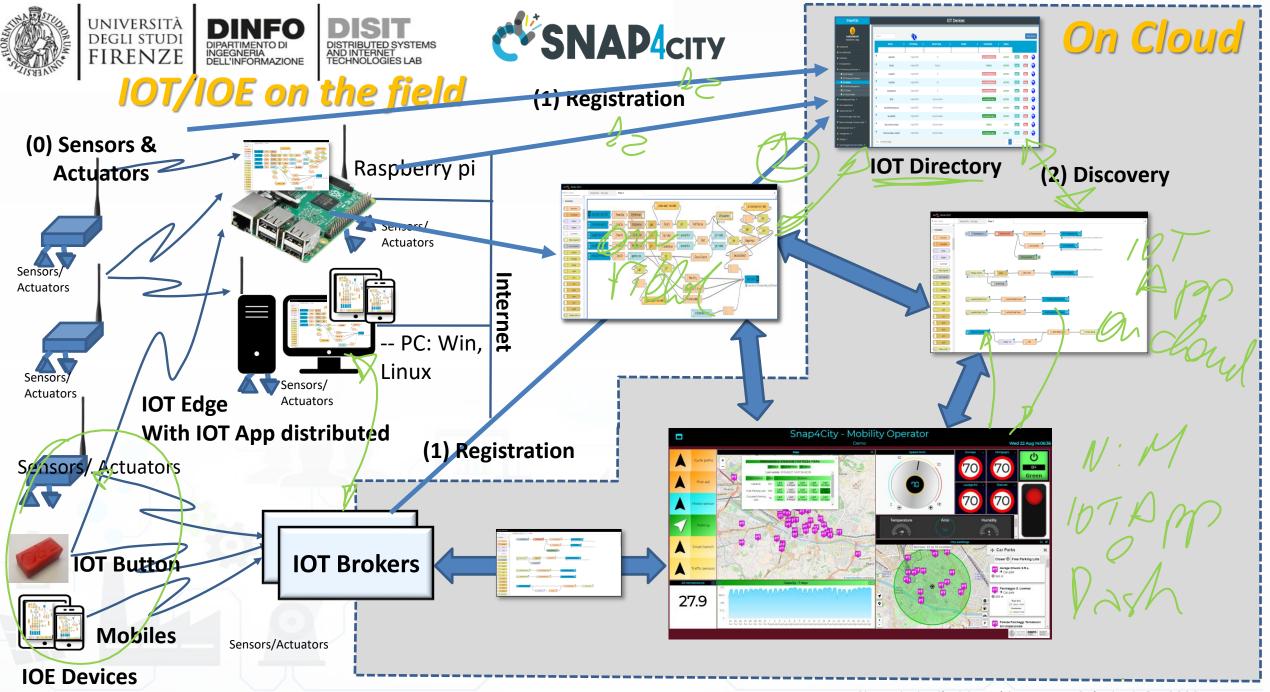




TOP

# 10T Directory





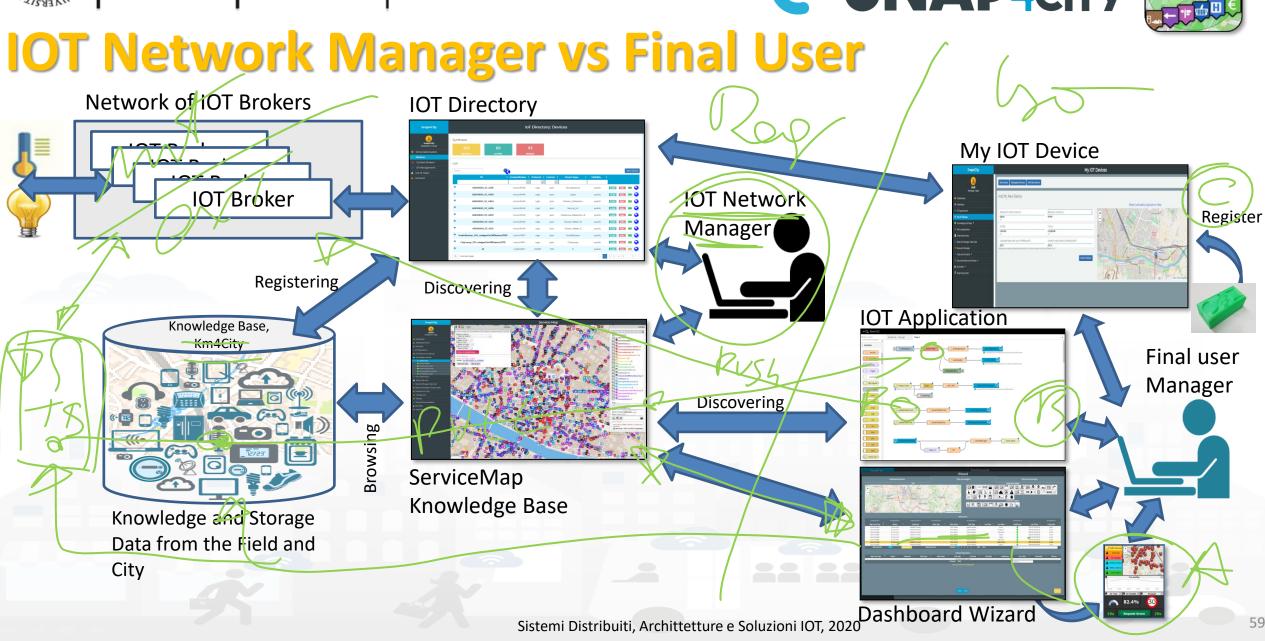
















**Main Features of the IOT Directory** 

- Registers IOT Brokers
  - Different kind of Brokers, different kinds of authentications and protocols
  - Registered IOT Orion Brokers can be queried for collecting their managed devices, so that those IOT Devices are registered
- Registers IOT Devices: singularly or at groups (in Bulk)
  - Registration can be custom or based on IOT Device Model
  - IOT Edge are registered as special IOT Devices
  - Registered IOT Devices are saved into local Data base, and Knowledge Base
- Provides support for security aspects:
  - Generation of Certificates, Keys, etc.
  - Collection of keys when IOT devices are on some IOT Gateway or Second Level IOT Broker.
- Manages Ownership and Delegation for
  - IOT brokers, IOT devices, IOT Device Values











### **IOT Directory Features vs Users Roles**

Entities	what	By using	Manager	AreaManager	ToolAdmin/RootAdmin
IOT Sensor/Actuator	Browse, use	Several Tools	X	X	X
	Delegate	IOT Directory	( x	X	X
	Discovery	KB, API, MicroServices	X	X	X
IOT Devices	Browse, use	Several Tools	Χ	X	X
	Add/change/Delete	IOT Directory, API,	X	X	X
	Add in Bulk	IOT Directory, API,			X
	Delegate	IOT Directory	Χ	X	X
	Discovery	KB, API, MicroServices (MS)	X	X	X
IOT Device Model	use	IOT Directory	X	X	X
	create	IOT Directory		X	X
IOT Broker	Browse, use	IOT Directory	use	Browse, use	X
	Add/change/Delete	IOT Directory	tiel	Divelar	Of X
	Delegate	IOT Directory	ule		X
	Periodic Update	IOT Directory Long	Pervo	es	X





### **Privacy vs IOT Directory features**

- In IOT Directory of Snap4City:
  - Each Sensor Value, IOT Device, IOT broker can be private or public
  - Private Entities
    - Are accessible only for the Owner in edit/change/delete
    - can be delegated in access to: single user, group, or to organizations

Nosa Parato

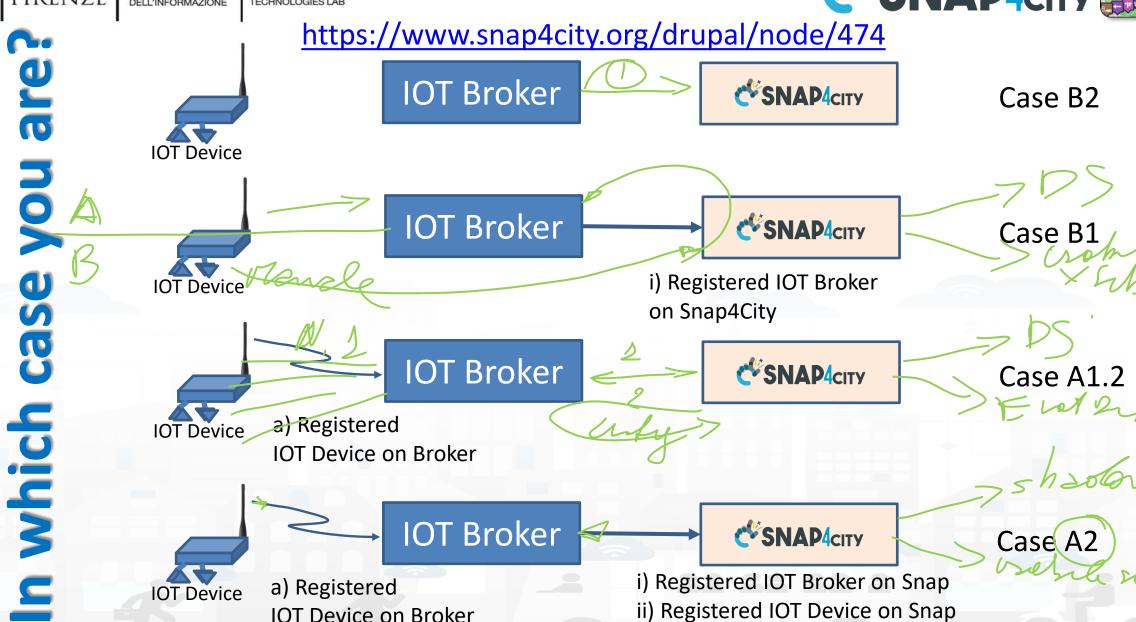






**IOT Device on Broker** 









### **How to setup and IOT Data Stream**

#### Managers/AreaManagers:

- 1. Register the IOT Broker you want to use.
  - If you do not have one, you can ask one to Snap4City
- 2. Register the IOT Device you want to use.
  - If it is only one Device to reg, you can do it manually,
  - if they are many, we suggest you to create an IOT Device Model, then register the device (only AreaManagers)
- 3. Use IT

#### **Administrators:**

- Register the IOT Broker you want to use, or use one already registered.
  - If the IOT Orion Broker has IOT Devices registered in you can use the procedure for automated registration (from your Broker to the IOT Directory and KB), with rule for transformation, etc.
  - If not see points 2 and/or 3
- 2. Register a single IOT Device manually
- 3. Register a group of IOT Devices
  - create a IOT Device Model
- Create a CVS file for Registering devices in Bulk
- 4. Use IT

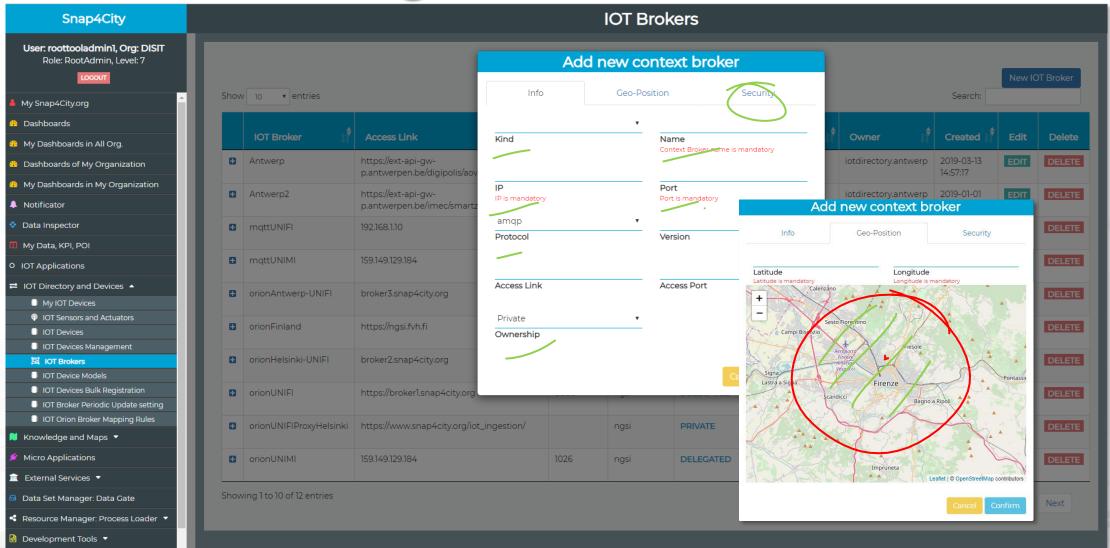








### Register IOT Broker













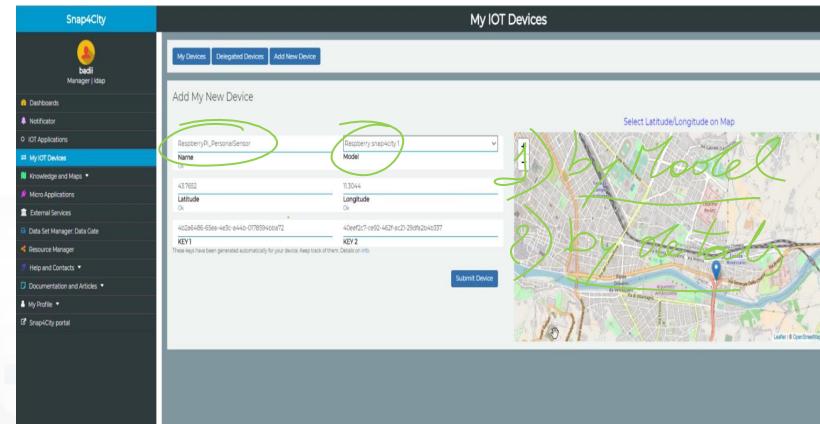
### **Add IOT/IOE Devices**

Just Buy an IOT Device and register: SigFOX, MQTT, FiWare, ...

- Attach them by
  - Models
- A range of protocols, formats, approaches

#### Create your own devices:

- Arduino,
- Raspberry,
- Android,
- LoraWAN + Arduino,
- etc.



Secure Communication: HTTPS, TLS (K1, K2), Certificates





#### DISTRIBUTED SYSTEMS AND INTERNET TECHNOLOGIES LAB

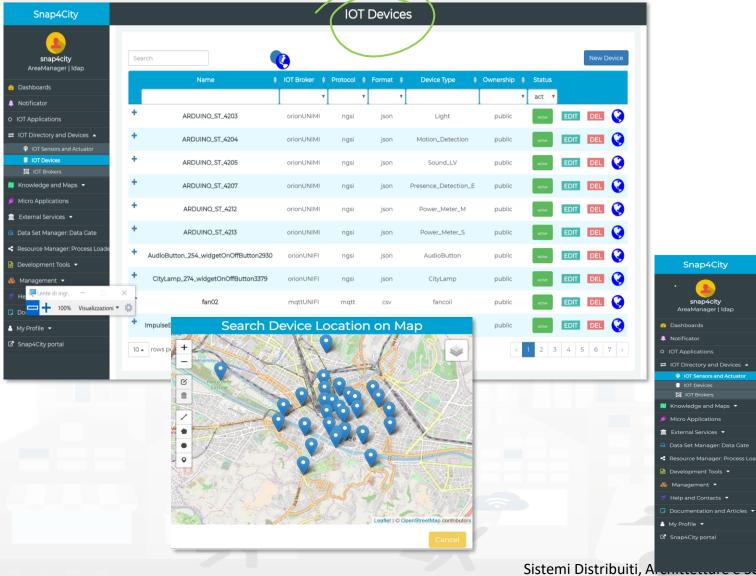




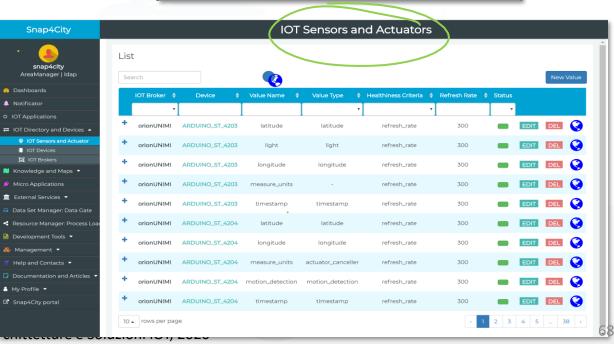
**IOT Directory** 

Snap4City

snap4city









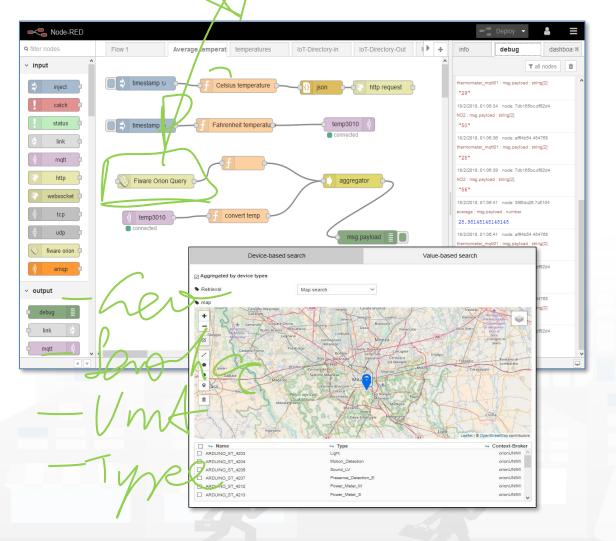


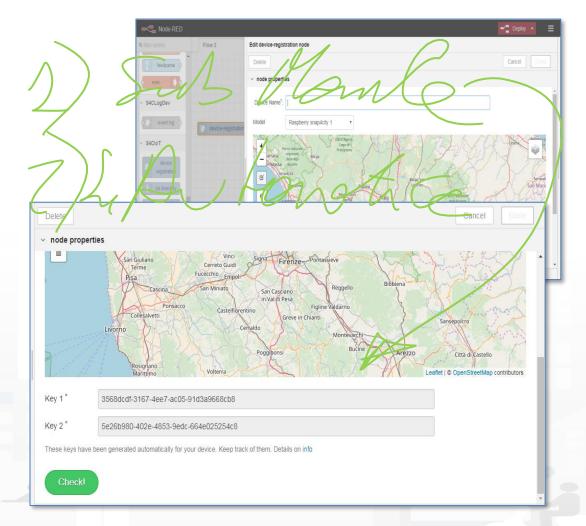






# DISIT DISTRIBUTED SYSTEMS AND INTERNET TECHNOLOGIES LAB CSNAP4CITY FOT Application Development









### **Activities for IOT data ingestion**

- Registration of
  - an IOT Device
  - a Set of IOT Devices with the same model: loading in Bulk
- The registration implies the automated production of the model into the Knowledge Base, which implies:
  - Activation of the DataShadow memory for historical data access
  - Activation of Discovery mechanisms
  - Activation of Dashboard Wizard





### **Further readings**

- HOW TO: add a device to the Snap4City Platform
- HOW TO: add data sources to the Snap4City Platform
- HOW TO: add IOT Device data source from external broker to the platform.
- TC9.13: How to upload a local file into your IOT Application
- TC9.2. Managing heterogeneous File Ingestion, protocols, formats via IOT applications, and open standards
- TC2.25. Registering external MicroService calling RestCall services, using it on IOT applications





### **IOT Devices Registration (self training)**

- IOT device registration can be performed by all kind of users.
- Higher level users can register large sets of IOT devices, reg. in Bulk
- Suggested training:
  - HOW TO: add a device to the Snap4City Platform
  - Snap4City IOT Devices Registration
  - TC2.15 IOT device registration
  - TC2.11 Search on IOT Directory for Devices and Sensors, IOT Device
     Registration
  - TC2.30 Bulk Load for IoT Devices Registration
  - TC10.9 IOT Directory and Multiple Brokers











### Fi-Ware vs Snap4City









#### SMART CITIES REFERENCE ARCHITECTURE

- Is open to the Development of Applications leaving large space to developers
- Is cantered on the Orion Broker that result central in the architecture: any Broker or data source is sending data to Orion
- Security level is not clear, partially demanded to developers
- Visual Flexible IOT processing is not clearly provided
- Limited API for IOT data access
- Knowage BI presents several limitations in showing Smart City Data
- Market place on Open Data
- Support of Developers via Fi-Ware
- Deployed as VM and Dockers
- open source, not the application parts

• Is open to the Development of Applications leaving large space and providing a large set of ready to use applicative tools and solutions to build their solutions on top or aside.

Is fully distributed, **any kind of data source** can be ingested, automatically.

- Orion Broker is only one of the Brokers that can be used.
   It can be also protected by Snap4City tech, with Mutual Authentication
- Visual Flexible IOT processing is provided as Node-RED and Snap4City MicroServices suites
- Advanced Smart City API are provided on top of Knowledge Base
- Dashboard Builder has been designed for Smart City Data and automated dashboards' production
- Market Place on Open Data, tools, processes, experiences
- Full Support for Living Lab of the city, coworking, tutorials
- Deployed as VM and Dockers
- 100% open Source

eg 167 App

or or ora









- Snap4City is an official Fi-Ware Solution via
  - NGSI V1, V2 The IOT Orion Broker
  - IOT Orion Broker can connect JSON, MQTT, Lightweight M2M, LoraWAN, OPC, SigFOX, etc. see Fi-Ware Https://www.fiware.org
- Snap4City is compatible with all the above protocols
  - via IOT Orion Broker,
  - via direct connection on ETL processes on their corresponding IOT brokers, and/or
  - via IOT Applications.
- Snap4City is also compatible with many other protocols, see the table reported in page: <a href="https://www.snap4city.org/65">https://www.snap4city.org/65</a>





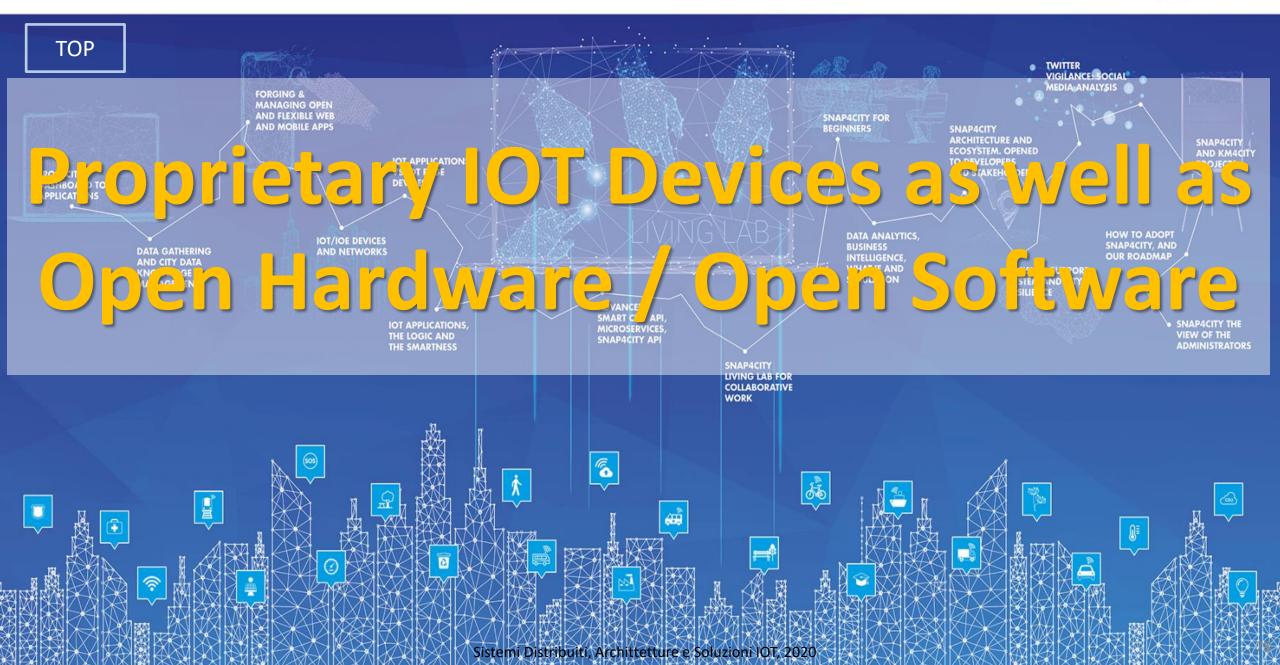
- In Snap4City you can chose to connect your devices at Snap4City Platform in different manners:
  - (a) directly to Snap4City, on App →
  - (b) via an IOT Orion Broker (external IOT Broker or those provided by Snap4City), or
  - (c) via any third party IOT Brokers in any protocol you have.

#### Snap4City has

- Improved IOT Orion Broker with the so called Orion Broker Filter (Orion Broker Filter, NGSI Security Wrapper) which is a secure wrapper for NGSI V1 and V2 protocol for enforcing Mutual Authentication, Security, roles, etc.
- Produced open hardware and open software NGSI Compliant: as
  - IOT Devices with mutual authentication and security based for NGSI on: Android, Arduino and ESP32, IOT Button, etc.
  - IOT Edge devices with mutual authentication and security based for NGSI on: Raspberry PI, Windows, Linux.

#### **SCALABLE SMART ANALYTIC APPLICATION BUILDER FOR SENTIENT CITIES**













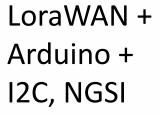








#### **IOT Devices**



Arduino, Wi-Fi, NGSI Snap4All **IOT Button** ESP, NGSI, Wi-FI, BT



Sensors/ **Actuators** 

Snap4All PAX Counter LoraWAN WIFI, NGSI, GPS





## **IOT Edge Devices**

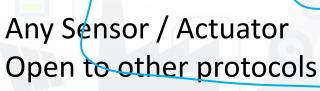
IOT Edge NodeRED: Raspberry Pi, NGSI, WiFi, RJ45,..

IOT Edge NodeRED: Android, LINUX, Windows, ...

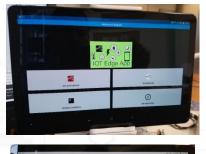
LoraWan Gateway: IOT Edge, NGSI, WIFI, RJ45, GPS

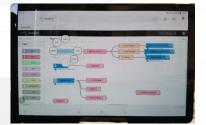

















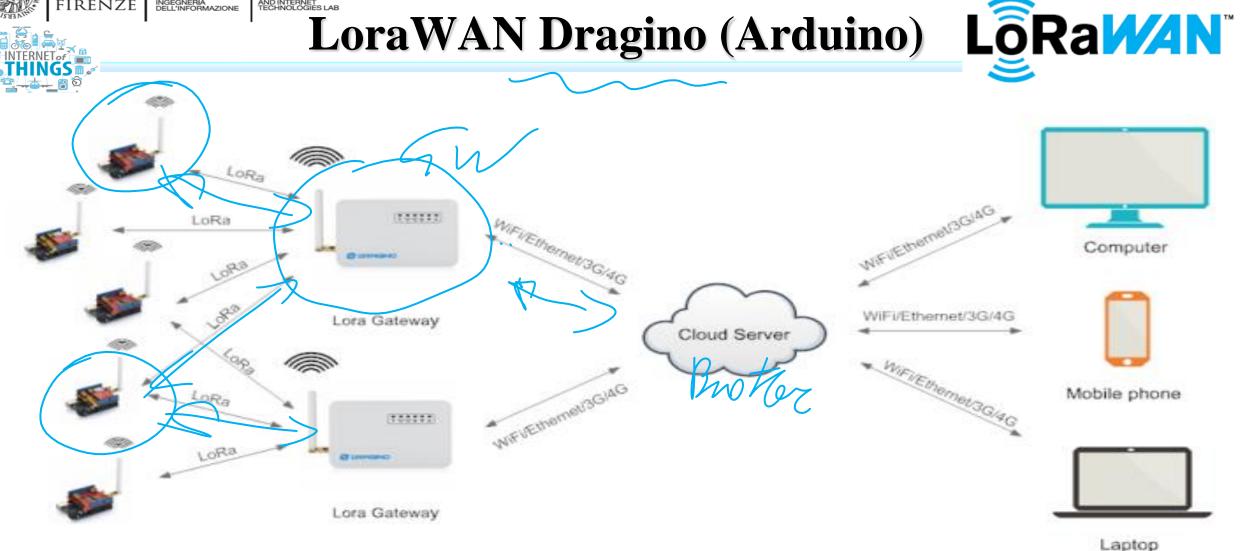
LoraWAN Dragino



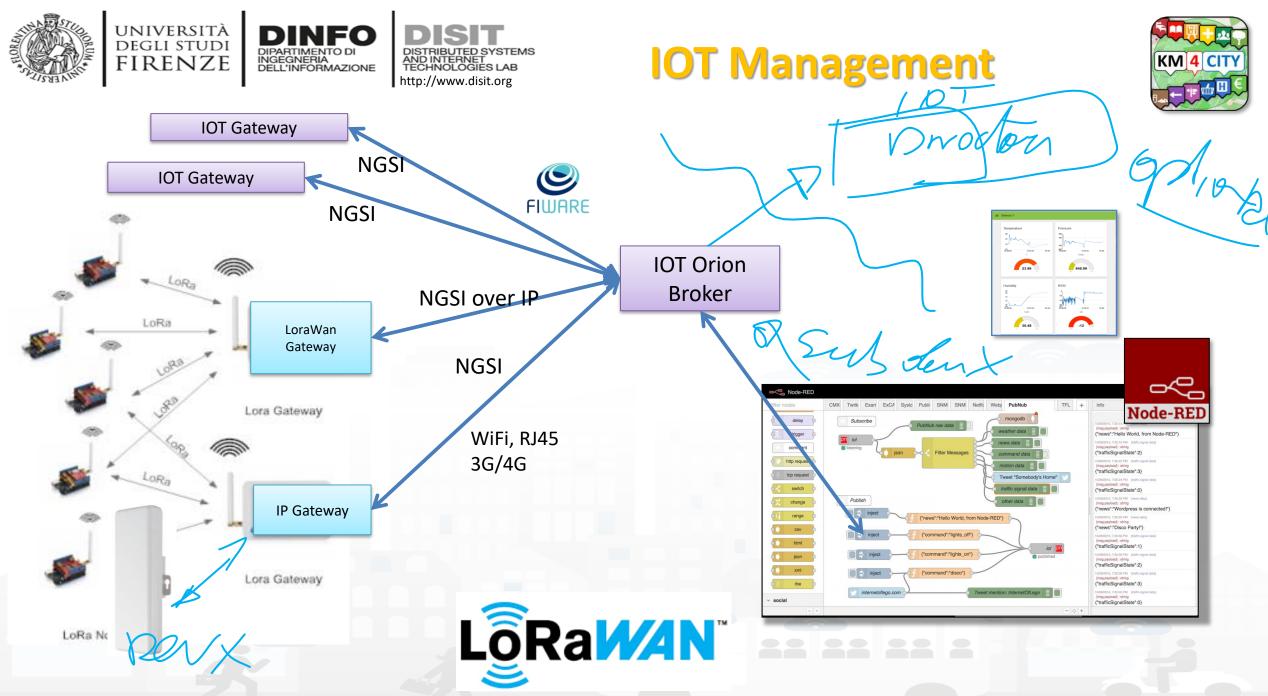




LoRa Node



Sistemi Distribuiti, Univ. Firenze, Paolo Nesi 2017-2018










#### Dragino.....



### Piattaforma di sviluppo per LoraWan











#### SigFOX Server Side

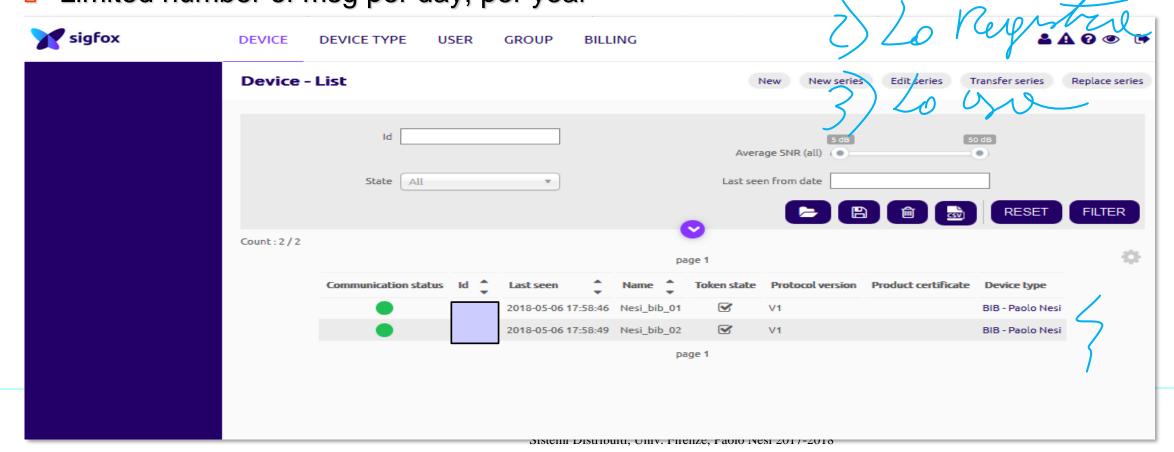


Proprietary Protocol

their devices

Final users, consumers may buy SigFox devices and subscribe to network to register

Limited number of msg per day, per year



- L								Frame re	ception time	*		1
SAFIOREN				p	Base station reception attributes							
W	Time	Delay (s)	Header	Data / Decoding	Location		RSSI (dBm)	SNR (dB)	Freq (MHz)	Frames	Callbacks	SigFOX
- 😓		Demy (2)		Data, Decoung	Locacion	28A8	-122.00	29.40	868.1491	3/3		2181 011
	2018-05-06 18:03:27	< 1	0000 ack required	24	<b>\$</b>	2896	-136.00	15.60	868.1420	3/3	<b>©</b> •	
						25F2	-119.00	32.03	868.1373	3/3		
	2018-05-06 18:03:25	< 1	0010	09dd0b4F0b040103 Temp: 26.0 °C VDD idle: 3.037 V VDD bb: 2.895 V RSSI: -97.0	<b>\$</b>	25F2	-120.00	31.57	868.1187	1/3		sigfox
						28A8	-122.00	29.05	868.1185	1/3	•	X SIUI OX
						2627	-141.00	10.48	868.1173	1/3		
	2018-05-06 18:02:51	< 1	0000 ack required	24		28A8	-122.00	29.39	868.1357	3/3	<b>0</b> 0	
					<b>\$</b>	2896	-136.00	14.81	868.1347	3/3		
						2884	-134.00	17.36	868.1229	3/3		2018/05/06 06:40: User bytes: 7 Oob bytes: 56
	2018-05-06 18:02:23	<1	0010	09d30b4a0b0e0102 Temp: 27.0 °C VDD idle: 3.027 V VDD tx: 2.890 V RSSI: -98.0	φ	23DB	-110.00	41.00	868.1449	1/3	•	
						2896	-137.00	14.40	868.1442	1/3		
						2889	-137.00	13.67	868.1447	1/3		
	2018-05-06 18:01:48	< 1	0000 ack required	24	<b>\$</b>	23DB	-109.00	41.66	868.1553	1/3	<b>0 0</b>	
						2889	-136.00	15.06	868.1550	3/3		
						28C8	-139.00	11.81	868.1546	1/3		08:00 10:00 12:00 14:00 16:00
_											Time (H:m)	
	RECEIVED_MESSAGE_SNR											
Resolution 5 mins V											2018/05/06 07:45: <b>User signal</b> : 41.79 <b>Oob signal</b> : 41.31	
					(8p) 41					, [] , []		
					e SNR (					حب المال	י וול לאו	
					Averag		ון ו			ď		
					38	U						
					18:0	00 20:00	22:00	06 May	02:00	04:00	0 06:00 Time (H:m)	











## **IOT Dev Management: activities**

- IOT Devices can be open or proprietary
- IOT Devices: a large range of protocols, formats and kind
  - IOT Devices (single or in bulk) are registered on IOT Directory and thus according to Knowledge base are registered to be used in IOT Applications, Dashboards, etc. with Shadow values, etc.
  - IOT Models are saved on IOT Directory for shortening the registration process
  - IOT Device healthiness is monitored automatically
- IOT Devices can be public or private
  - Full support of Proprietary protocols and devices
  - Providing Open Hardware and Open Software IOT Devices/IOT Edge: NGSI fully secure
- IOT Edge are devices with some computing capability, realized by using: Raspberry, Android, Linux, Windows, etc.
  - Release as: OS images on SD, APK for Android, Virtual Machine, Docker Container, etc.
- IOT Devices are connected via Secure Encrypted Mutual Authenticated channel of communication






LoRaWAN<sup>™</sup>

### Lora IOT Device, Arduino

- Arduino Uno, Mega
- LoraWan Connection
- Any sensor, + I2C
- Fully Customizable
- Open Source
- NGSI or any other protocols
- Gateway: Dragino
















#### **IOT Device with Arduino**

- Arduino Uno
- Wi-Fi shield, standard
- Mutual Authentication with certificates, or K1,K2,sha
- Secure encrypted connection, NGSI
- Open Source
- Fully Customizable
  - Any sensor
  - NGSI or any other protocol

















## Snap4All IOT Button

- Multi Wi-Fi
- Ready to use BLE
- ESP based, cheap & easy
  - low/no energy consumption/standby
- Mutual Authentication with certificates, or K1,K2,sha
- secure encrypted connection, NGSI
- Open Source, Fully Customizable
- HW extensible to sensors



Squared Short **Squared Double Squared Long Round Short Round Double Round Long** 

https://www.snap4city.org/drupal/node/276 https://www.snap4city.org/drupal/node/297 help config











# CNR IBE AirQuino



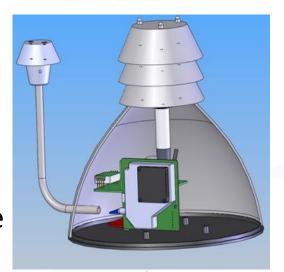






Consiglio Nazionale delle Ricerche

- CNR developed a circuit board "AirQuino", Arduino Shield compatible, integrated with low cost and high resolution sensors, dedicated to the monitoring of environmental parameters and air **quality** pollutants
  - Noise, Humidity, Temperature,
  - $-CO, CO_2, O_3, NO_2, CH_4),$
  - road pavement quality (accelerometer) and the indices of well-being (globethermometer to calculate the index of thermal comfort) in an urban environment.
- The board integrates a microprocessor unit that acquires all the sensors installed and analyses fast data from accelerometer and noise sensor.





1 - 100

https://www.snap4city.org/download/video/tn/ARQuino-CNR.pdf

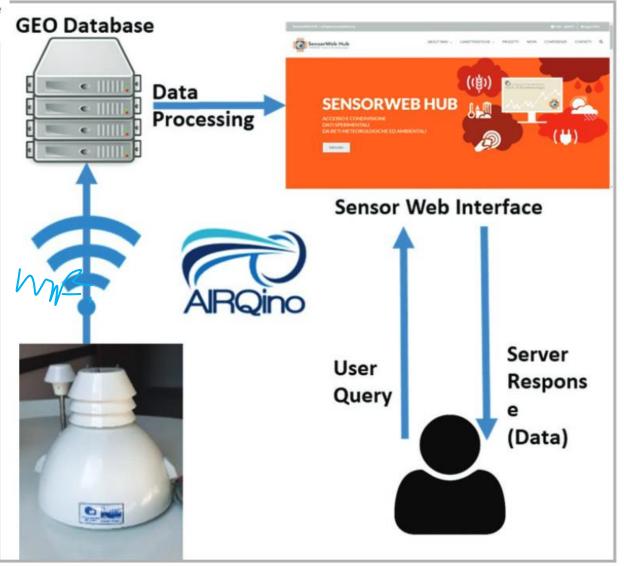
**Relative Umidity** 






















# Libelium Sensors









# Libelium













- PM10
- Temp
- Humidity
- Pm2.5
- NO
- NO2
- CO<sub>2</sub>
- Etc.





# IOT Gateway / IOT Edge













## LoraWan Gateway

- Raspberry Pi Based Lora Wan Gateway
- Physical UpLink as: Wi-Fi, RJ45
- Logical UpLink: LoraWAN TheThingsNetwork, NGSI V2 (mutual authenticated Snap4City)
- Powered 5V
- GeoLocated GPS Antenna
- IOT Edge Snap4City Included if needed















# 10T Edge Donce





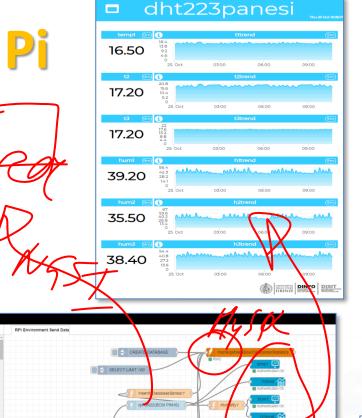
# SNAP4city KM4 CITY

### **IOT Edge on Raspberry Pi**

- Raspberry Pi
- Mutual Authentication with certificates
- Secure encrypted connection
- IOT Application inside
- Any sensor
- Any protocol from IOT devices
- NGSI or any other protocol
- Fully Customizable
- Local and Cloud Dashboard
- Special MicroServices









#### MicroServices:


- DHT
- ModBus
- any shield
- etc....














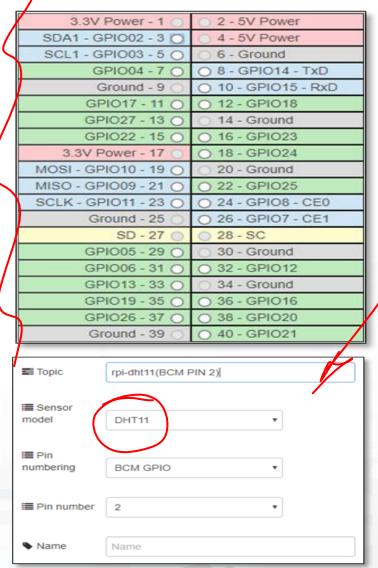


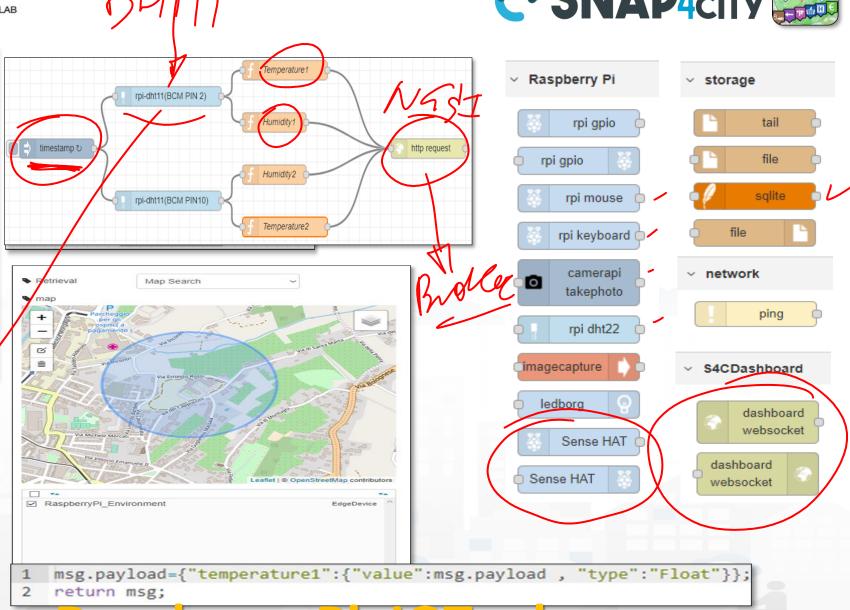




DISTRIBUTED SYSTEMS AND INTERNET TECHNOLOGIES LAB







Snap4City on Raspberry PillOT edge







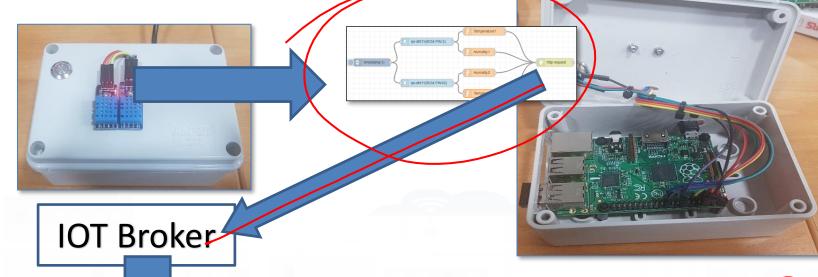


**IOT Edge Computing** 

#### **City user**

#### Would like to:

- Monitor and exploit temperature and humidity
- Manage sensors
- Perform edge computing
- Using these data for multiple applications



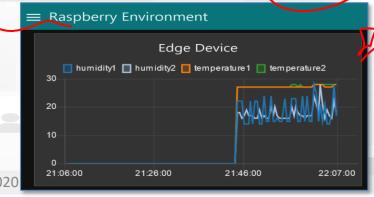


#### Steps:

- 1. Registering the device and sensors
- 2. Create flow on edge device using NodeRed with Snap4City, sending data to Broker

timestamp ರ

3. Use data from Broker on Snap4City IOT App



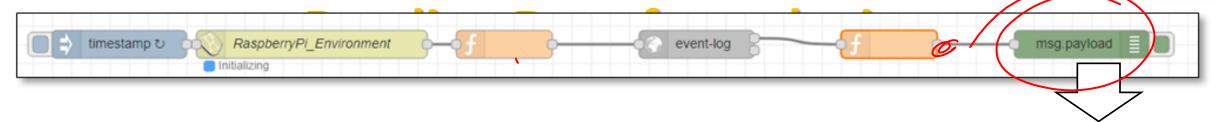
















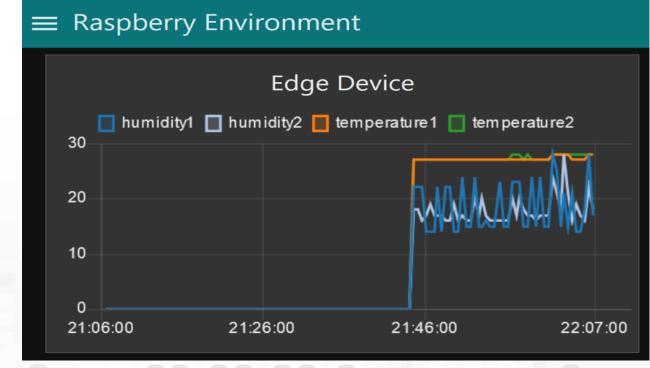












b ]











DINFO DISTRIBUTED SYSTEMS AND INTERNET SINGUISTING STRIBUTED SYSTEMS AND INTERNET SECHNOLOGIES LAB

LINIVERSITÀ DEGLI STUDI DISTRIBUTED SYSTEMS AND INTERNET SECHNOLOGIES LAB

LINIVERSITÀ DEGLI STUDI DISTRIBUTED SYSTEMS AND INTERNET SECHNOLOGIES LAB


LINIVERSITÀ DEGLI STUDI DISTRIBUTED SYSTEMS AND INTERNET SECHNOLOGIES LAB

LINIVERSITÀ DEGLI STUDI DISTRIBUTED SYSTEMS AND INTERNET SECHNOLOGIES LAB

LINIVERSITÀ DISTRIBUTE SECHNOLOGIES LAB

LINIVE SECHNOL















## IOT Edge on Mobiles

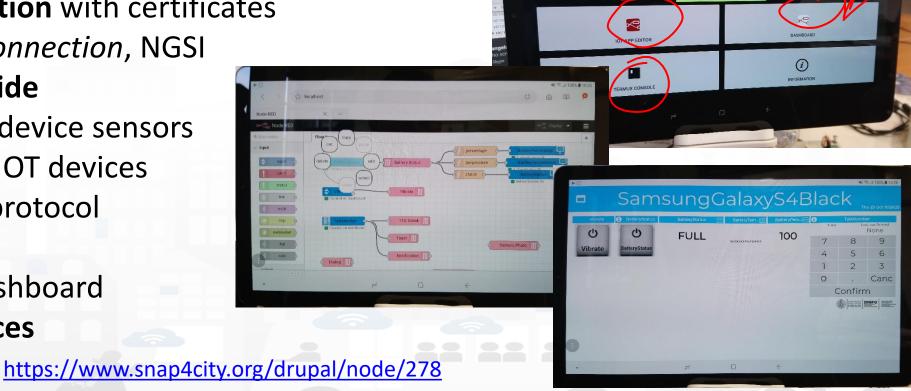






**IOT Edge Snap4All App for Android** 

- **Android**, any version, App from: https://www.snap4city.org/download/video/Snap 4All.apk
- Mutual Authentication with certificates
- Secure encrypted connection, NGSI
- **IOT Application inside**
- **Any sensor** + Local device sensors
- Any protocol from IOT devices
- **NGSI** or any other protocol
- **Fully Customizable**
- Local and Cloud Dashboard
- **Special MicroServices**











#### **IOT Edge Snap4All App for Android**

mqtt

Dialog |||



termux-dialog



### MicroServices: - Snap4City

Camera Photo

- Termux Snap4City specific
- etc.



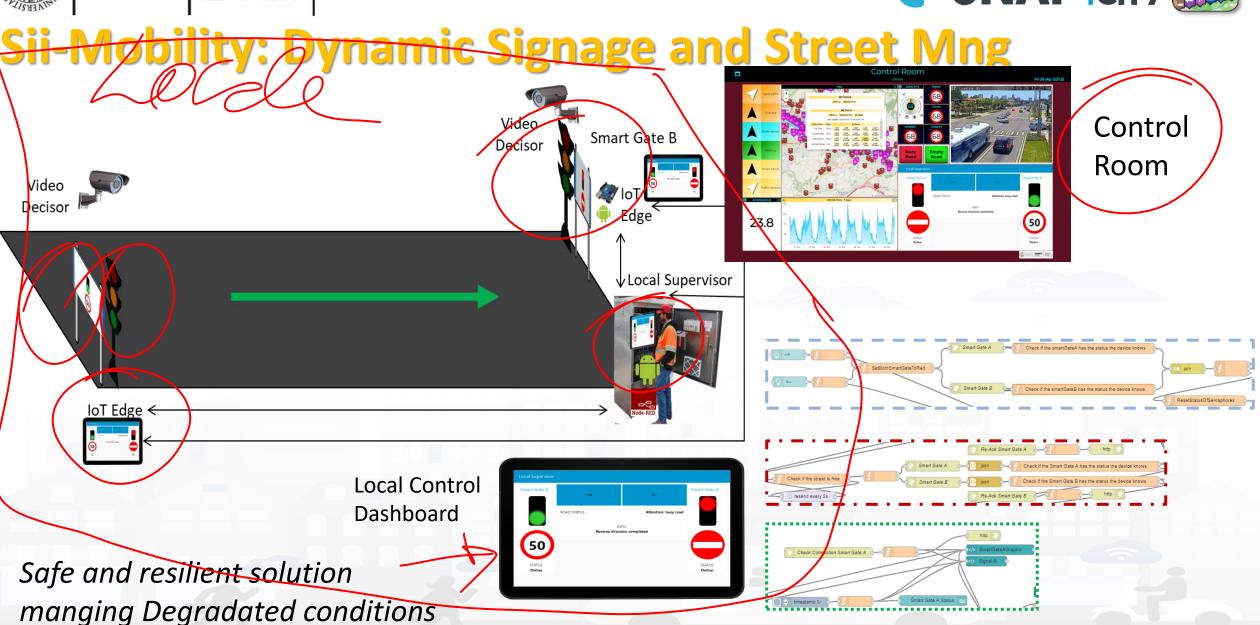
Notification | |









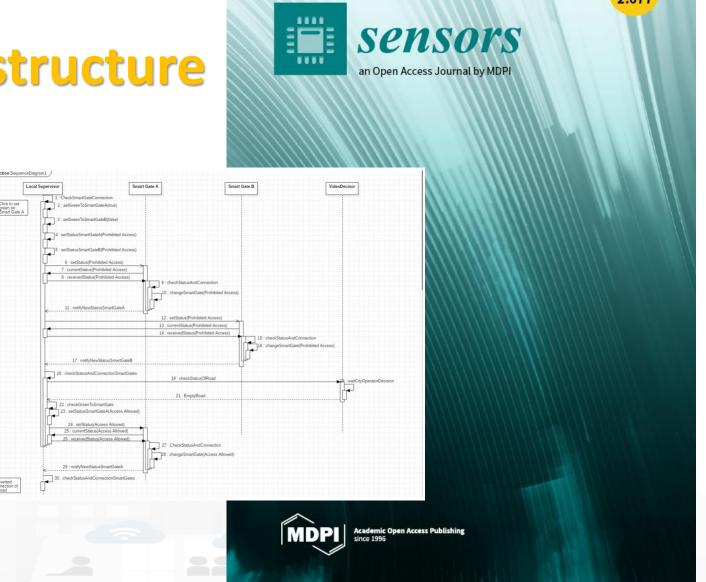




## **IOT for Mobility Infrastructure**

C. Badii, P. Bellini, A. Difino,
 P. Nesi, "Sii-Mobility: an IOT/IOE architecture to enhance smart city services of mobility and transportation",
 Sensors, MDPI, 2019

https://www.mdpi.com/14
 24-8220/19/1/1/pdf







## **IOT Tracking Devices**









#### **PaxCounter devices**

- Fixed PaxCounter LoraWan
  - Based on Wi-Fi- Bluetooth
- Mobile PaxCounter LoraWan
  - Based on Wi-Fi- Bluetooth
  - Fixed
    PaxCounter(LoraWan+Wifiout)
    - Based on Wi-Fi- Bluetooth

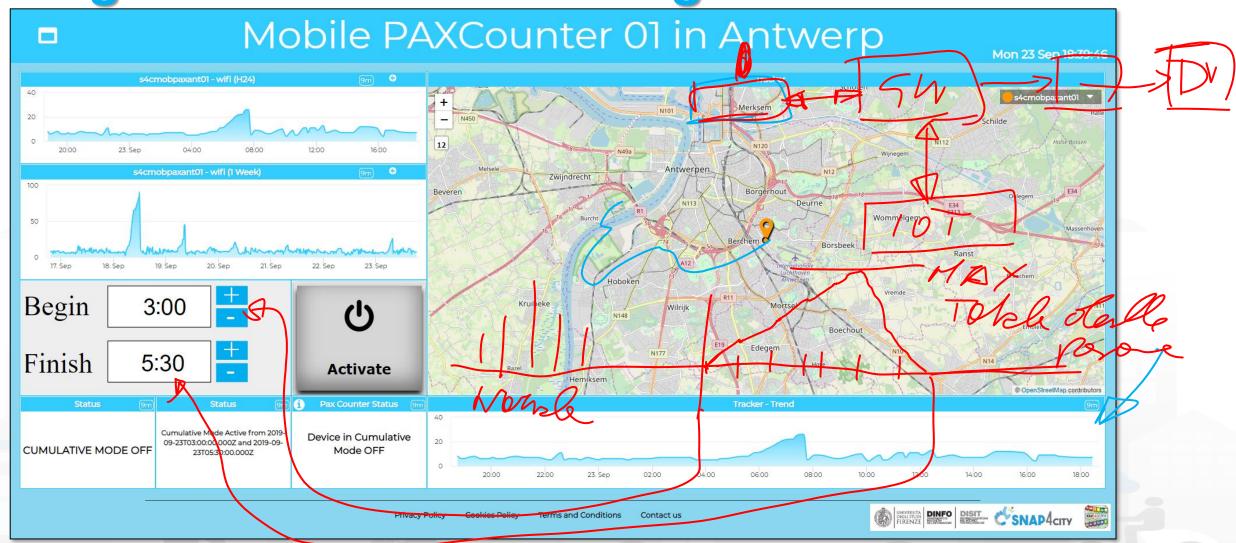
https://www.snap4city.org/drupal/node/456







### **Programmable PAX counting**



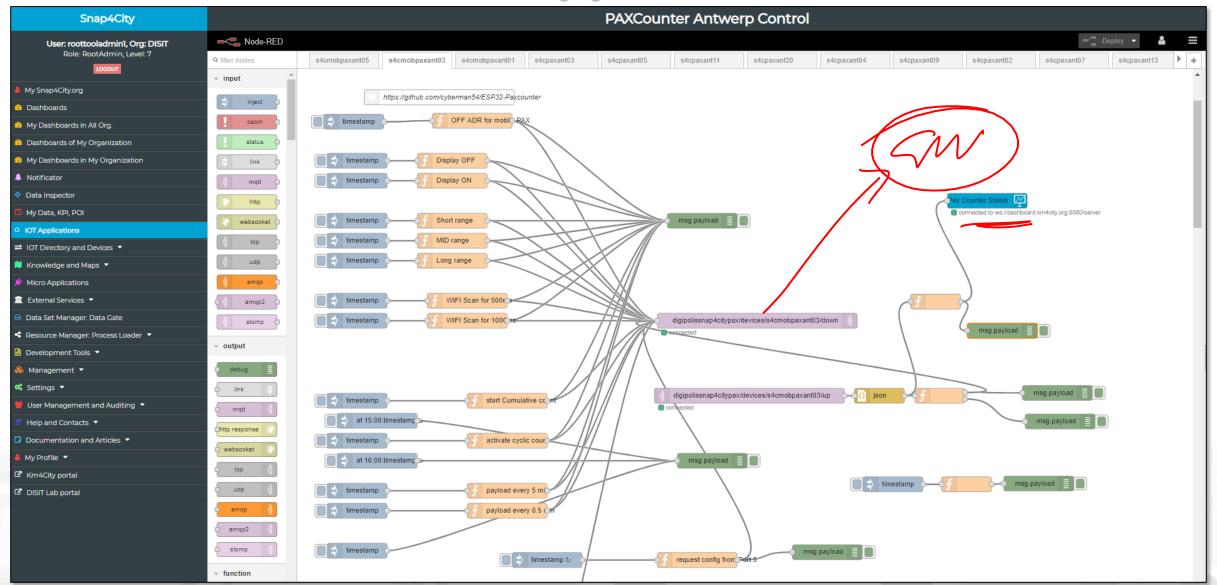


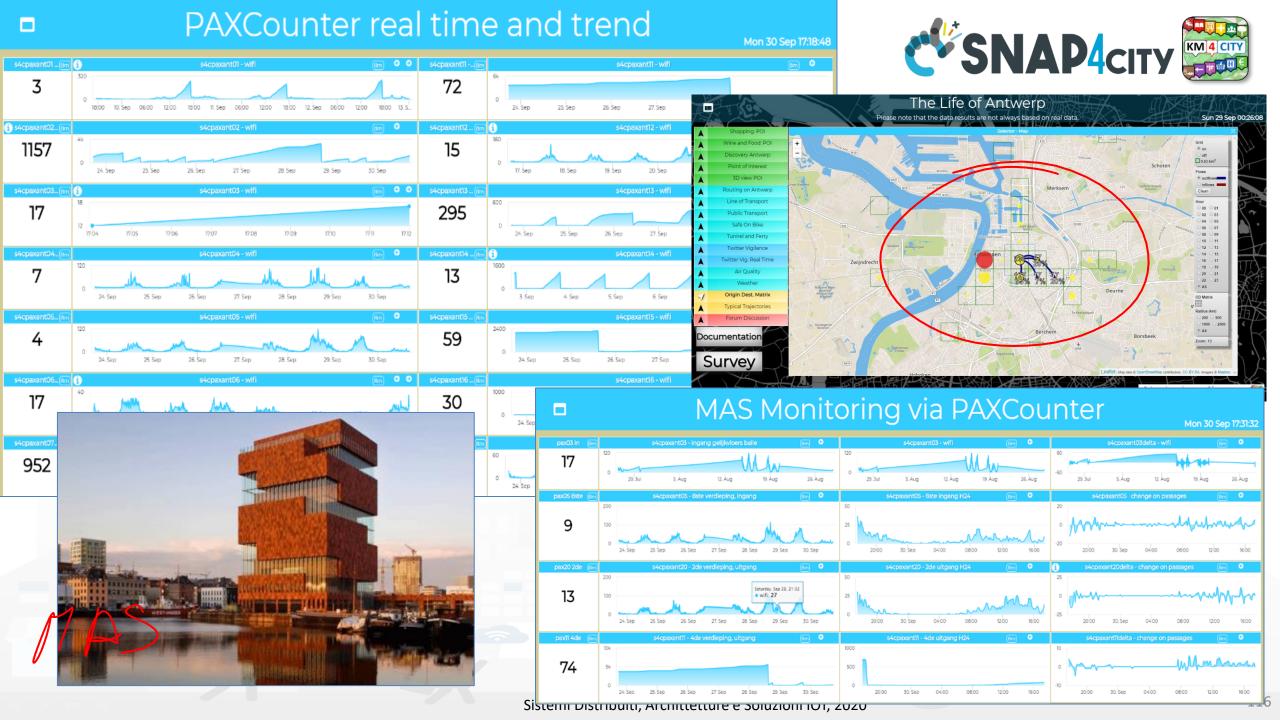






### lot app behind









DISTRIBUTED SYSTEMS AND INTERNET TECHNOLOGIES LAB





# IOE – Vehicle Monitoring



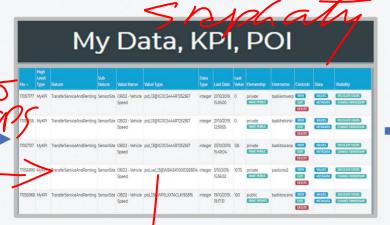




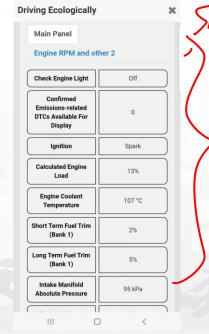


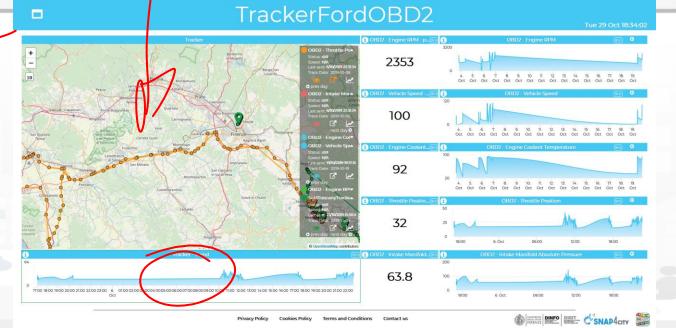


	•		
	_	0	10
K	<b>T</b>		













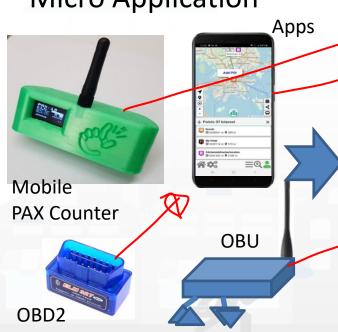


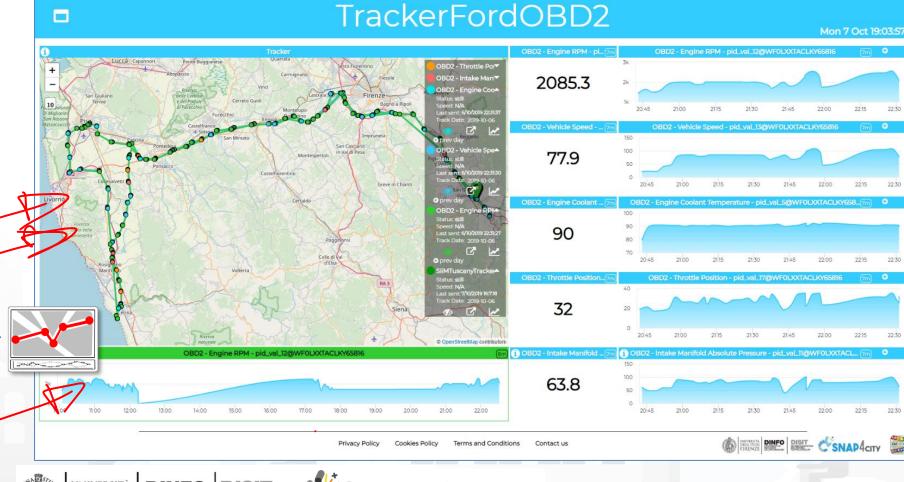


## MyKPI: Tracking of Devices and Mobiles • Real Time Trajectories for

- - Mobile Phone
  - Moving IOT Devices
  - **OBU**, Vehicular Kits
  - Multiple tracks
  - Day by day

Micro Application

















### Capabilities

- Creating IOT Applications for:
  - Controlling industrial/local processes locally and globally
  - Exploiting IOT Edge for local IOT Applications
    - Local smartness, limited computational capabilities, limited dashboarding
    - Resilience wrt lack of power and connectivity: autonomous
  - Sending data on Cloud via secure connection and for:
    - business intelligence, data analytics, machine learning
    - Global scale and local scale analytics
    - Dashboarding at global scale
    - remote control and actions on industrial processes
    - Logging of the activities



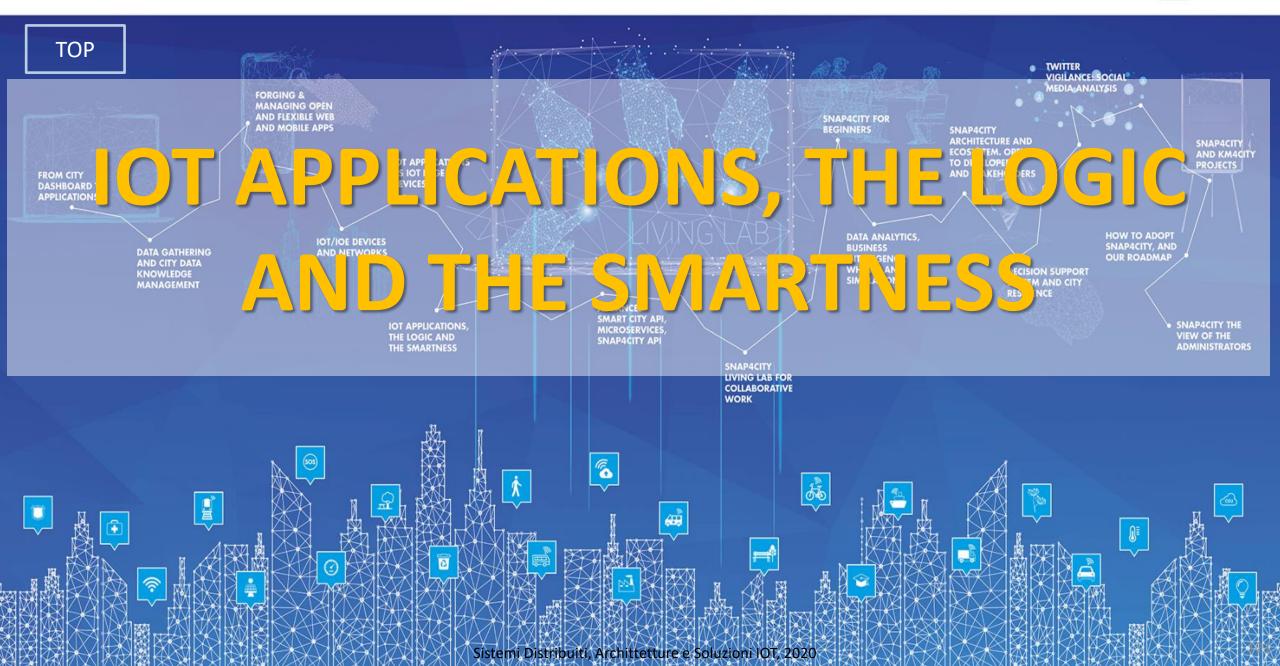


### **IOT Devices and IOT Edge (Self Training)**

- A large range of Devices can be used on Snap4City:
  - Proprietary or Open HW/SW.
  - Devices of/for makers on which we provide Open source code
- Documentation and instructions:
  - TC9.4 IOT application exploiting Edge computing with Raspberry
  - TC9.7 Connection from LoraWan Dragino/arduino to Orion broker
  - Snap4City: Arduino & ESP8266 IOT Device NGSI
  - Snap4City IOT Devices Registration
  - Snap4All IOT Button: based on ESP32, NGSI compliant secure connection
  - IDE Setup for Snap4All IOT Button, and source code
  - Registering IOT Edge: example of Raspberry Pi, total security
  - Creating: IOT Device, Raspberry Pi based, totally compliant with Snap4City

#### **SCALABLE SMART ANALYTIC APPLICATION BUILDER FOR SENTIENT CITIES**













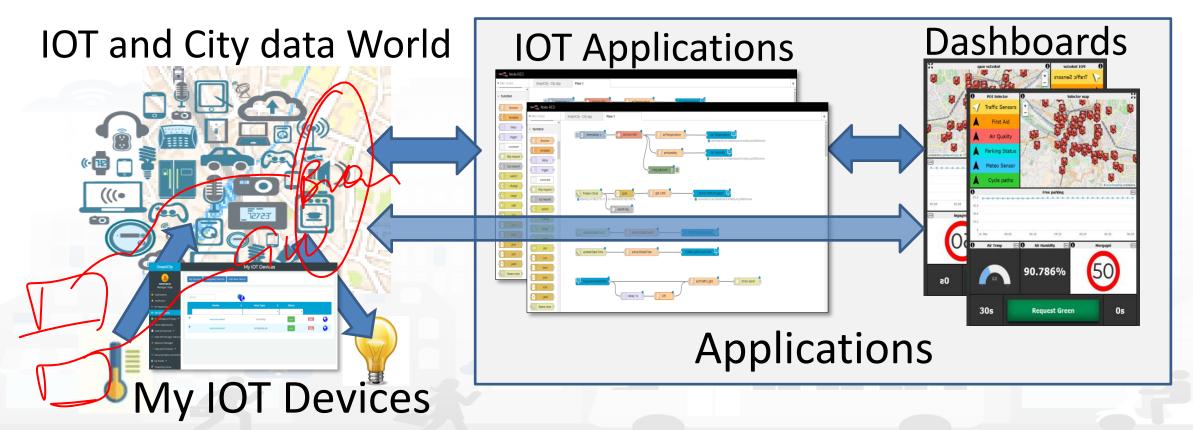


### Dashboard with intelligence App

Dashboards with IOT Applications for enforcing smart and

intelligence into them

**Dashboard-IOT App** 



OT Discovering



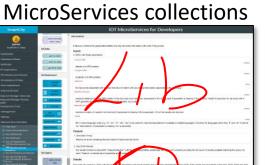


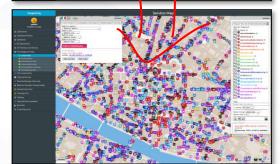


Generating IOT App

With Dashboard

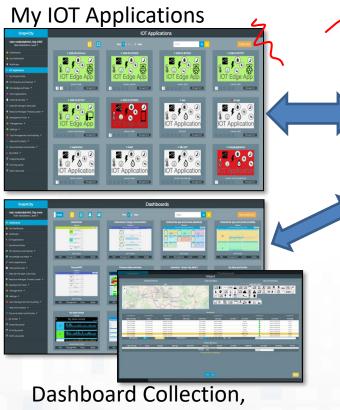
**IOT Applications Development** 





ServiceMap Discovery



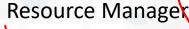


**Editor and Wizard** 



Sharing/saving<sup>2</sup> **IOT App** 







#### Snap4City

#### **IOT Applications**

#### User: roottooladmin1, Org: DISIT Role: RootAdmin, Level: 7

- Oashboards
- My Dashboards
- Notificator
- IOT Applications
- My Personal Data
- ☐ IOT Directory and Devices ▼
- Knowledge and Maps ▼
- Micro Applications
- External Services
- Data Set Manager: Data Gate
- Resource Manager: Process Loader
- Management ▼
- **©** Settings ▼
- User Management and Auditing
- 🍠 Help and Contacts 🔻
- Documentation and Articles
- My Profile ▼
- ☑ Snap4City portal
- ☑ Km4City portal
- ☑ DISIT Lab portal





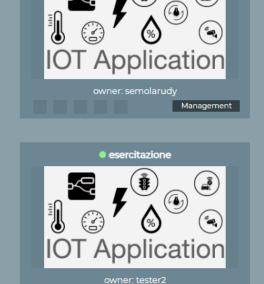




Prev 1 2 3 ... 9 Next

**2018-09-21T03:19** 





Management

Bib APP

Filter



Q





Management

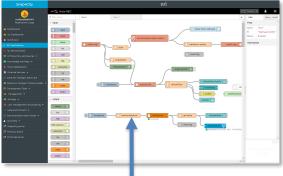












- EDIT IOT APP
- IOT Application

  owner: badii

  VIEW

  EDIT

  Application

  Fried Robert

  Fr

Localhost

### **IOT Applications**

- Basic / Advanced
- On IOT Edge Raspberry
- On IOT Edge Android
- On IOT Edge Win/Linux









Ownership

**IoT Application Management** 

Control

2/11/2019, 5:29:59 PM

Update

pΊ

Basic

### **IOT Application Management**

- Properties
  - Name, Type, Creation date
- Control
  - Restart
  - Delete



- Change of ownership
  - Toward another Snap4City User

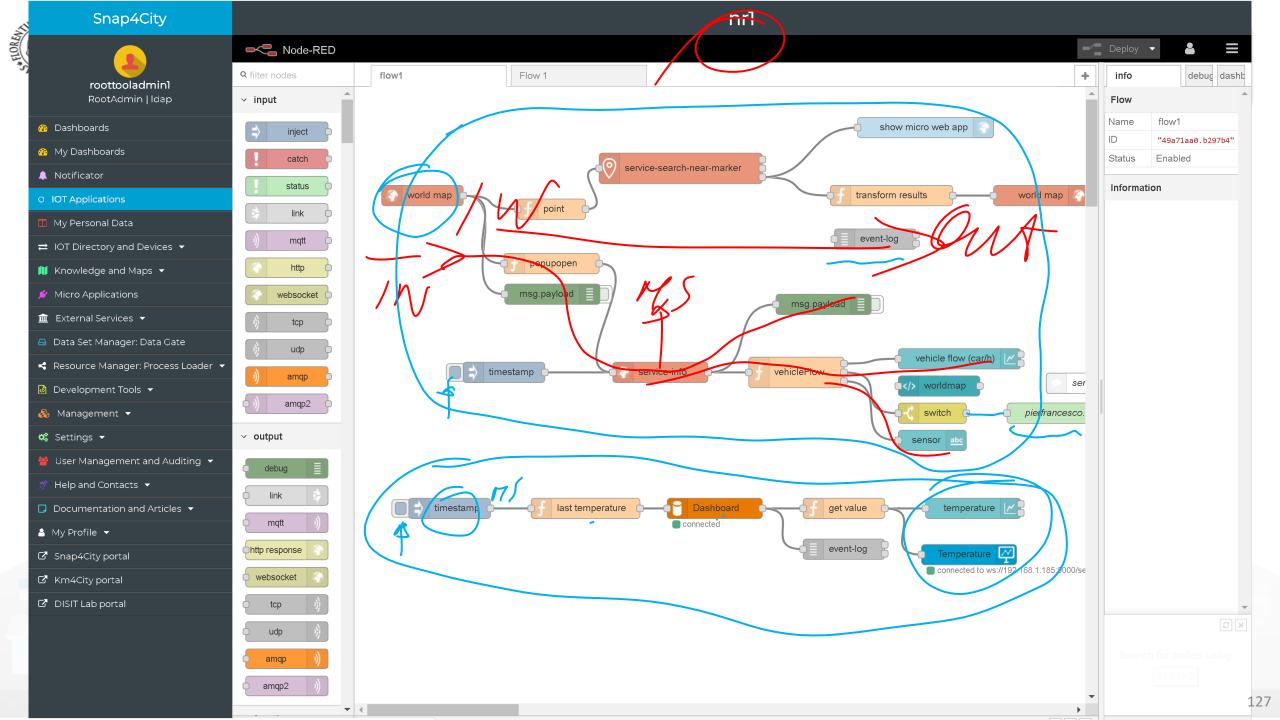


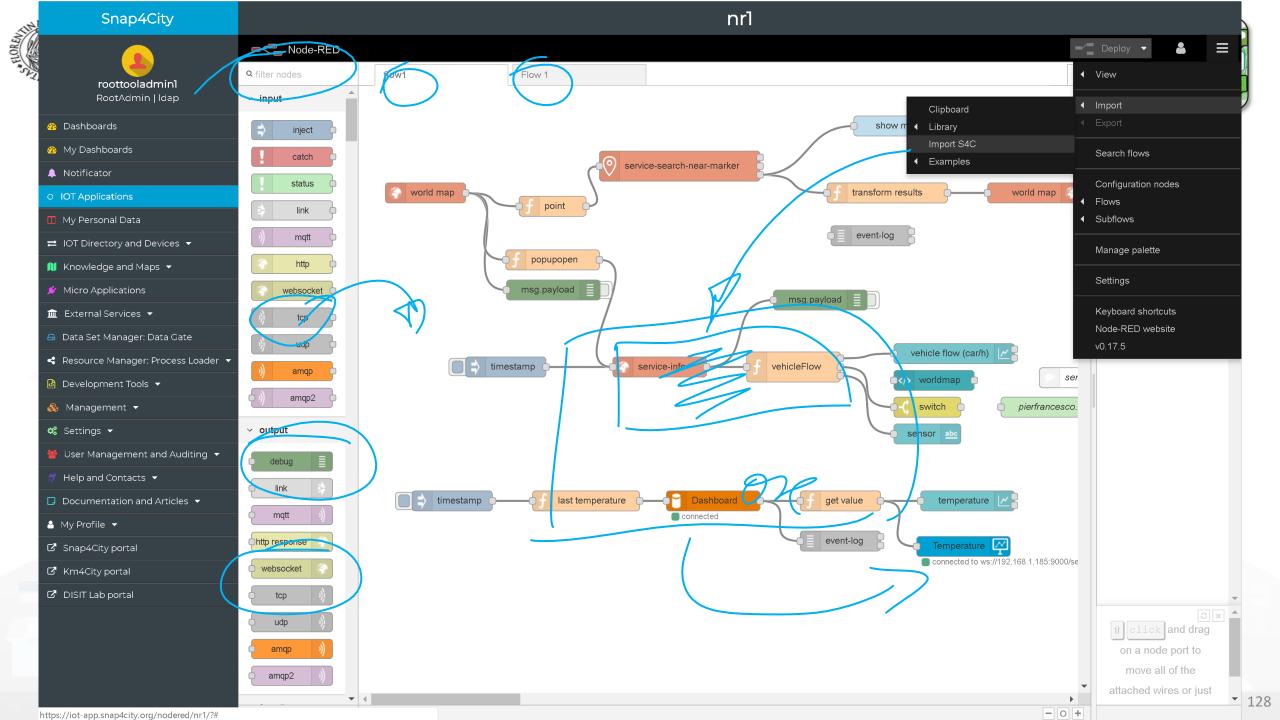
**Properties** 

Application name:

Application type:

Created:











### **IOT Application Editor: NODE-RED**



- In the IOT Application of Snap4City, it is possible to:
  - Create multiple concurrent Flows for each IOT Application
  - Execute flow that process data as: Event Driven, Batch (periodic or not)
  - Load other libraries of MicroServices/Nodes/Blocks
    - The loading is allowed only for Administrators for security reasons
  - Save/load, share, Flows, and applications with other users via the Resource Manager or with JS Foundation
  - Ask a limited number of IOT Applications.
    - The Limit may depend on the organization or on personal authorization

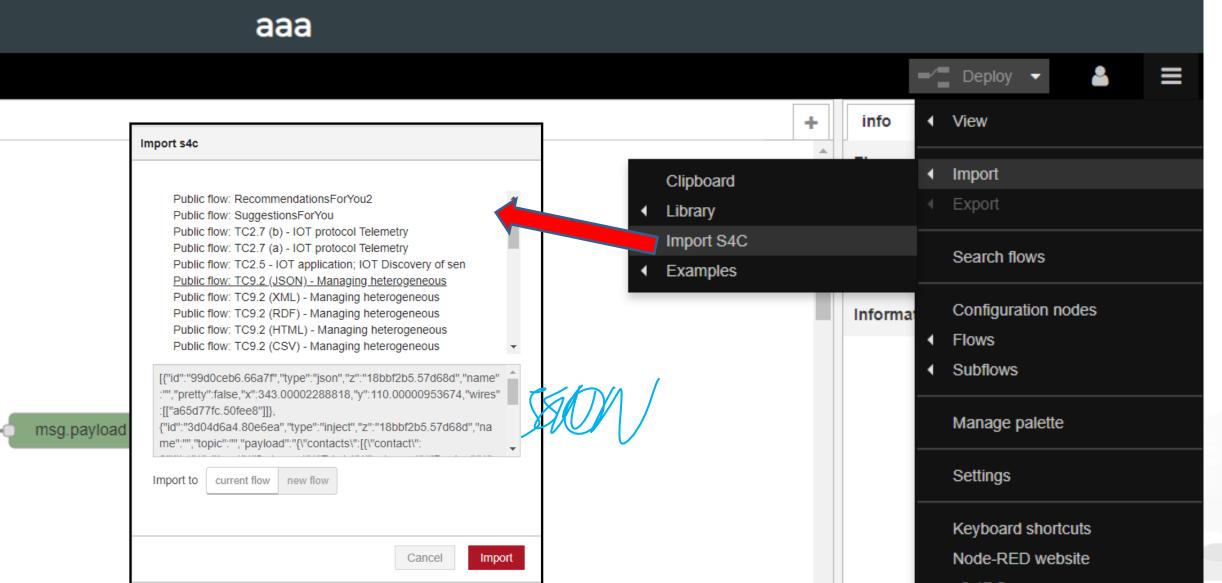












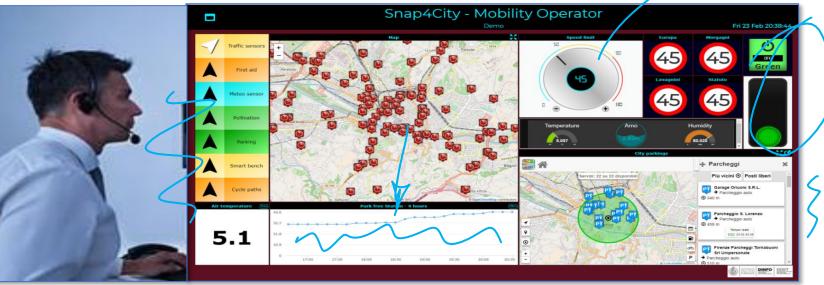


### **Control Room Operator**

#### Would like to:

- Monitor traffic flow,
   Environment, Car parking,
   Cycling, First aid, temp., ...
- Act and monitor Dynamic Plates
- **Act and** monitor red lights

### City Dashboard + IOT App



#### **Driver, Policeman**

#### Would like to:

- Monitor traffic,
   Parking, env., speed
   limit, ...
- Act and monitor red lights















### Dashboards with city data and your data/actuators

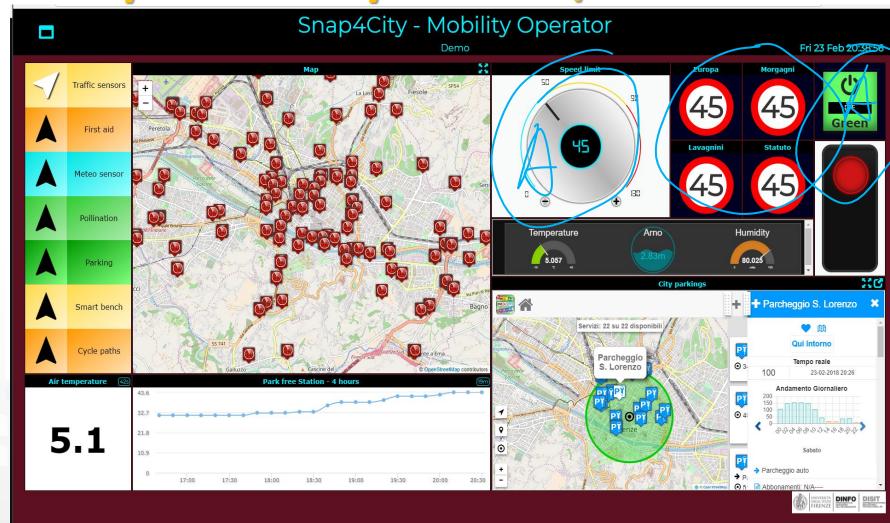
#### **Sensors:**

- Values
- Status

#### **Actuators:**

- Buttons
- Dimers
- Etc.

Virtual Sensors and Actuators



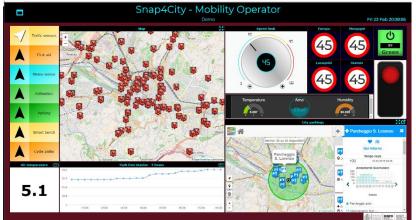












### **Dashboard vs IOT Devices**

Snap4city Platform

Dashboards also provide rendering for actuator-sensor values





U OFF

Actuator device on Dashboard are regarded as Virtual Sensors

Snap4City
IOT Brokers

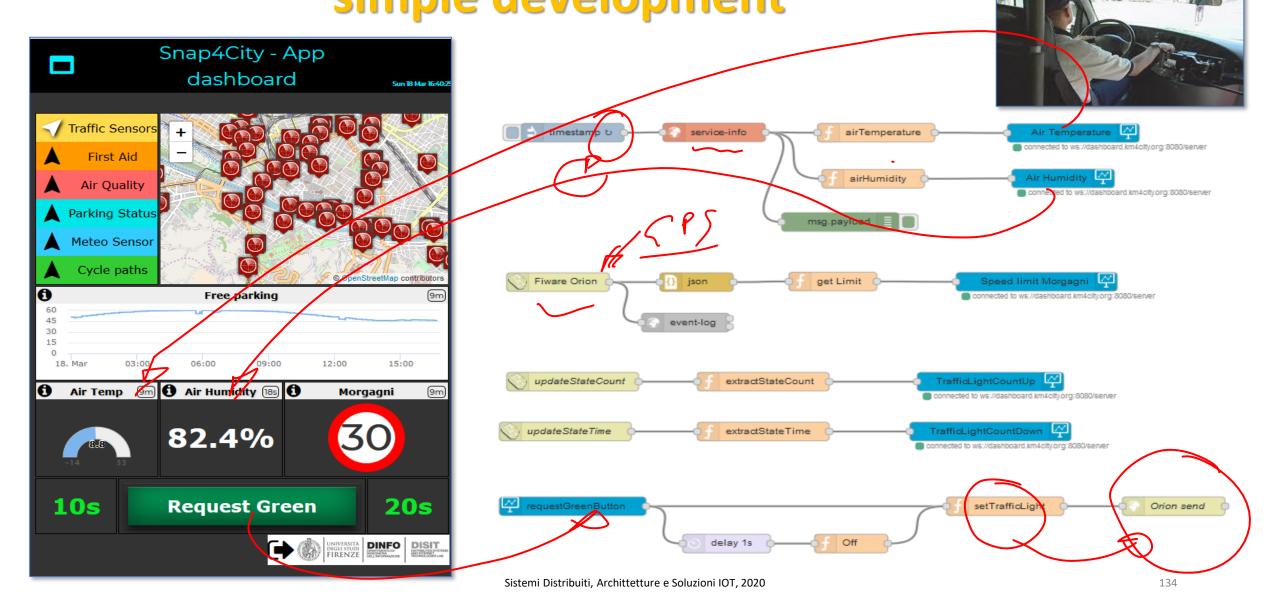
Managing Public and Private IOT/IOE Devices

Towards any IOT Device and/or Dashboard

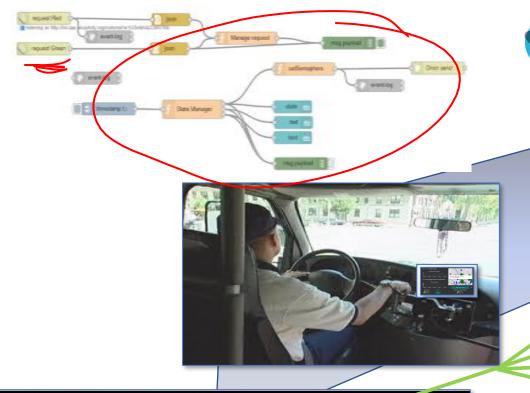
From any IOT Device and/or Dashboard

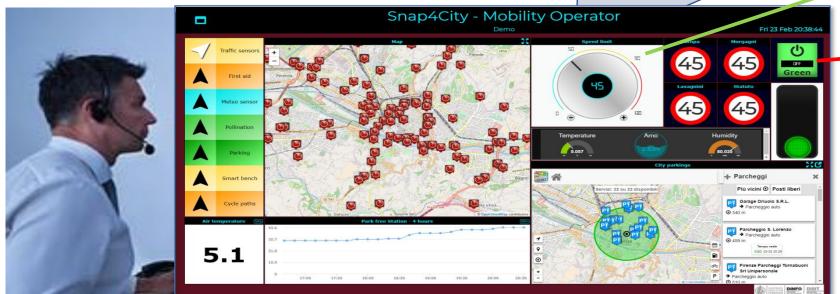


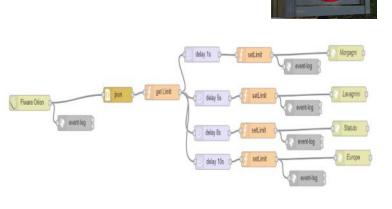
**SNAP4**CITY IOT Application with City Dashboard simple development











SNAP4city

### Reporting Critical Events



#### **Control Room Operator**

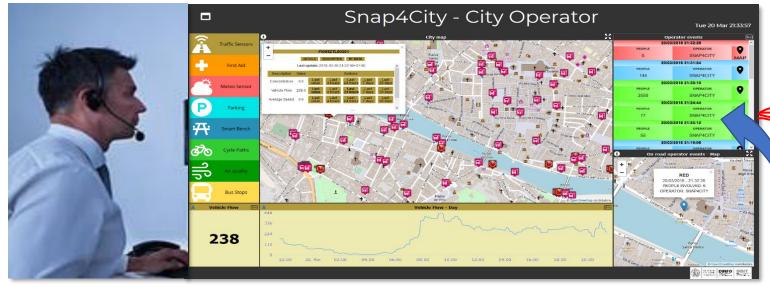
#### Would like to:

- Monitor events vs services in the city and receive critical event notifications from on the road operators.
- Assess contextual condition, services status

### On the road operator

#### Would like to:

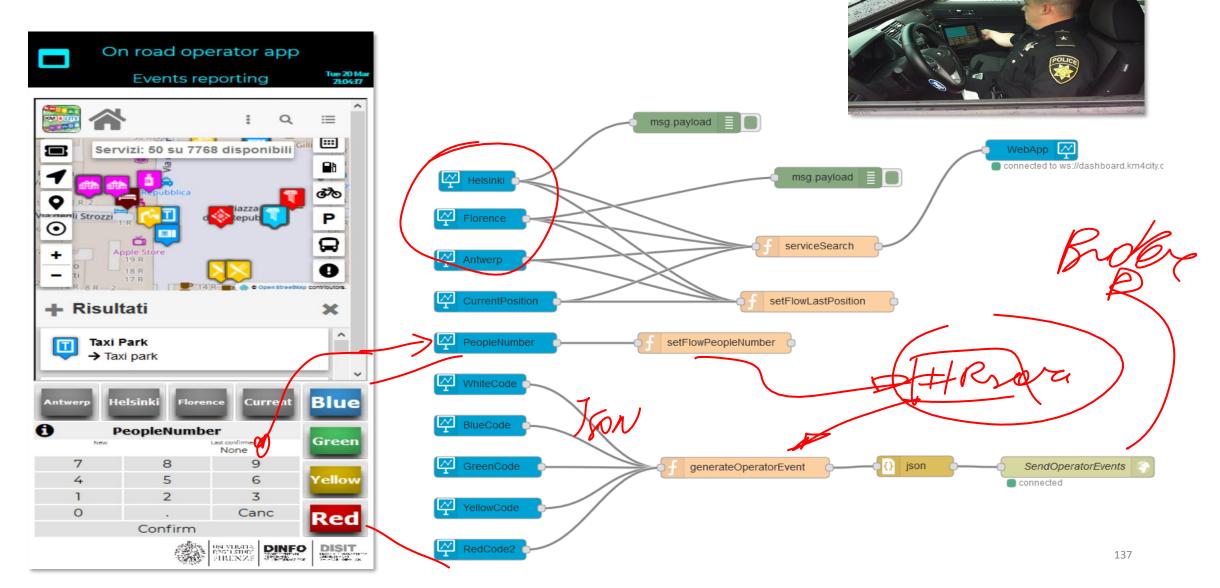
- Monitor traffic, Parking, env., speed limit, services,
- Send critical event notifications via coded description



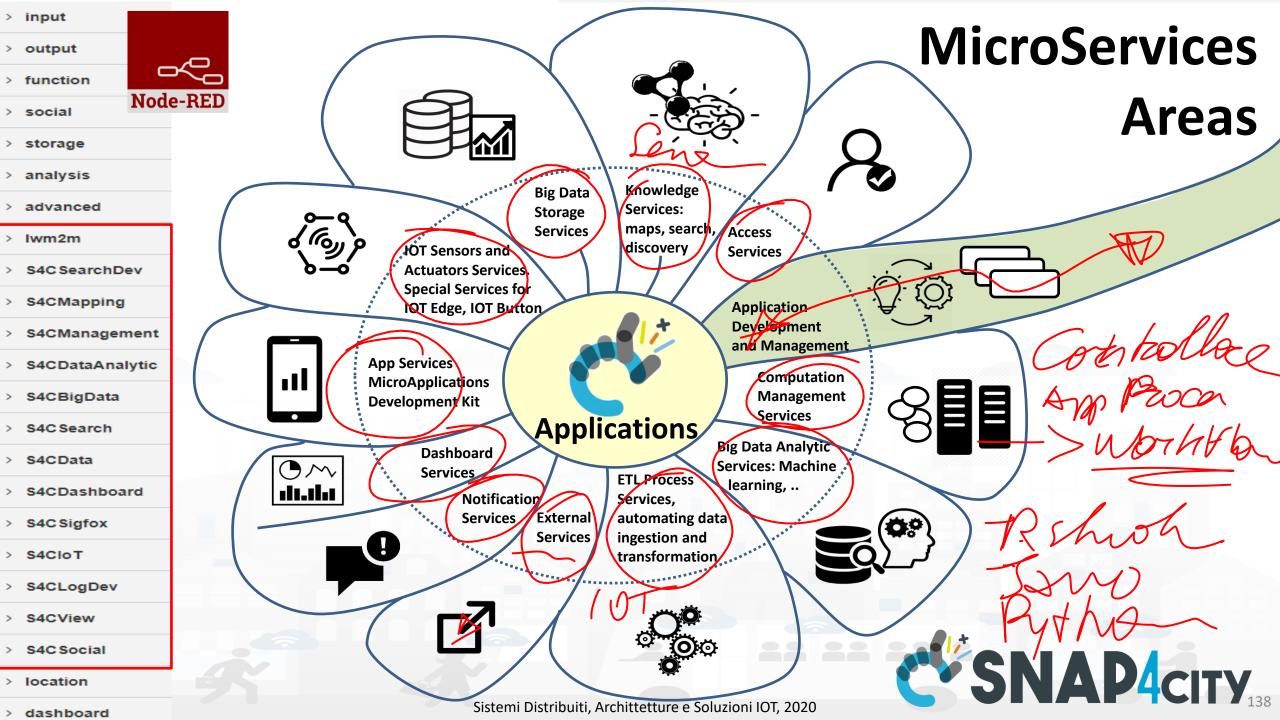




# IOT Application with City Dash simpler development



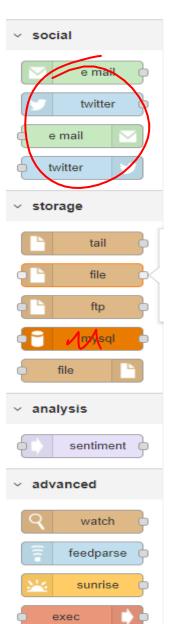
SNAP4city



### Basic Node.js Blocks on NodeRed on our Advanced IOT Apps

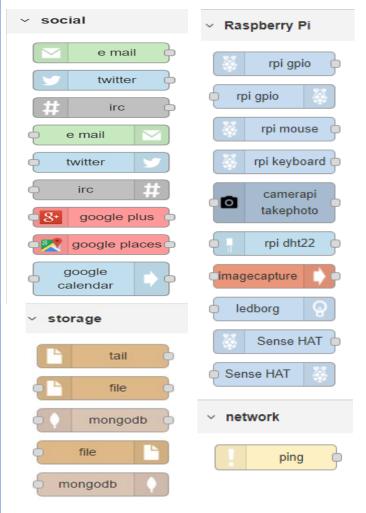








#### + on IOT Edge Raspberry









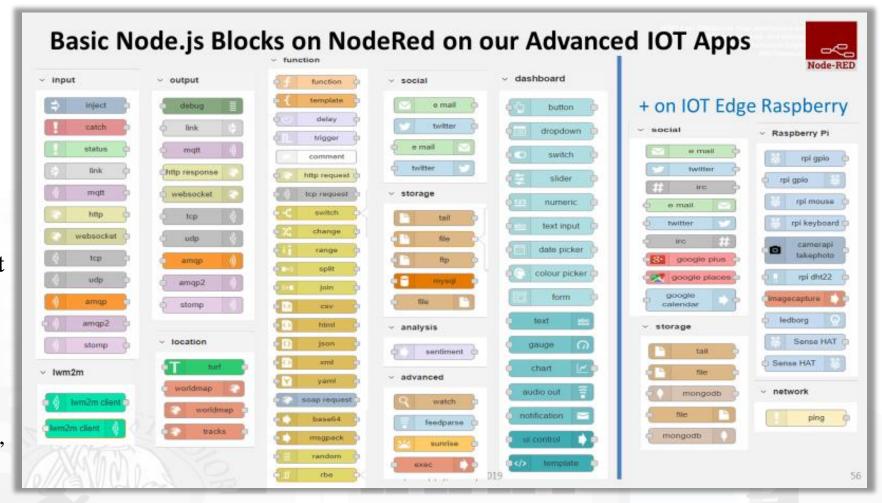


### Node-RED Basic Blocks

It is provided with a minimum set of functionalities (the building blocks/nodes) while other blocks can be easily added loading them from a large library made available by the JS Foundation.

Despite to its diffusion, for the usage in the context of Smart City it was **not powerful** to cope with the **basic** requirements of the domain.

The classical nodes provided in the standard version can be classified as: input, output, function, social, storage, analysis, advanced, and dashboard.







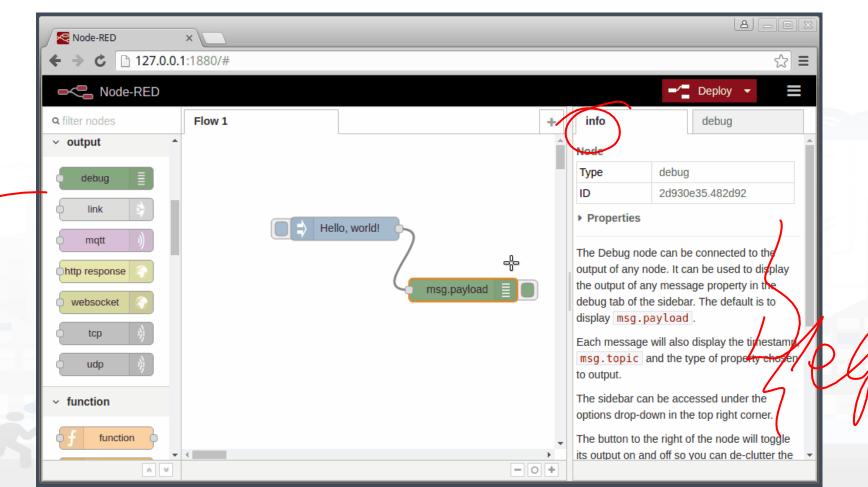




### **Hello World of Node-RED**



http://developer.opto22.com/nodered/general/gettingstarted/node-red-hello-world/











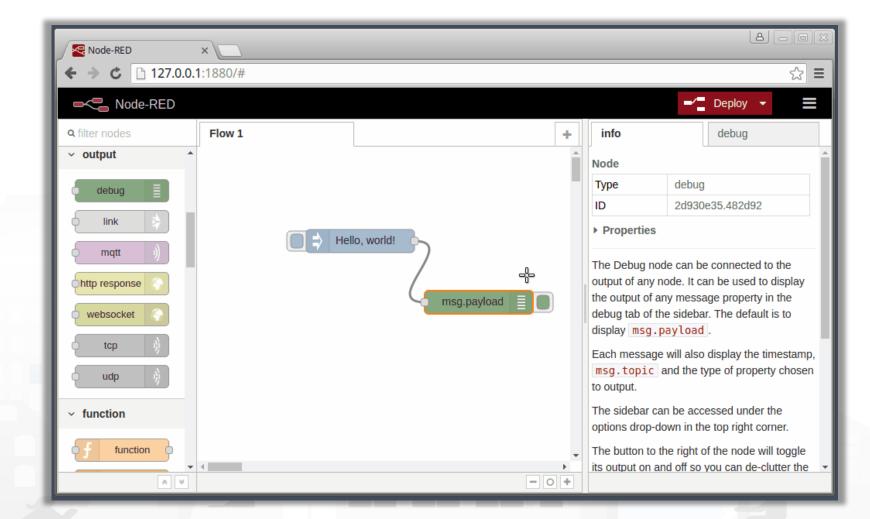


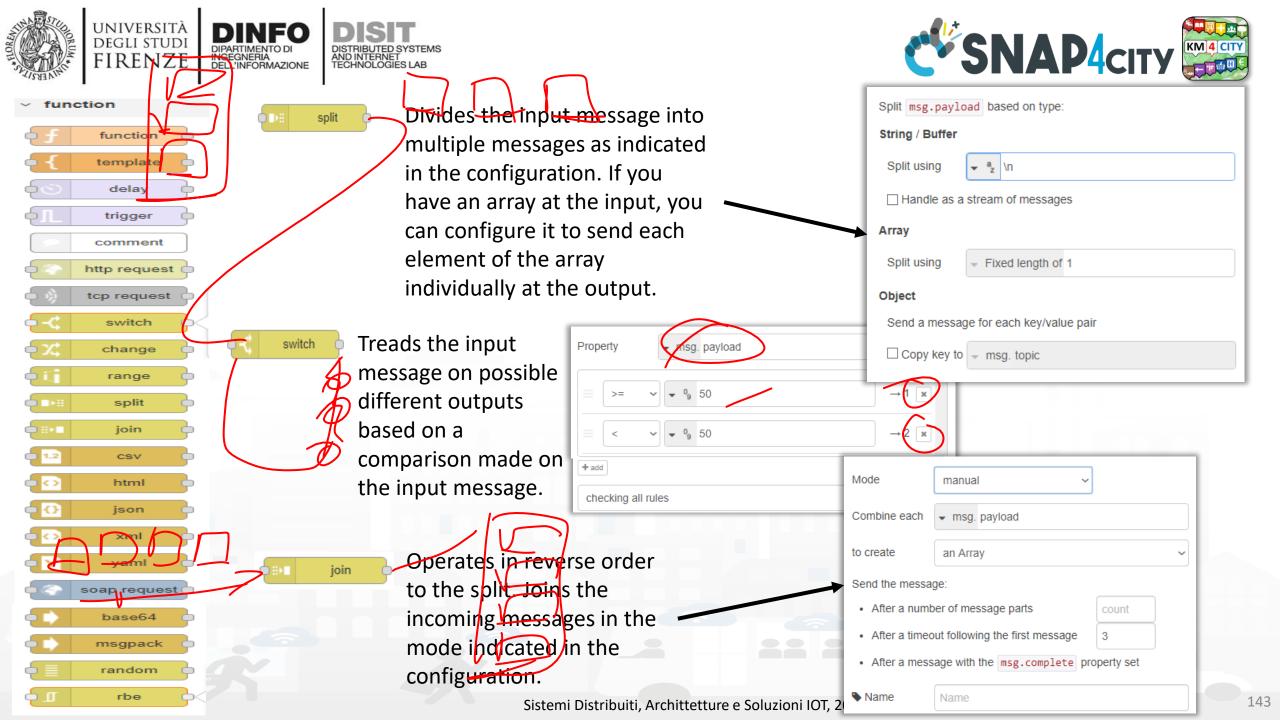


- Node-RED is a **flowbased** development tool for visual programming proposed by **JS Foundation**
- The Node-RED approach is a mix of **visual composition** of **nodes/blocks** to compose the socalled **flows** that are concurrently executed by an engine **Node.js**.
- It is quite diffuse being also directly provided into official releases of IOT devices as Raspberry Pi family
- Based on **Node.js**



100% open source









### Smart City and IOT main needs



**Smart City Entities Search**: search and access to city entities and their relationships in the city.



**Historical Data:** search and access to data collected over time into the smart city data aggregator.



**Save and Get Personal Data**: for many smart city applications, the possibility of saving and retrieval of personal data enables a large variety of smart scenarios for the final users and operators.



**Advanced Dashboards:** This means to have the possibility of developing a real user interface of the IOT App (to render and produce data for the IOT network).

Data Analytic: The real need in the context of smart City is to have the possibility for a data-analysts of creating some data analytic processes and use it into the flow as MicroService without the intervention of a programmer nor administrator.

IOT Device Connection: This means that the developers expect to have the possibility of using nodes for connecting to a large set of IOT devices using different protocols, and thus connecting to different kind of IOT brokers.

IOT Directory: It should be a single point service for searching, managing and discovering all the IOT Devices which can be connected to the infrastructure by means of a large set of heterogenous IOT Brokers.

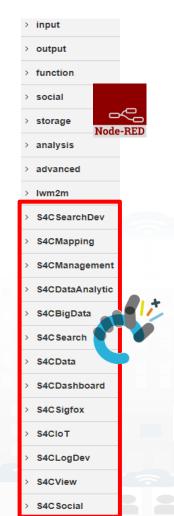







#### **IOT Applications = Node-RED + Snap4City Platform**

- A collection of more than **150 MicroServices** have been developed covering the above-mentioned requirements and much more.
- The issue was not only to formalize the MicroServices, but also to create the infrastructure that enable their usage. In many cases, the simple MicroServices hide very complex and sophisticate tools and algorithms (Snap4city Platform).
- They are formally distributed as two official libraries of Node-RED nodes (Snap4City Basic and Advanced) by the JS Foundation portal.
- They can be **directly installed** in any Node-RED tool of any operating system.

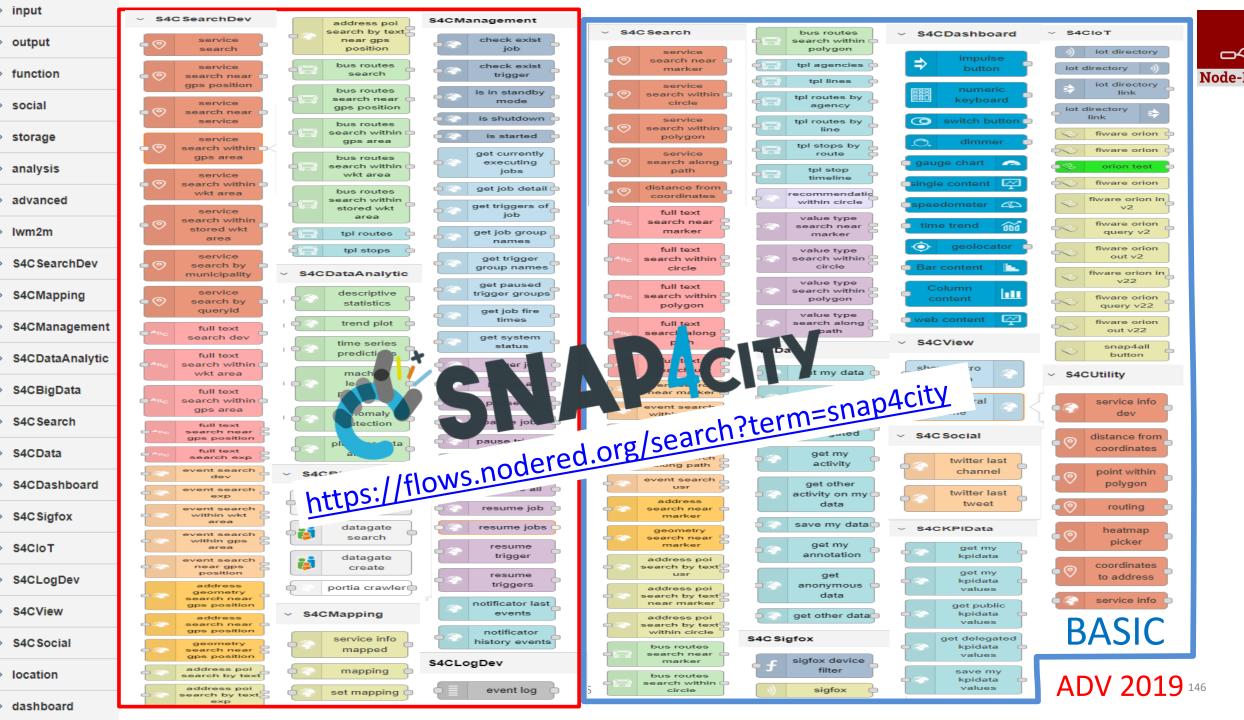




#### https://flows.nodered.org/?term=snap4city



node-red-contrib-snap4city-user
Nodes for Snap4city project, targeted to
standard user (no developer)



input







### S4CSearch










ANY kind of sensors

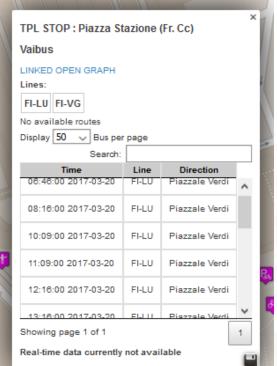
- To Get DATA of a Service / POI /sensor
  - Historical and real time
  - Real Time

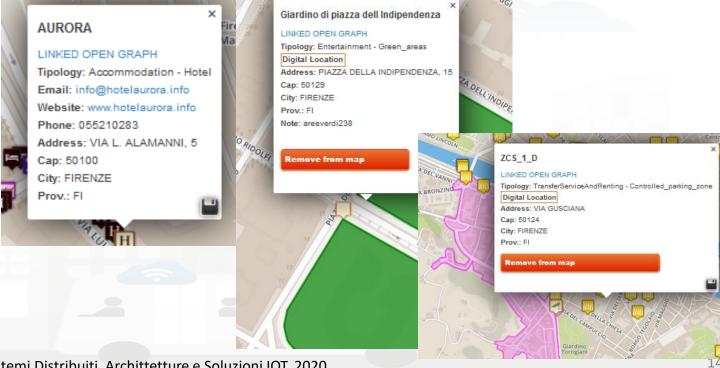












sistemi Distribuiti, Archittetture e Soluzioni IOT, 2020

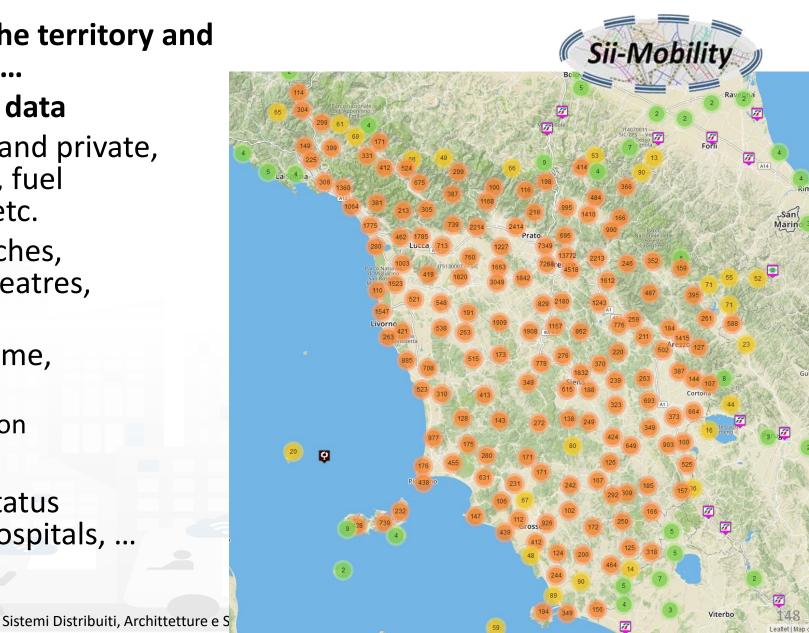




### **Data Domains**



- Street and geoinformation of the territory and details for routing, navigation, ...
- GeoResolution, Environmental data
- Mobility and Transport: public and private, public transport, parking status, fuel stations prices, traffic sensors, etc.
- **Culture and Tourism**: POI, churches, museum, schools, university, theatres, events in Florence
- **Environmental**: pollution real time, weather forecast, etc.
  - Environmental data geo resolution
- Social Media: twitter data
- Health: hospital, pharmacies, status
   of the first aid triage in major hospitals, ...
- Alarms: civil protection alerts, hot areas, ...







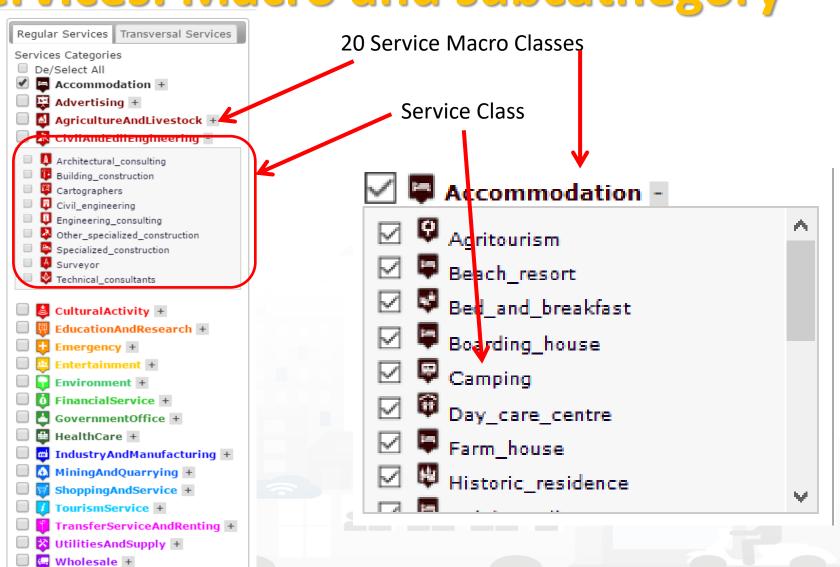




Concepts of Services: Macro and subcathegory

₩ineAndFood +

A SKOS area into the Km4Clty Ontology and Knowledge base for modeling POI and any element on map



e e Soluzioni IOT, 2020





#### Access to Point of Interest information, POI

- **POI**: point of interest
- type: macro and subcategories
- Position: GPS, address, telephone, fax, email, URL, ...
- Description: textual, multilingual, with images, ...
- Link to dbPedia, Linked Open Data
- Links to other services
- Real time data if any: sensors data, timeline, events, prices, opening time, rules of access, status of services, status of queue, etc..
- See transversal services on ServiceMap
  - Regular and in test platform





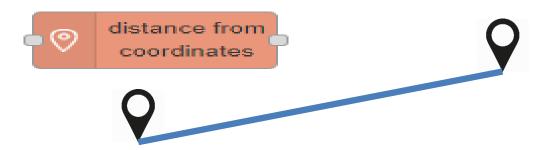








Distance from GPS point



• Point  $\mathbf{\hat{V}}$  is in Polygon?













#### **Smart City Entities Search**

Simple and Fast





- POIs:
  - near a GPS position, from text, along a path, in an area, etc..
- Public Transport information / data
- Suggestions
- Public Transport Means Routes/Paths
- Events in the area
- Value Type (kind of data)
- Etc.
- To Get DATA of a Service / POI /sensor
  - Real Time
  - ANY kind of senso



S4C Search near marker tpl agencies event search search near within circle marker tpl lines event search tpl routes by polygon search within agency event search circle along path tpl routes by service event search polygon tpl stops by address route search near service tol stop aeometry timeline search near marker service info recommendation address poi full text within circle search near value type marker address poi search near full text near marker marker address po circle value type search by text search within within circle full text circle search within bus routes search near value type search within full text bus routes polygon search along search within value type

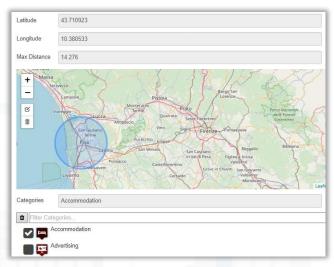
bus routes

search within

full text

search usr

search along









search along

path

#### S4CSearch





#### For example to search for:

- POIs:
  - near a GPS position, from text, along a path, in an area, etc..
- Public Transport information / data
- Suggestions
- Public Transport Means Routes/Paths
- Events in the area
- Value Type (kind of data)
- Etc.

#### To Get DATA of a Service / POI /sensor

- Real Time
- ANY kind of sensors
- Distance from GPS point



service info

- S4C SearchDev
- search near gps position
- service search near service
- earch within
- earch within
- stored wkt area
- search by municipality
- search by auervid
- full text marker
- full text search within circle
- full text search within polygon
- full text search along
- full text search usr
- event search bus routes near marker search within event search within circle tpl agencies event search tpl lines polygon tpl routes by event search agency along path tol routes by event search tpl stops by address marker tpl stop geometry timeline search near marker recommendation within circle address poi search by text value type search near address poi marker search by text near marker value type search within address poi search by text within circle value type search within bus routes search near polygon marker value type

bus routes

search within

circle









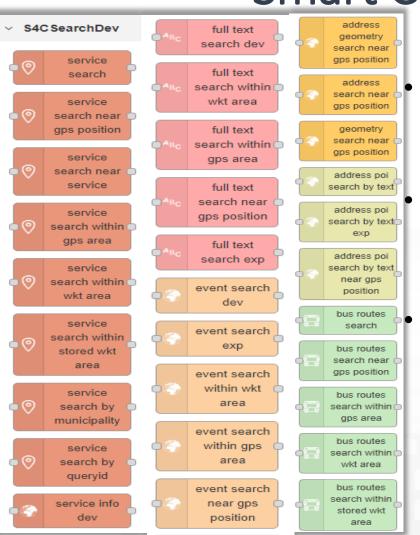
## S4CSearch Adv CSNAP4city SNAP4city





Smart City Entities Advanced Search **Flexiblity** 





tpl routes

tpl stops

Similar to basic Search functions but with more flexibility of the function for programming the search

Adding Dynamic behavior:

 Getting in input JSON with parameters

To Get DATA of a Service / POI /sensor

- Historical and real time
- ANY kind of sensors

Latitude	0
Longitude	0
Categories	Categories
Max Distance (in km)	1
Max Results (0 for all Results)	100
Geometry	
Language	~



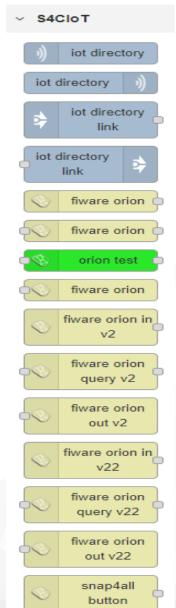




#### **S4CIOT**



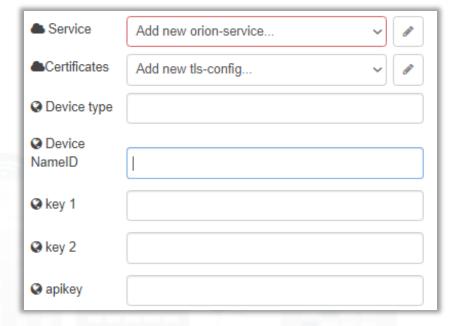




Search for IOT Devices in a given area, or for kind (temperature, model, location, producer, Broker,



- **Subscribe** to one or more IOT Devices independently on their protocol, broker, owner, etc.
- **Send** data to IOT devices
- Establish with IOT Devices **Secure** certified Connections



Please note that many other protocols can be also added, adding mode nodes, or registering IOT brokers to the Snap4City IOT Directory





dashboard

button

dropdown

switch

slider

numeric

text input

date picker

colour picker

form

text

gauge

chart

audio out

notification

ui control





#### **Dashboard**





- **Snap4City**

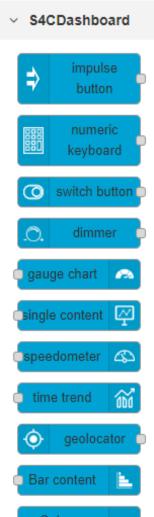


- non secure
- Limited in graphics
- No authentication
- No HLT
- No integration
- Etc..

**Local on IOT Edge** 

- Input/output
- Secure
- Advanced in graphics
- Single Sign On
- **Several HLT**
- **Fully integrated**
- Etc..

Remote for IOT Edge via WebSocket Secure









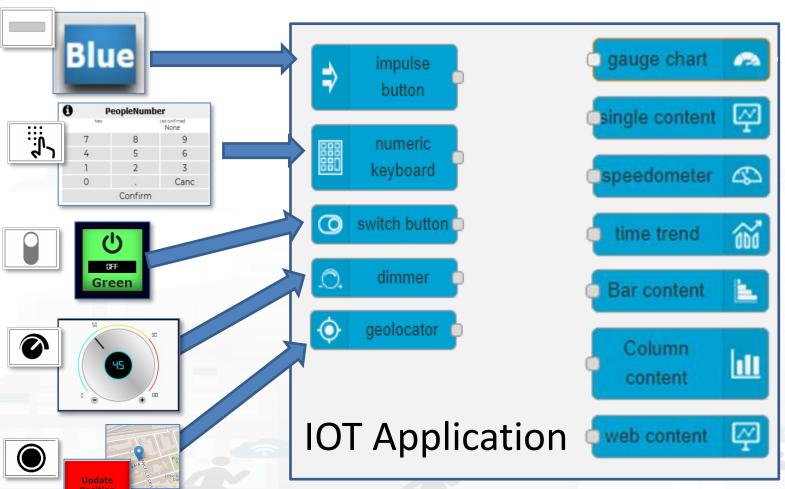



## SNAP4city KM4 CITY

## Dashboard-IOT App

From Dashboard to IOT App







**Nature** 



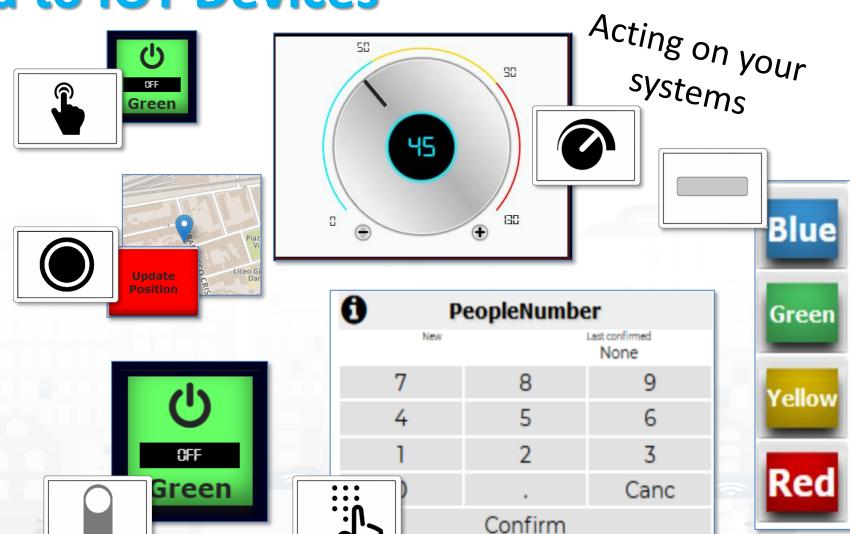






#### From Dashboard to IOT Devices

- Widgets:
  - Impulse Button
  - Button
  - Switch
  - Dimer/Knowb
  - KeyPad
  - geolocator
- Registered on some IOT brokers with NGSI mutual authentication







246 TOT. EVENTI SULLA RETE

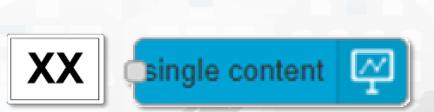
COLONNINE RICARICA

176 INSTALLATE

## Single Content Widget (flexibility)

From Dashboard **Editor and IOT** Applications, accepts in input:

- Numbers
- String
- HTML code







11440 Utenti WiFi













#### **S4CKPIData**







- Save and retrieve MyKPI into the safe personal data storage
- Access to MyKPI and to those that other user have delegated to Me

#### MyKPI are:

- Time series of data with GPS coordinates that can chage over time
- Suitable for: moving sensors, trajectories, data from OBU, data from mobile, sensor data (if needed), etc. etc.

#### MyPOI are:

- POI with full metadata description and static coordinates













location

 Request metrics from Twitter Vigilance Channel service and engine of DISIT Lab



- Location services
- Maps and get position (raw solution)
- worldmap

S4CBigData

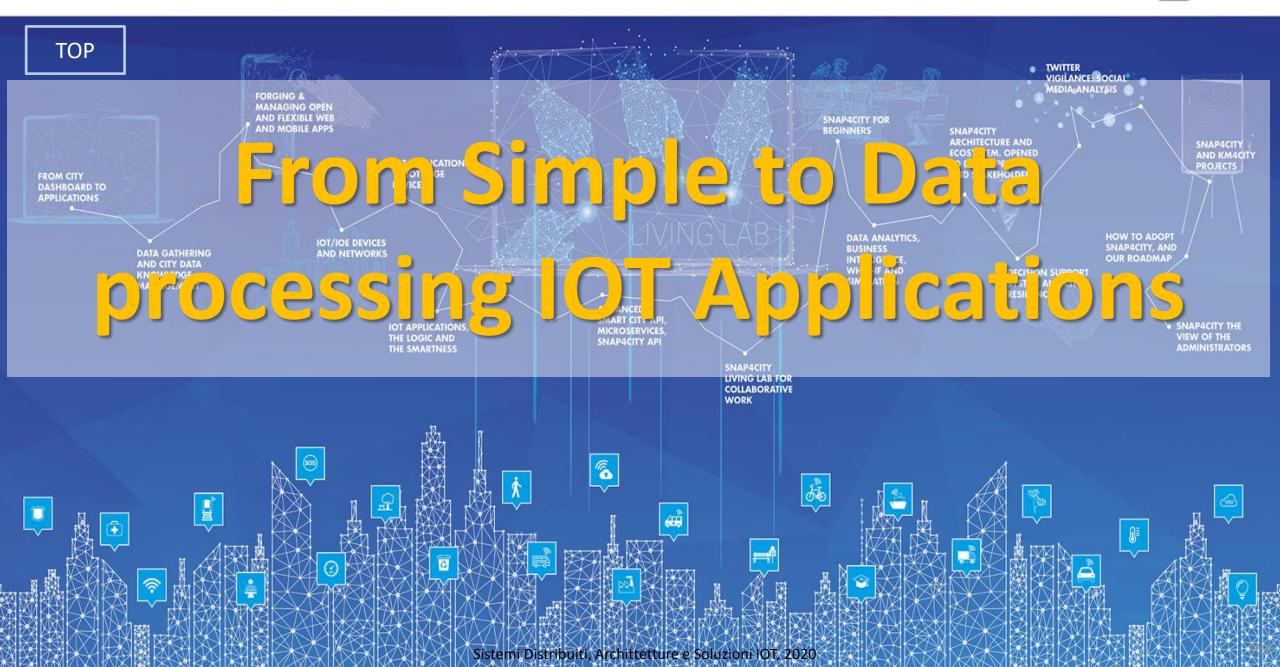
datagate

insert

- Getting data from DataGate/CKAN
- Publishing data to DataGate/CKAN
- Managing time series on DataGate/CKAN

#### **SCALABLE SMART ANALYTIC APPLICATION BUILDER FOR SENTIENT CITIES**









## What we are going to do now!

- Create a Simple IOT Application (Demo)
- Production of IOT Application (Exercitation)
- Data Processing with IOT Application (Demo)
- Processing Data with IOT Applications (Exercitation)













TOP

# Create a Simple 10T Application (DEMO)









### **Demo of Simple IOT Application**

In this demo let's create an IOT Application that:

- reads a realtime value of a service and
- publishes it on a dashboard
- sends email to someone





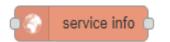


#### **Nodes for flow**

Executes a Javascript code once the input message is received












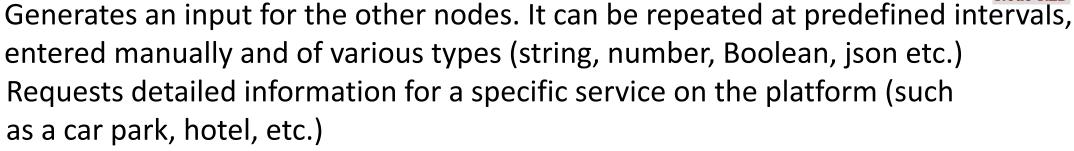












Transforms the incoming message into a JSON

Display values in different modalities on a Dashboard (or on different Dash)

The node called single content accepts strings, numbers and html.

The others only accept numbers.

Send an email to the desired recipient. You must enter the username and password of an active email.



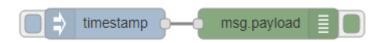




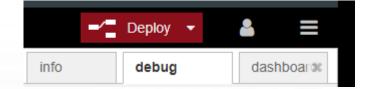
#### Step 1



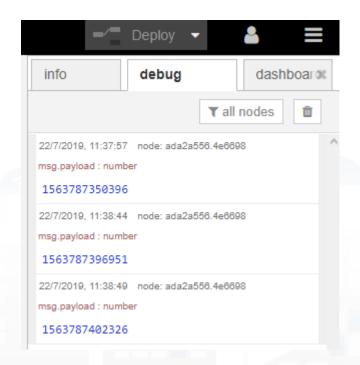




- Inject and Debug
- Connect
- Deploy



- Click and Observe
- Play with results









#### Step 2







- Service Info
- service info

Name

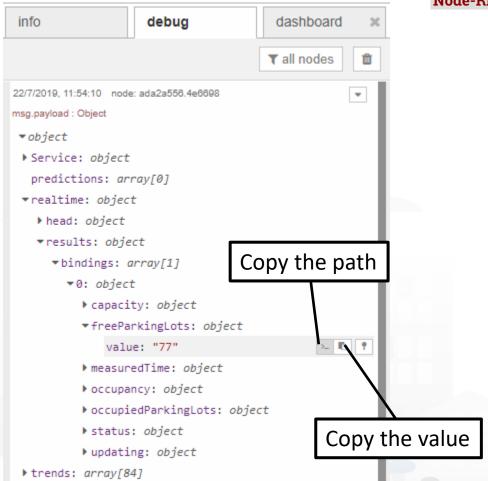
- Connect
- Configure

  ServiceUri

  http://www.disit.org/km4city/resource/CarParkPieracciniMeyer

http://www.disit.org/km4city/resource/CarParkPieracciniMeyer

- Deploy
- Click and Observe
- Play with results

















- Function
- Connect
- Configure
- Deploy
- Click and Observe
- Play with results



Name Function

i 1 msg.payload = msg.payload.realtime.results.bindings[0].freeParkingLots.value

msg.payload = msg.payload.realtime.results.bindings[0].freeParkingLots.value

info

debug

dashboard

T all nodes



22/7/2019, 12:29:07 node: ada2a556.4e6698

msg.payload : string[2]

# ₪

"85"



×



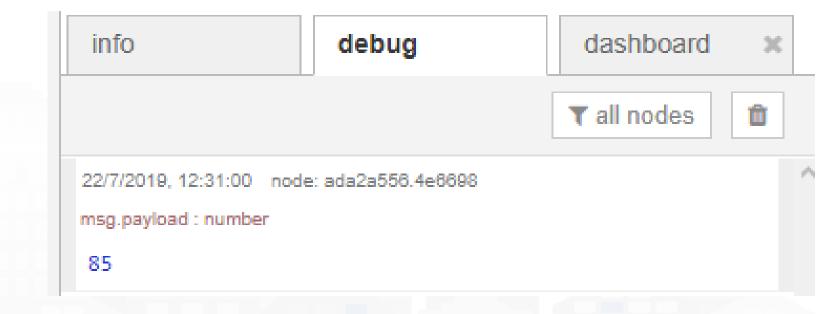








- JSON (i) json
- Connect
- Deploy
- Click and Observe
- Play with results















BasicDemo23Luglio

View Dashboard

SingleContent - PieracciniMeyer

• Single content Sing

Dashboard

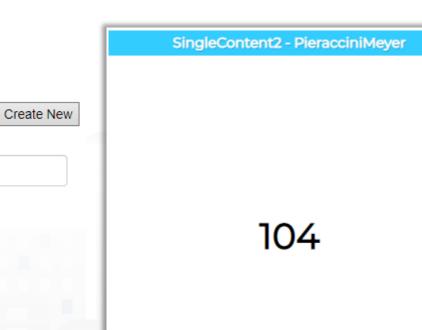
Name

Name

**♦** Widget

**Edit Dashboard** 

- Connect
- Configure
- Deploy
- Click and Observe
- Play with results



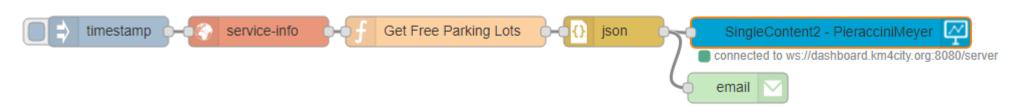




#### Step 6







☑ Use secure connection.

**Destination Mail** 

Userid of your mail

Password of your mail

smtp.gmail.com

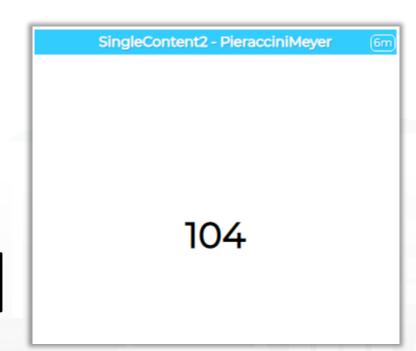
• Email email

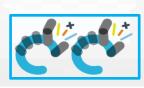
Server

**⊅**C Port

Userid

- Connect
- Configure
- Deploy
- Click and Observe
- Play with results





Change if not GMAIL





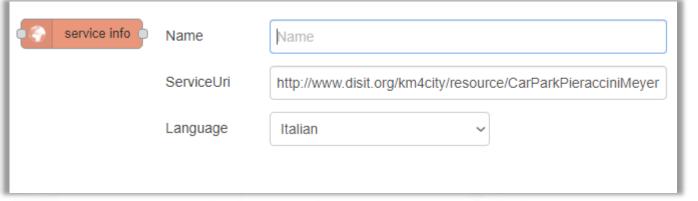




## **Nodes configuration**



inject ▶ Payload	▼ timestamp
<b>≡</b> Topic	
<b>C</b> Repeat	interval
	every 15 minutes ~
	✓ Inject once at start?





gauge chart	♠Dashboard Name	BasicDemo23Luglio	Create New
single content	<b>▶</b> Widget Name	SingleContent - PieracciniMeyer	
speedometer 🖎	Edit Dashboard		























## **Explaining: IOT Application Flow**



- On Click or Every 15 minutes the timestamp node sends a message to the service-info node.
- When the message arrives, a request is sent to get details of the service URI entered in the configuration, in this case the *Pieraccini Meyer car park*.
- The details are sent to the node named "Get Free Parking Lots", which recovers the value of the current free places and ignores all the other data received in response.
  - The values in output of node Get Free Parking Lots is a string.
- THUS! node *json* may transform it into a number (for those who know JavaScript could be used function *parseInt()* inside the function node). Then a number has been obtained!
- The Number can be sent to Different kinds of nodes to show it on Dashboards Widgets.





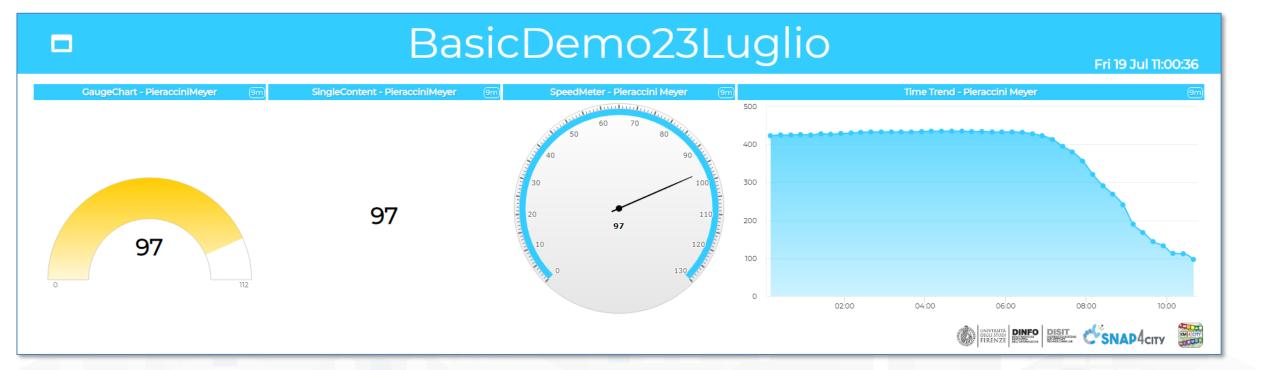








#### **Resulting Dashboard**

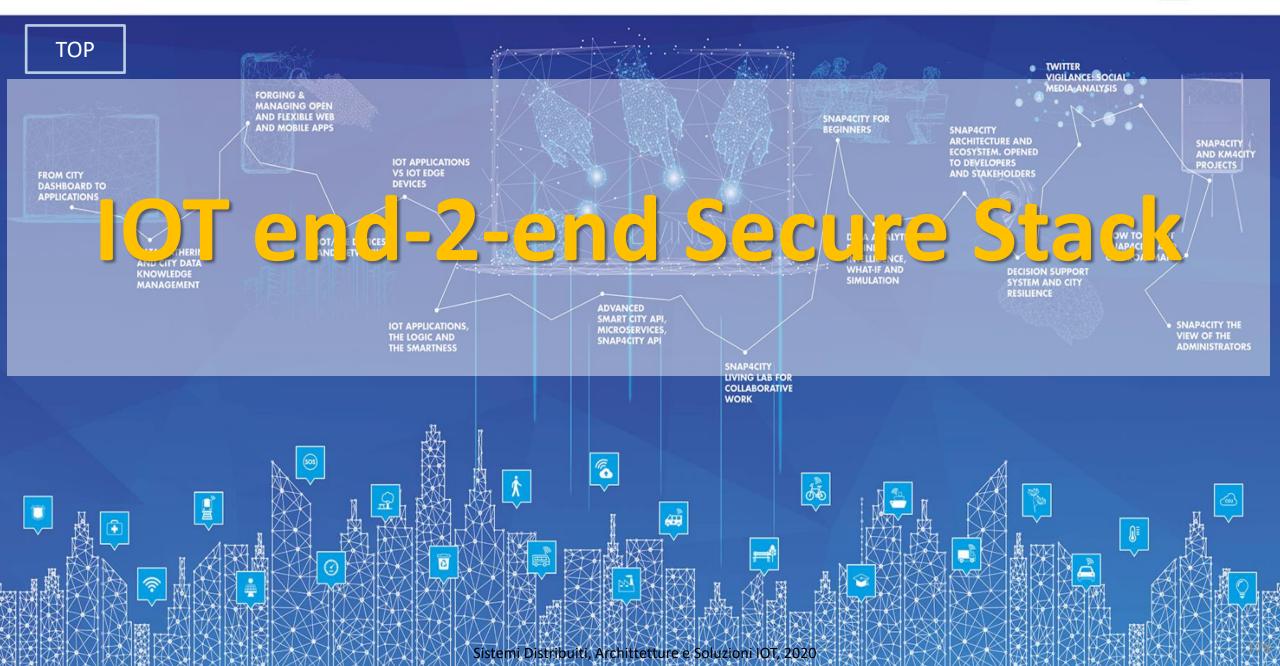




https://main.snap4city.org/view/index.php?iddasboard=MTk1OQ==

#### **SCALABLE SMART ANALYTIC APPLICATION BUILDER FOR SENTIENT CITIES**









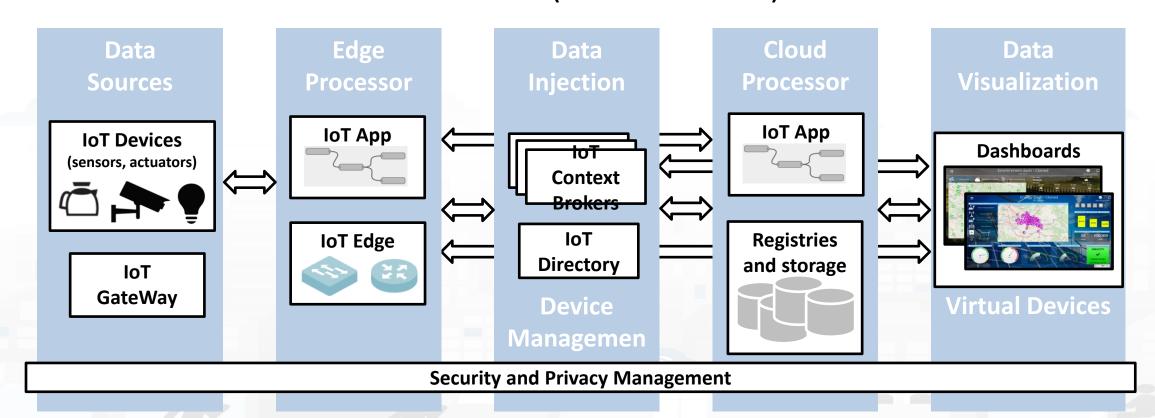




### **Complexity in Smart City IOT Platforms**

#### End to End security

From IOT Devices to Dashboard (user interface)

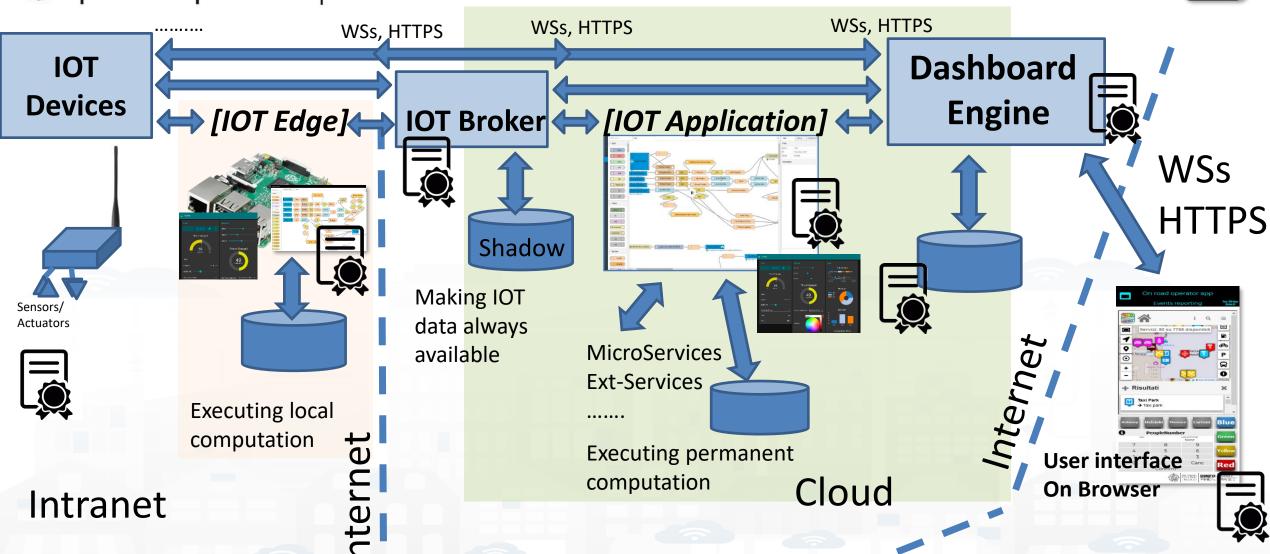










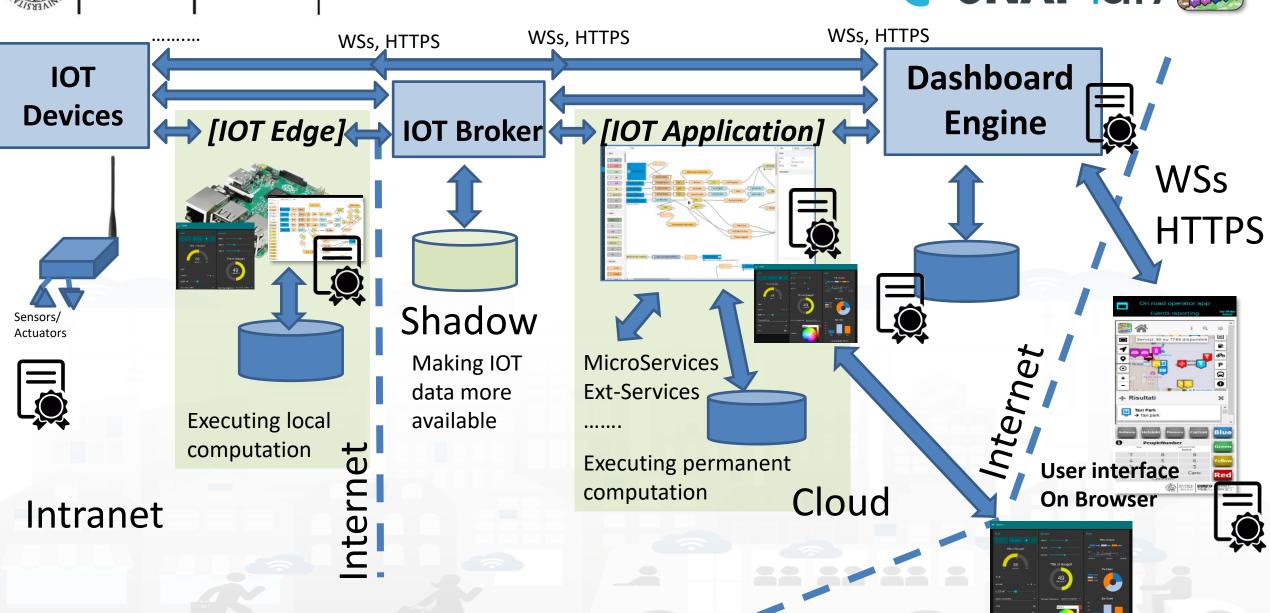










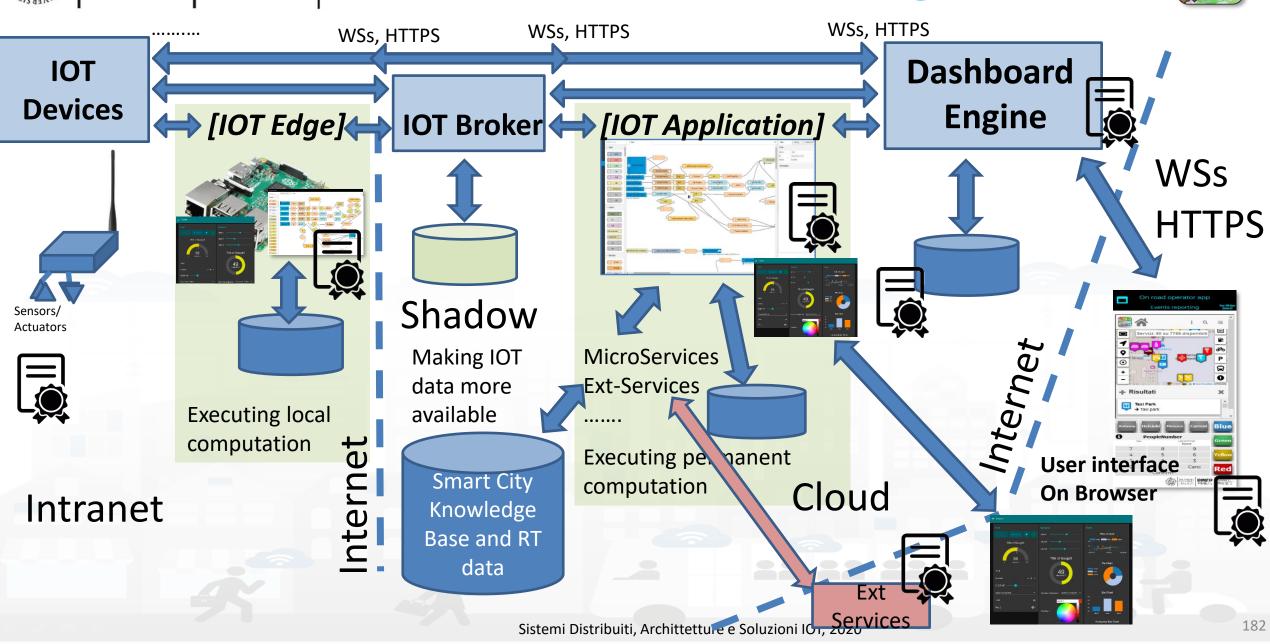














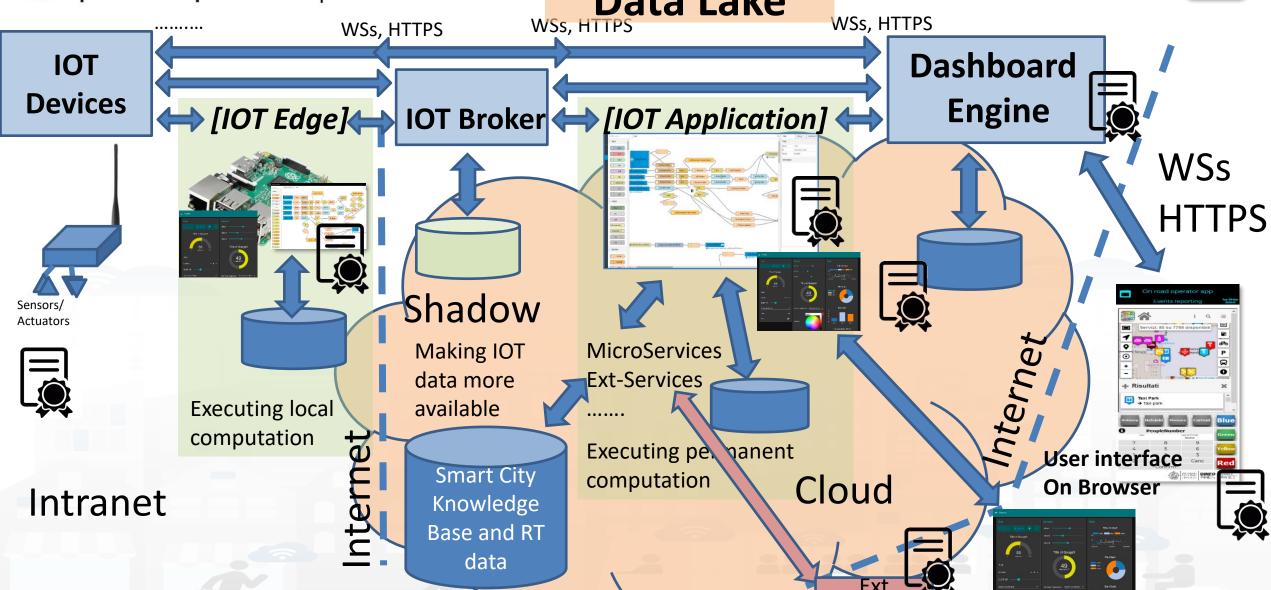


#### DISTRIBUTED SYSTEMS AND INTERNET TECHNOLOGIES LAB

## Grouping on Data Lake



183



Sistemi Distribuiti, Archittetture e Soluzioni IC 1, Services







WSs, HTTPS

#### **Grouping on Data Lake**

WSs, HTTPS










Executing local

computation

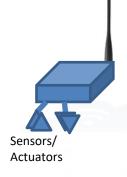






WSs, HTTPS





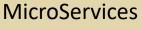






Making IOT data more available

> Smart City Knowledge Base and RT data



Ext-Services

Execut g per nanent comput tion

> Parallel Computing



Cloud

**U**ser interface **On Browser** 

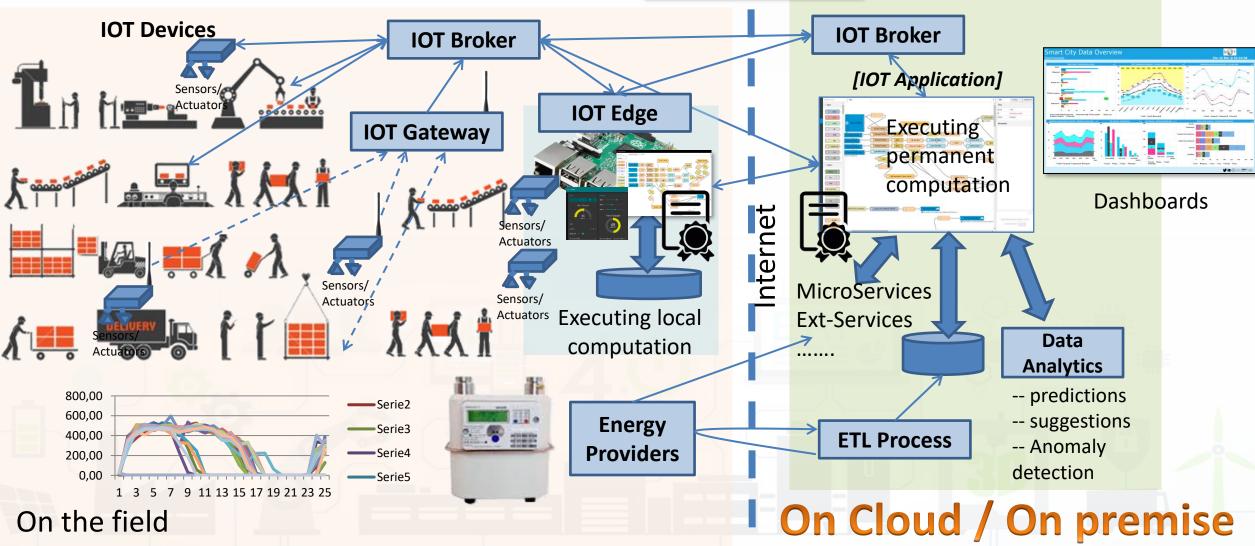








## Industry 4.0 Application



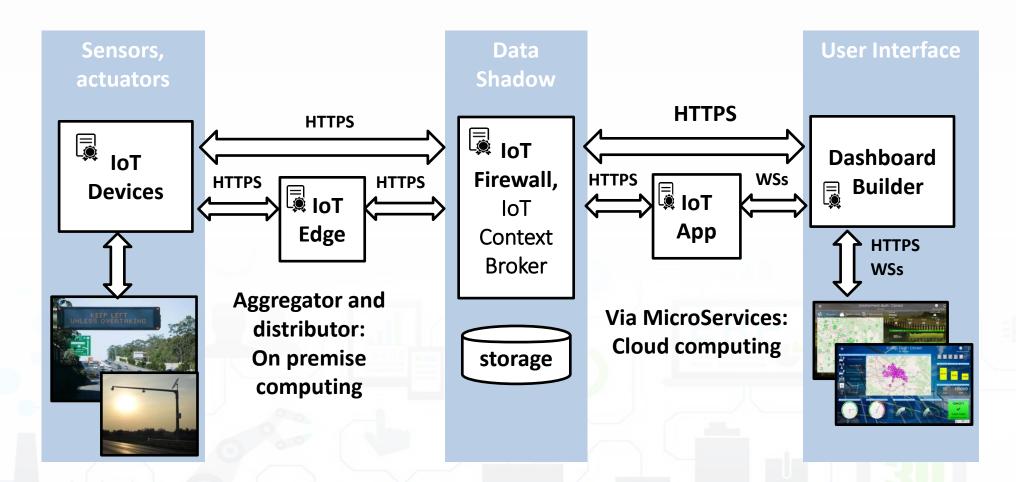








#### The secure stack





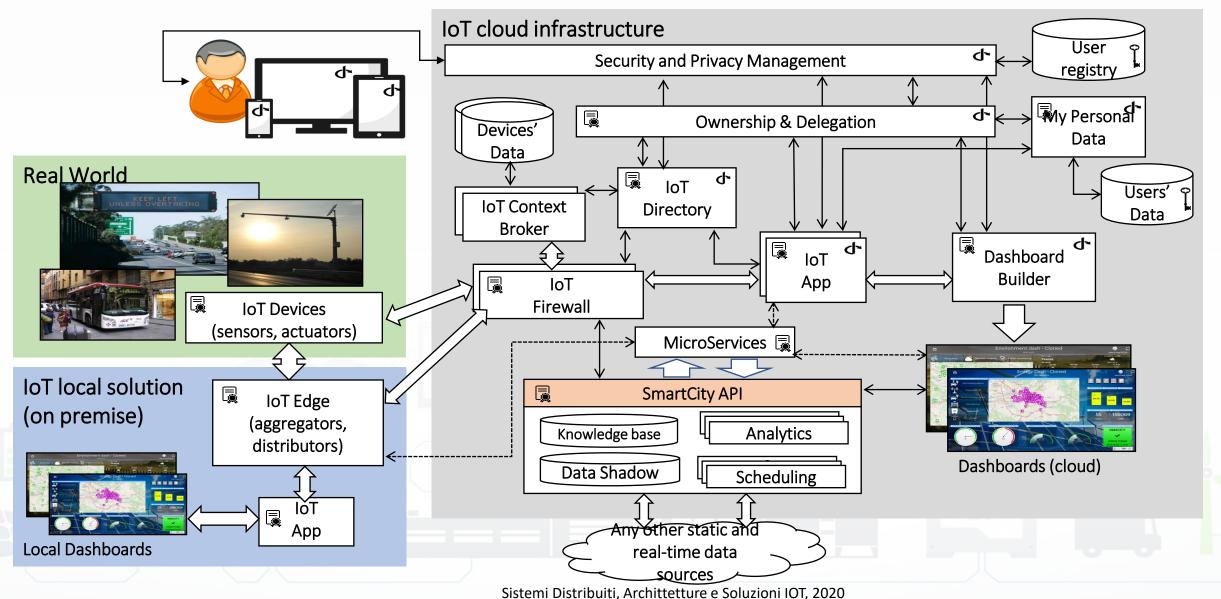








## **Secure Architecture**





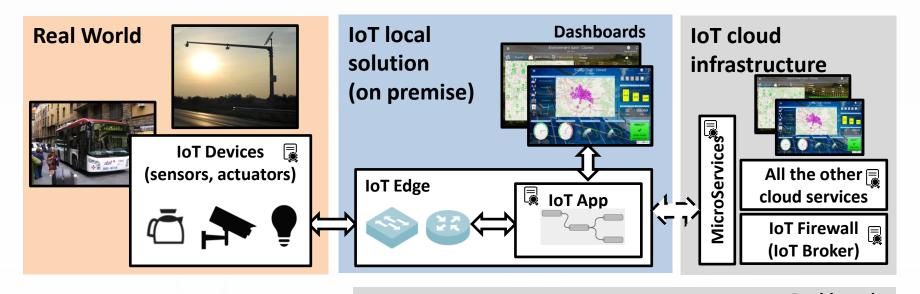


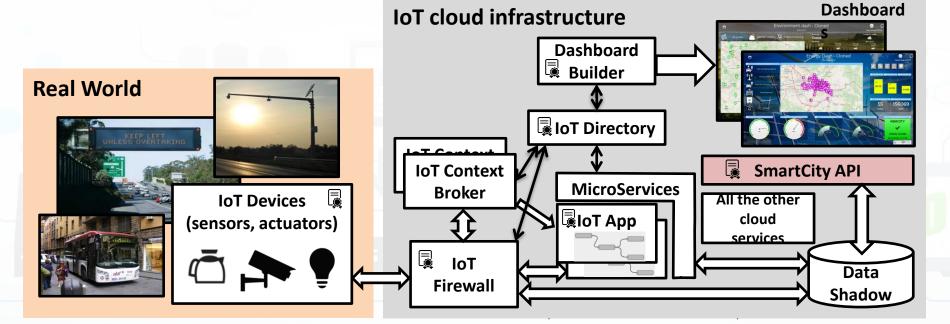






## OnPremise vs Cloud



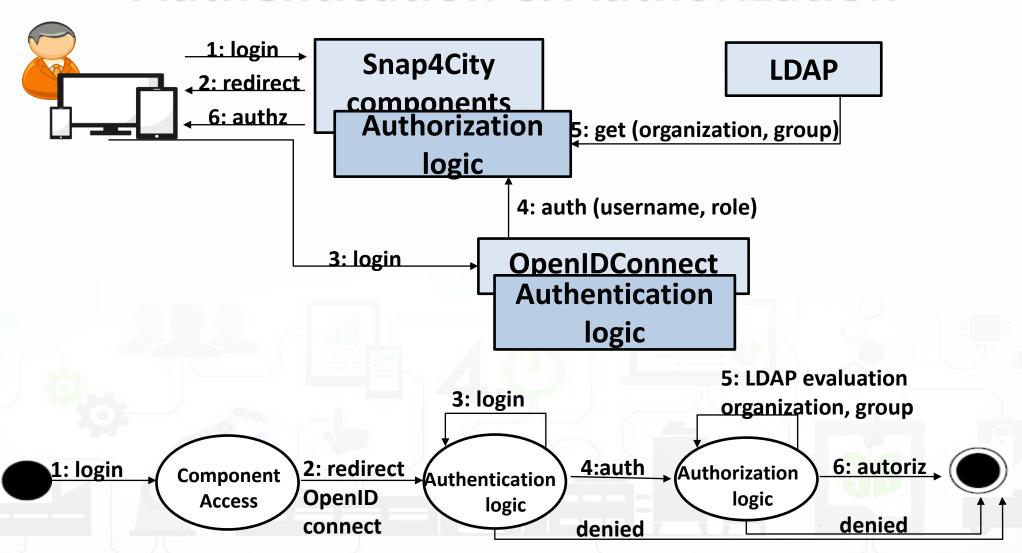








## **Authentication & Authorization**

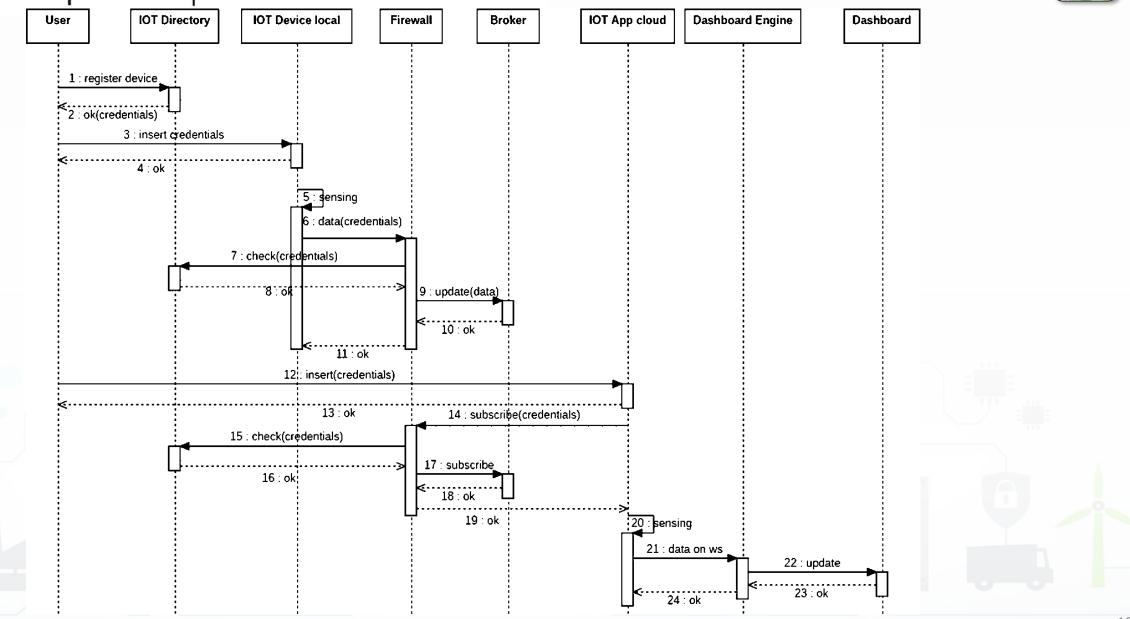






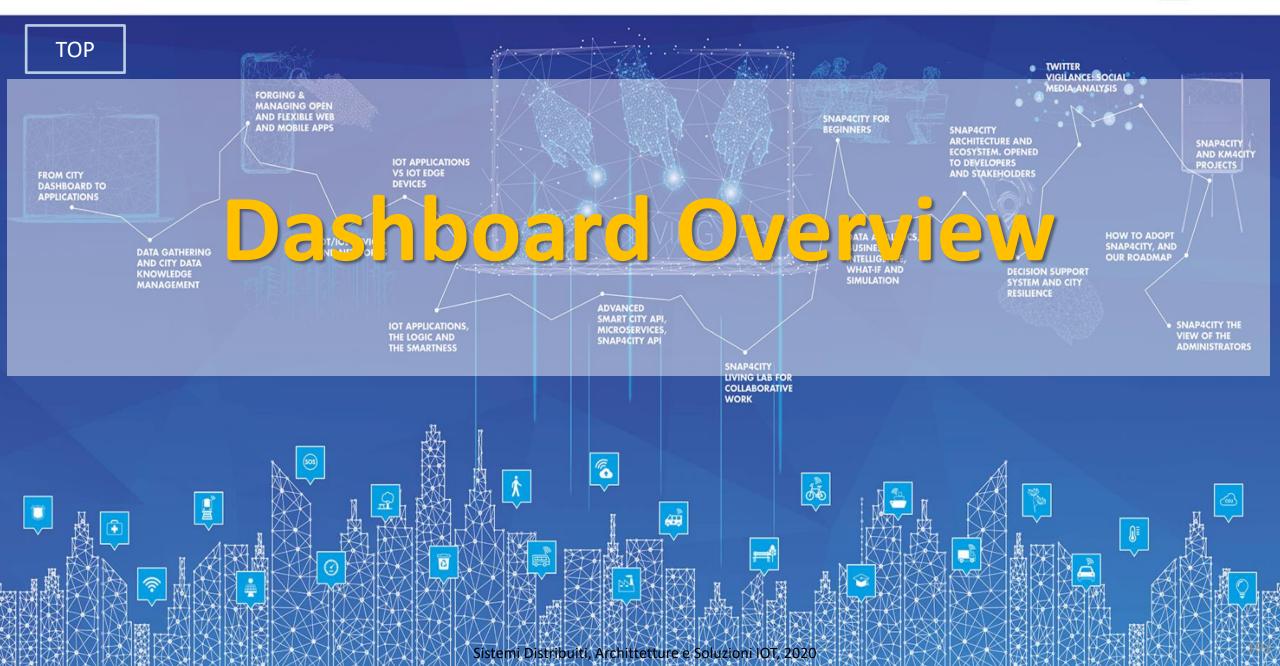




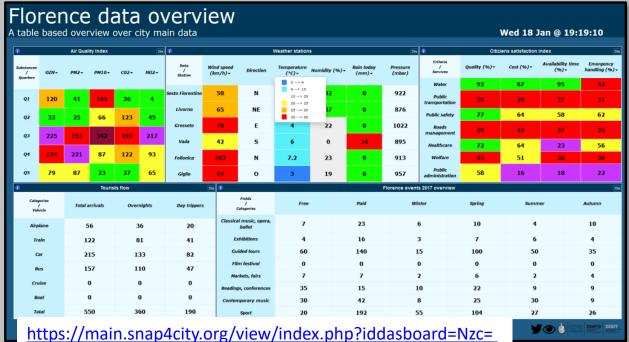


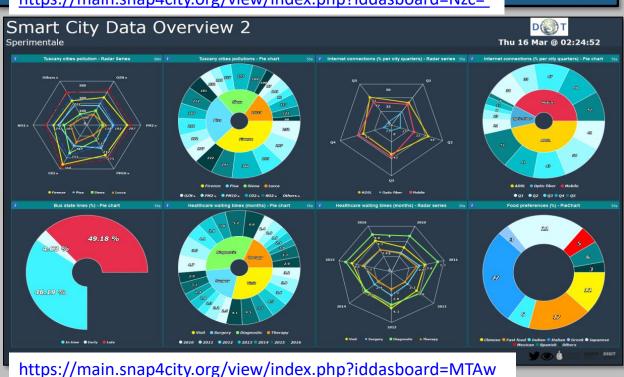
#### **SCALABLE SMART ANALYTIC APPLICATION BUILDER FOR SENTIENT CITIES**

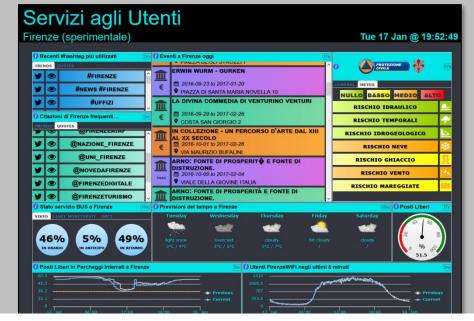




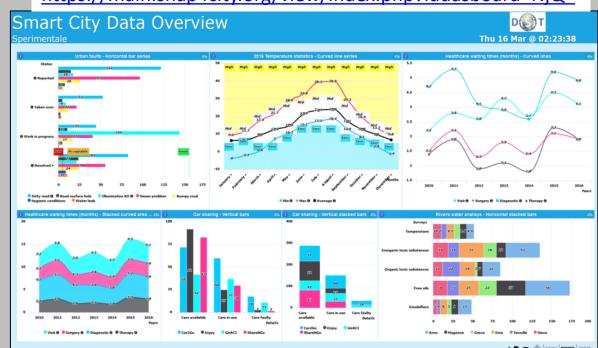








https://main.snap4city.org/view/index.php?iddasboard=NjQ=



https://main.snap4city.org/view/index.php?iddasboard=ODM=











## **Level 2 users: Create their own Dashboards**

- · With smart city data, and
- Sensor/actuator: info/IOT/IOE, if any provided by infrastruct. (e.g., Meter)
- $\rightarrow$  create events/notifications from them

## IOT and City data World



## City Dashboard















## Dashboard List and Editor





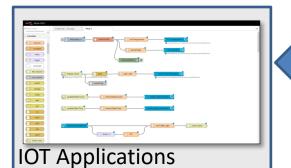




## SNAP4city



## **Dashboard Development**





Knowledge and Storage Data from the Field and City





My Own Dash/App





































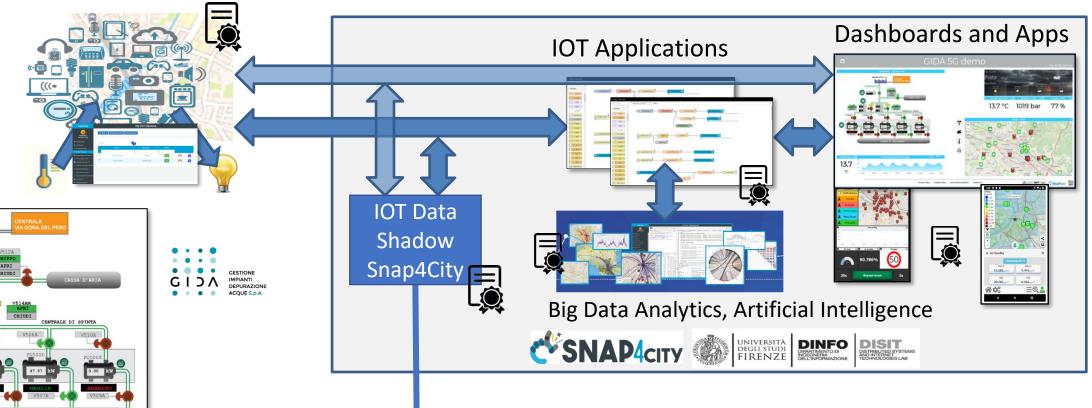






**Smart City** data from many sources





**GESTIONE** 



ModBus to **Snap4City** Gateway Edge

5G network devices









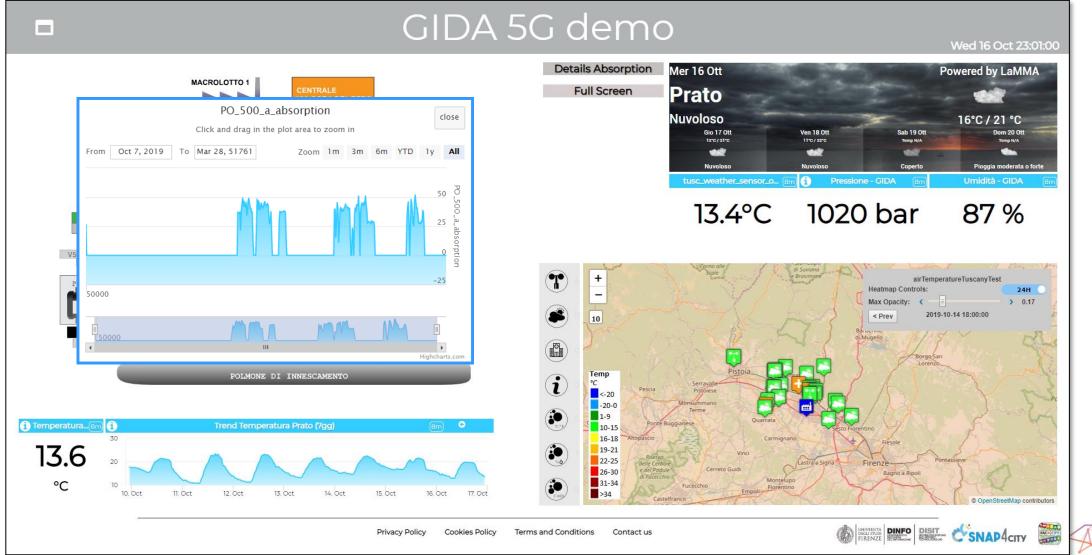


### **Demo UC5 GIDA**









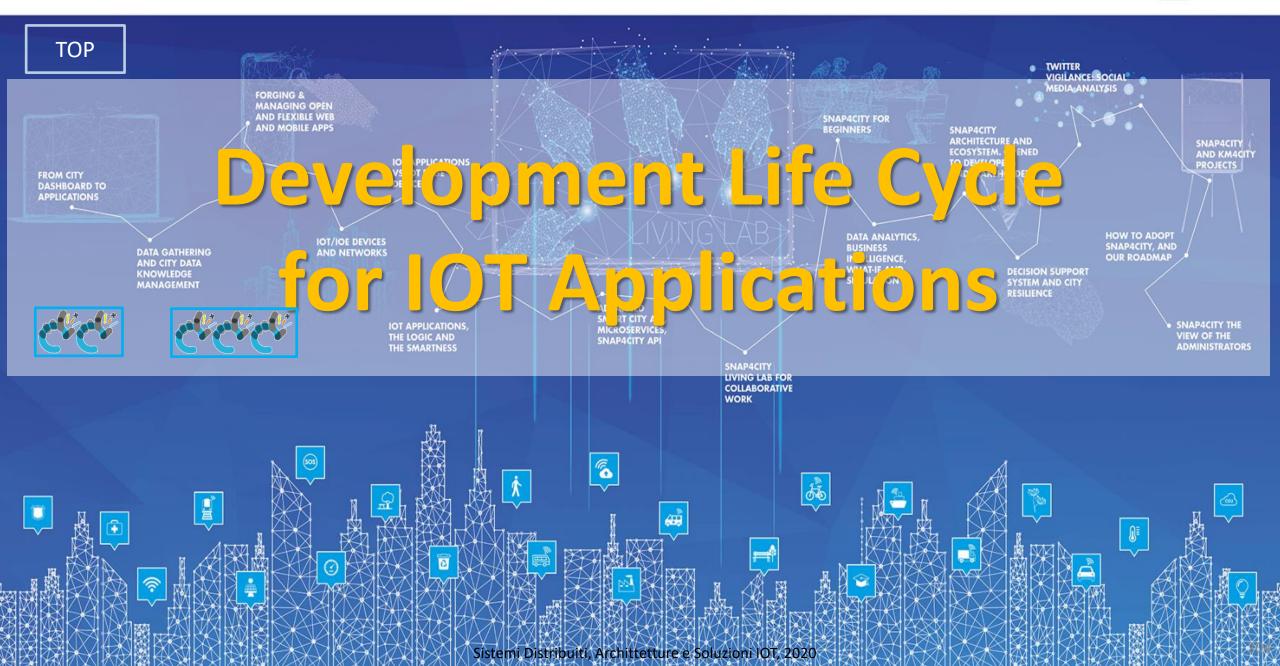






#### **SCALABLE SMART ANALYTIC APPLICATION BUILDER FOR SENTIENT CITIES**



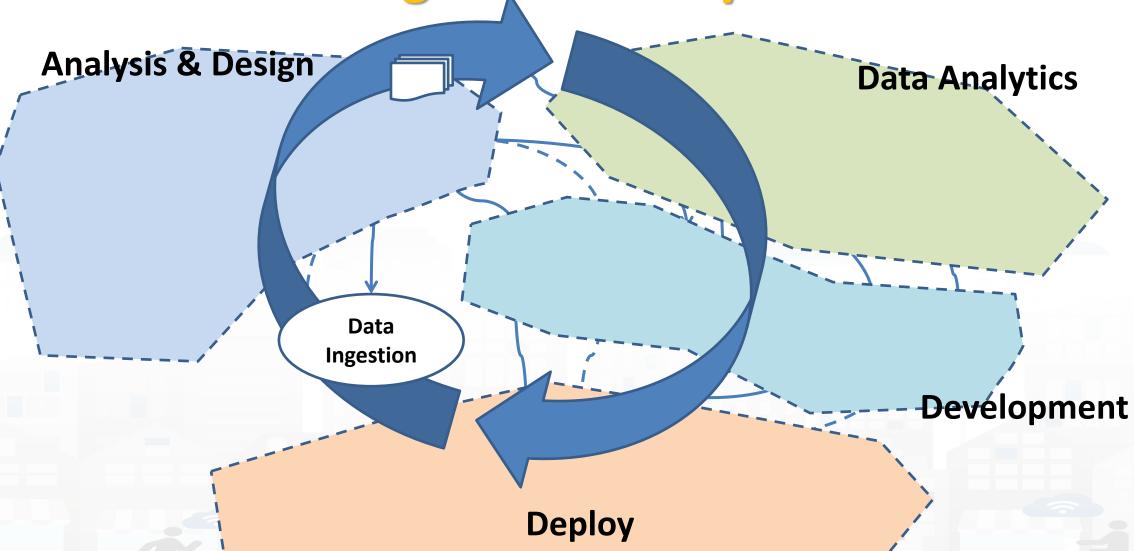














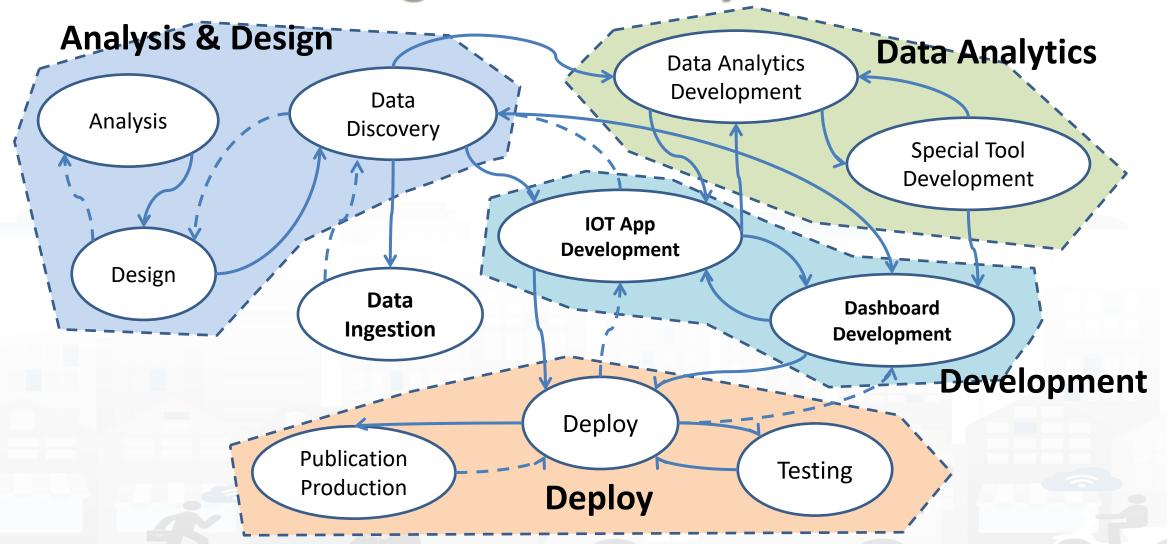








## High level life cycle

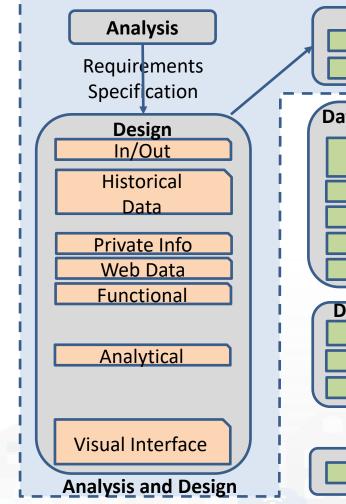


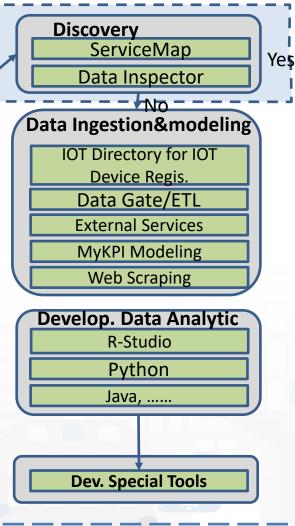


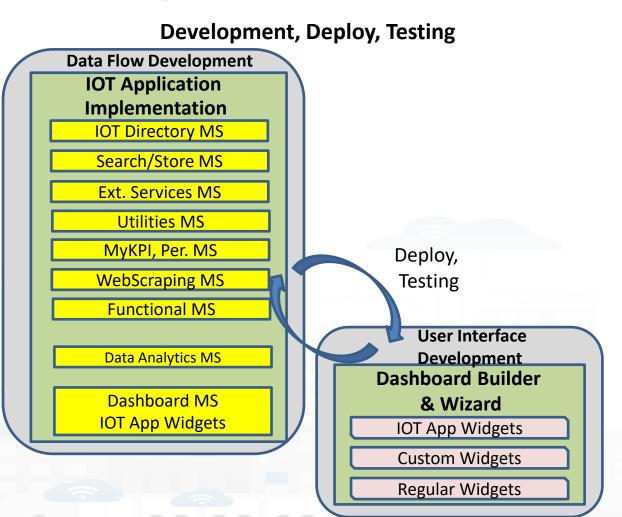








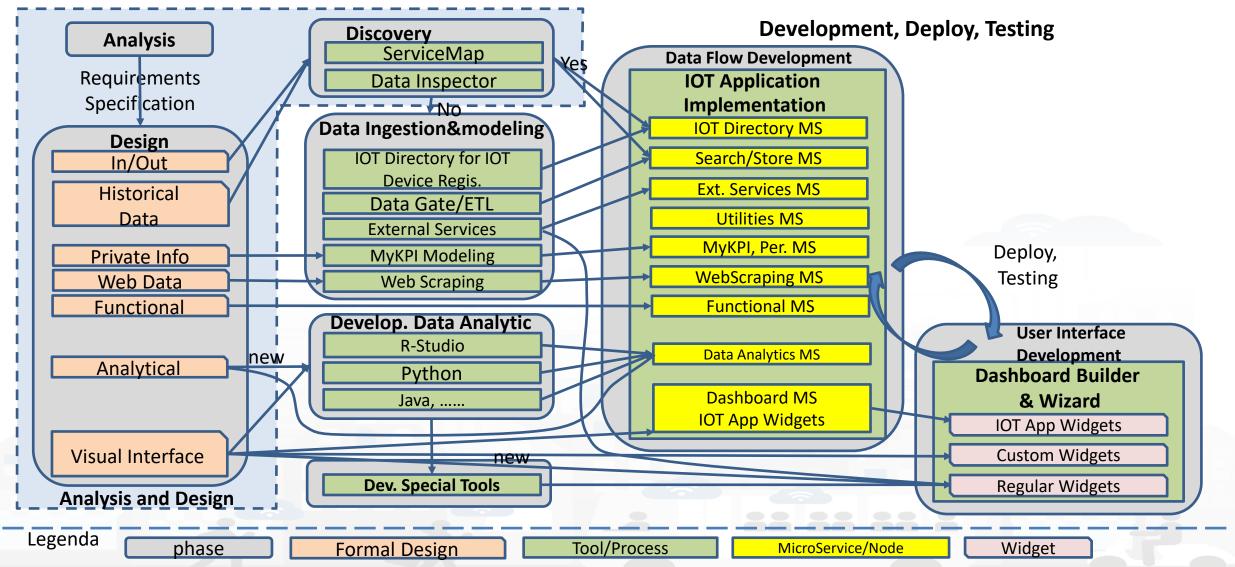












# From Data to Applications and Dashboards



## Sentient City Control Room



### FIRENZE



#### Tue 16 Oct 16:18:39

FÎRÊNZE

DISIT

This dashboard is the main entry point

REPLICATE has received funding from

to access dashbaords realised in the REPLICATE H2020 EC project.

under grant agreement No. 691735.



200

superata la soglia di informazione

39492 Utenti WiFi





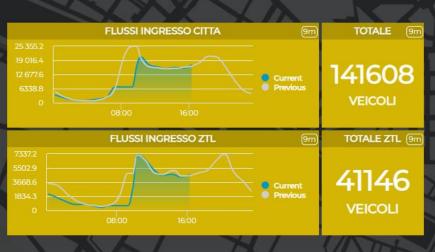


COLONNINE RICARICA

180 INSTALLATE

81.1 % ATTIVE

8.9 % IN USO







#### **MAPPA**



REPLICATE

FLORENCE

DASHBOARD









26 superamenti/anno

56%

Riciclo rifiuto

Rifiuto per abitante 0.629

t/pers/anno

euro/pers

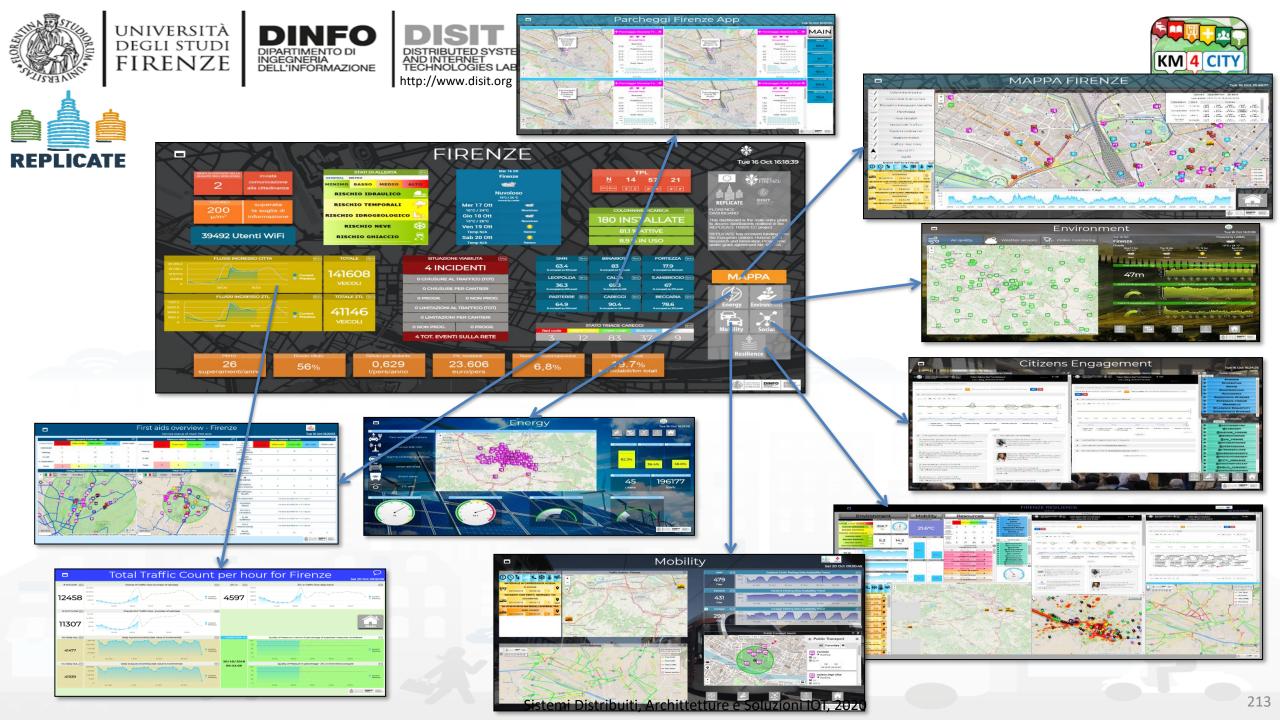
23.606

6,8%

19.7% km ciclabili/km totali









### Firenze Oggi



Fri 25 Oct 23:29:38







COLONNINE RICARICA<...9rr 176 INSTALLATE

71 % ATTIVE

5.1 % IN USO





9	SMN 9m	BINARIO16 9m	FORTEZZA 9m	
	<b>28.7</b> % occupati su 607 posti	55.2 % occupati su 165 posti	27.8 % occupati su 521 posti	
	LEOPOLDA 9m	CALZA 9m	S.AMBROGIO 9m	
	36 % occupati su 300 posti	70.3 % occupati su 148	99.7 % occupati su 379 posti	
	PARTERRE 9m	CAREGGI 9m	BECCARIA 9m	
	34 % occupati su 656 posti	<b>24.9</b> % occupati su 406 posti	98.1 % occupati su 210 posti	
		No. of the last of	and the second second	



n	Nati Italiani (119m	Nati st	ranieri(119m	Dece	eduti (119m	Matrir	moni (119m	Unioni Civil	Ī (119m
	163 ultimo mese consolidato		9 mese	39 ultimo		19 ultimi 7		O ultimi 7 gio	rni
8	Segnalazioni ricevute in att	esa (119m)	In Lavo	razion <del>∉</del> 19m	Risc	olte [119m	Chiuse	senza risoluzion.	(119m
1	1116 ultimo mese		52	24	30	)5		285	
í	Manutenzioni Stradali	(59m)	(1) Verde F	Pubbli(59m	De	ecoro Urban	<b>6</b> 59m	Relitti	(59m
	54 oggi		4	4		6		3	

M	Linea 6 9m	Linea 13 9m
Ž.	3	13
9	min	min
H	Linea 17 9m	Linea 23 9m
Ļ	4	5
Ł	min	min
	Linea 31 9m	Linea 36 9m
Š	19	2
	min	min

Attesa media alla fermata



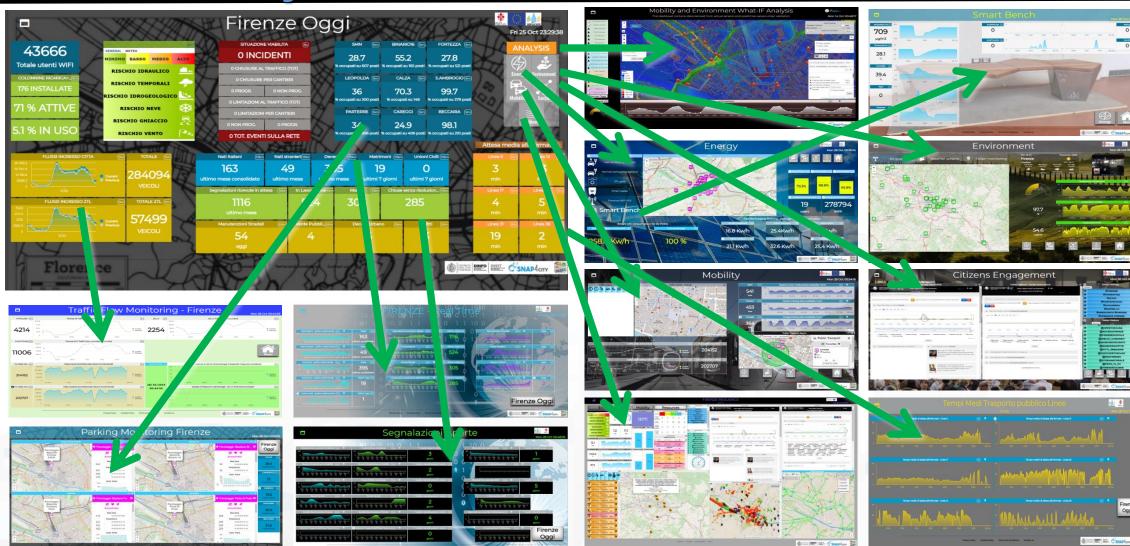






## Smart City Control Room a set of dashboards and tools













**FIRENZE** 









# Data Protection, Personal Data vs GDPR

















## **GDPR:** General Data Protection Regulation

- Users are going to decide to:
  - provide access to who, for do what, until we consent
  - accept terms of use by signed consent for each data
     management service, before was a simple informed consent
- from each service, the user has to be capable to
  - See what the provider collect in terms of its Data Type: traces, logs, paths, profiles, accesses, IOT devices, sensors, maps, etc.
  - Download, delete, inspect each single Data Type
  - Auditing and Revoke access or grant access right to each single Data Type
  - Delete all Data Types in single shot or singularly (forget all about me)

- Correctness
- Transparency
- Security
- Integrity
- Privacy
- Auditing
- ••••



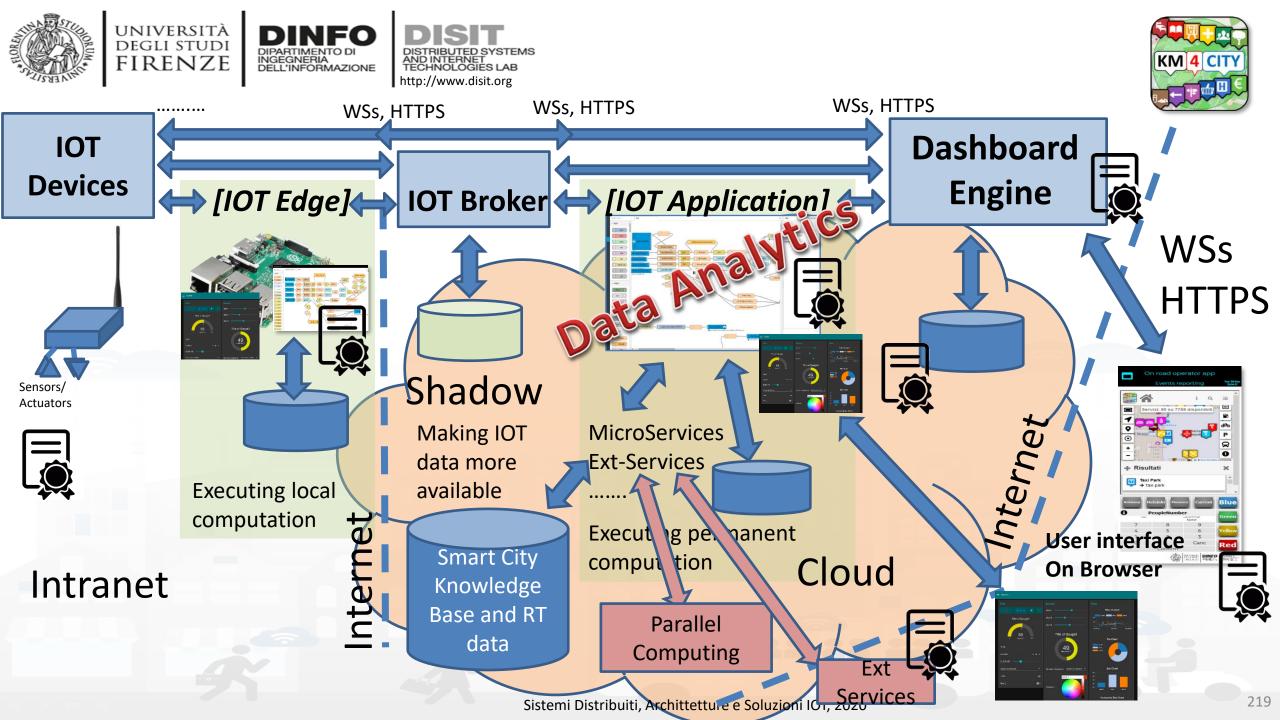




## **GDPR:** General Data Protection Regulation

- If personal data are published by the owner
  - the data have to be released anonymously,
     also in this case they can be revoked at any time:
  - Complexity reside on: distributed vs centralized control, revoke of Votes/scores, comments, .... If they are saved singularly or they already exploited in processing
- GDPR also imposes Technical Constraints such as:
  - Secure connection in any private data exchange
  - Encrypted data store for all private data
  - Decoupling data and personal IDs
  - Allow the Auditing of private data usage
- Relevant taxation is foreseen when rules are violated, % of turnover









WSs, HTTPS



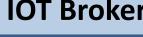
WSs, HTTPS

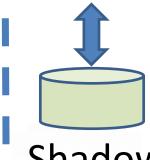




Sensors/ **Actuators** 









Making IOT data more available

> **User Profile** Manager

### **Dashboard (→)** [IOT Edge] **(→)** [IOT Application] **(→)**

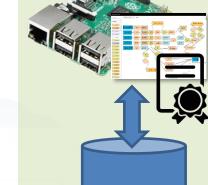
WSs, HTTPS



MicroServices **Ext-Services** 

Executing permanent computation Cloud

**Living Lab Dev Tools** 



Executing local computation

Intranet







WSs **HTTPS** 



**User interface** 

**On Browser** 









## **GDPR Compliant**

## My Personal Data Types

- My profile data and Blogs
- My personal data by IOT hpp
- My IOT sensor data service URI
- My IOT sensor data service GraphID
- My Annotation data
- My IOT Devices
- My IOT Applications
- My Dashboards
- Auditing Access to My Data
- 0

Forget me all!

- Manage Profile and MyPersonalData
- For each Data Type:
  - Start as private → making them public (anonymous) and revoke
  - The Owner is the only one that can: (1) modify values; (2) change the ownership
  - Define/revoke Delegation to Access
  - Delete/forget per Data Type and "me all!".
  - Auditing









## Managing MyPersonalData in secure manner



#### **Examples:**

- 1) Social IOT: A group of friends share some data with other according to GDPR: GPS position, Medical parameters as Glucose, etc.
- 2) saving and retrieve personal sensitive information.
- The users manage their Personal data via personal mobile Dash and IOT App, and configuration on the portal and/or Mobile App







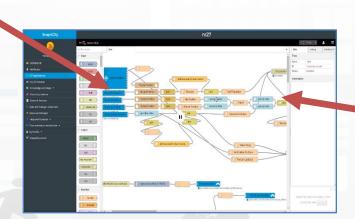


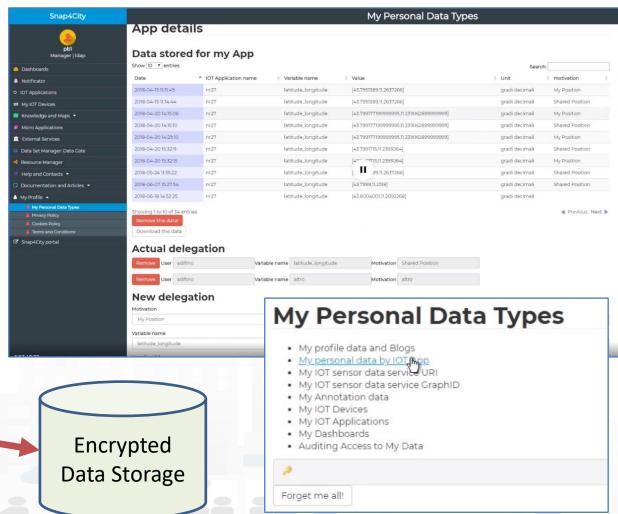
## Managing MyPersonalData in secure manner



#### **Example:**

- Piero shares some data with selected friends according to GDPR: GPS position
- He managed the data via personal mobile Dashboard and IOT Application













## Some Consideration on GDPR

- Complexity of GDPR with end-to-end secure connections
  - IOT Platforms as AWS, Microsoft Azure, Google IOT, etc. are not compliant yet.
  - Smart city GIS platforms as ESRI ArcGIS are not compliant yet.
  - Many Smart City platforms are not compliant yet.
- Limitations are usually applied to simplify the solutions
  - Limiting the number of supported protocols
  - Selling proprietary devices that may be attached on that secure chain
- Snap4City is resulting platform developed for Helsinki and Antwerp to satisfy the above described requirements in Open Source

## Further Reading













- P. Bellini, D. Cenni, M. Marazzini, N. Mitolo, P. Nesi, M. Paolucci, "Smart City Control Room Dashboards: Big Data Infrastructure, from data to decision support", accepted for publication Journal of Visual Languages and Computing, 10.18293/VLSS2018-030
- L. Massai, P. Nesi, G. Pantaleo, "PAVAL: A location-aware virtual personal assistant for re-trieving geolocated points of interest and location-based services", accepted for publication on Journal Engineering Applications of Artificial Intelligence, Elsevier, https://www.sciencedirect.com/science/article/pii/S0952197618301994
- C. Badii, P. Nesi, I. Paoli, "Predicting available parking slots on critical and regular services exploiting a range of open data", IEEE Access, preprint, 2018, https://ieeexplore.ieee.org/abstract/document/8430514/
- P. Bellini, P. Nesi, "Performance Assessment of RDF Graph Databases for Smart City Services", Journal of Visual Language and Computing, Elsevier, 2018. <a href="https://doi.org/10.1016/j.jvlc.2018.03.002">https://doi.org/10.1016/j.jvlc.2018.03.002</a>
- P. Nesi, G. Pantaleo, I. Paoli, I. Zaza, "Assessing the reTweet Proneness of tweets: predictive models for retweeting", Multimedia Tools and Applications, Springer, 2018. <a href="https://link.springer.com/article/10.1007/s11042-018-5865-">https://link.springer.com/article/10.1007/s11042-018-5865-</a> 0 https://link.springer.com/article/10.1007/s11042-018-5865-0
- P. Bellini, D. Cenni, P. Nesi, I. Paoli, "Wi-Fi Based City Users' Behaviour Analysis for Smart City", Journal of Visual Language and Computing, Elsevier, 2017. <a href="http://www.sciencedirect.com/science/article/pii/S1045926X17300083">http://www.sciencedirect.com/science/article/pii/S1045926X17300083</a>
- E. Bellini, P. Ceravolo, P. Nesi, "Quantify resilience enhancement of UTS through exploiting connected community and internet of everything emerging technologies", 2017, <a href="http://hdl.handle.net/2158/1105460">http://hdl.handle.net/2158/1105460</a>, ACM TRANSACTIONS ON INTERNET TECHNOLOGY https://dl.acm.org/citation.cfm?id=3137572
- V. Grasso, A. Crisci, M. Morabito, P. Nesi, G. Pantaleo, "Public crowdsensing of heat waves by social media data", Adv. Sci. Res., 14, 217-226, <a href="https://doi.org/10.5194/asr-14-217-2017">http://doi.org/10.5194/asr-14-217-2017</a>, 2017, 2017, 2017, 2017, 10.5194/asr-14-217-2017. sci-res.net/14/217/2017/









- A. Crisci, V. Grasso, P. Nesi, G. Pantaleo, I. Paoli, I. Zaza, "Predicting TV programme Audience by Using Twitter Based Metrics", Multimedia Tools and Applications, springer. 10.1007/s11042-017-4880-x, 2017 https://link.springer.com/article/10.1007/s11042-017-4880-x
- C. Badii, P. Bellini, D. Cenni, A. Difino, P. Nesi, M. Paolucci, Analysis and Assessment of a Knowledge Based Smart City Architecture Providing Service APIs, Future Generation Computer Systems, Elsevier, 2017, http://dx.doi.org/10.1016/j.future.2017.05.001
- P. Nesi, G. Pantaleo, M. Tenti, "Geographical Localization of Web-Visible Human Activities by employing Natural Language Processing, Pattern Matching and Clustering Based Solutions", Journal: Engineering Applications of Artificial Intelligence, Elsevier. 10.1016/j.engappai.2016.01.011 http://dx.doi.org/10.1016/j.engappai.2016.01.011
- P. Bellini, I. Bruno, P. Nesi, N. Rauch, "Graph Databases Methodology and Tool Supporting Index/Store Versioning", JVLC, Journal of Visual Languages and Computing, Elsevier, 2015doi:10.1016/j.jvlc.2015.10.018 http://www.sciencedirect.com/science/article/pii/S1045926X15000750
- P. Nesi, G. Pantaleo and G. Sanesi, "A Hadoop Based Platform for Natural Language Processing of Web Pages and Documents", JVLC, Journal of Visual Languages and Computing, Elsevier. 11-11-2015, http://dx.doi.org/10.1016/j.jvlc.2015.10.017
- P. Bellini, M. Benigni, R. Billero, P. Nesi and N. Rauch, "Km4City Ontology Building vs Data Harvesting and Cleaning for Smart-city Services", International Journal of Visual Language and Computing, Elsevier, 2014, http://dx.doi.org/10.1016/j.jvlc.2014.10.023,
- P. Bellini, P. Nesi, A. Venturi, "Linked Open Graph: browsing multiple SPARQL entry points to build your own LOD views", International Journal of Visual Language and Computing, Elsevier, 2014, DOI information: http://dx.doi.org/10.1016/j.jvlc.2014.10.003,













- P. Bellini, S. Bilotta, D. Cenni, P. Nesi, M. Paolucci, M. Soderi, "Knowledge Modeling and Management for Mobility and Transport Applications", IEEE TeC4C'18, 1st International Workshop on Technology Convergence for Smart Cities, Philadelphia, PA, USA
- P. Nesi, G. Pantaleo, M. Paolucci, I. Zaza, "Auditing and Assessement of data traffic flows in an IoT Architecture", IEEE TeC4C'18, 1st International Workshop on Technology Convergence for Smart Cities, Philadelphia, PA, USA
- C. Badii, E. G. Belay, P. Bellini, D. Cenni, M. Marazzini, M. Mesiti, P. Nesi, G. Pantaleo, M. Paolucci, S. Valtolina, M. Soderi, I. Zaza, "Snap4City: Smart City IOT/IOE Platform", Int. Conf. IEEE Smart City Innovation, Cina 2018, IEEE Press.
- P. Bellini, S. Bilotta, P. Nesi, M. Paolucci, M. Soderi, "Real-Time Traffic Estimation of Unmonitored Roads", IEEE-DataCom'2018, Athen, 2018
- M. Azzari, C. Garau, P. Nesi, M. Paolucci, P. Zamperlin, "Smart City Governance Strategies to better move towards a Smart Urbanism", The 18th International Conference on Computational Science and Its Applications (ICCSA 2018), July 2 5, 2018 in Melbourne, Australia in collaboration with the Monash University, Australia.
- P. Nesi, M. Paolucci, "Supporting Living Lab with Life Cycle and Tools for Smart City Environments", The 24th International DMS
  Conference on Visualization and Visual Languages, DMSVIVA 2018, Hotel Pullman, Redwood City, San Francisco Bay, California, USA,
  June 29 30, 2018
- P. Bellini, D. Cenni, M. Marazzini, N. Mitolo, P. Nesi, M. Paolucci, "Smart City Control Room Dashboards Exploiting Big Data Infrastructure", The 24th International DMS Conference on Visualization and Visual Languages, DMSVIVA 2018, Hotel Pullman, Redwood City, San Francisco Bay, California, USA, June 29 30, 2018
- P. Bellini, S. Bilotta, P. Nesi, M. Paolucci, M. Soderi, "Traffic Flow Reconstruction from Scattered Data", IEEE SMARTCOMP, IEEE international conference on smart computing, 18-20 June, Taormina, Sicily, Italy. 2018
- P. Nesi, P. Bellini, M. Paolucci, I. Zaza, "Smart City architecture for data ingestion and analytics: processes and solutions", IEEE BigDataService 2018, Bamberg, Germany, March 26 29, 2018.
- D. Cenni, P. Nesi, G. Pantaleo, I. Zaza, "Twitter Vigilance: a Multi-User platform for Cross-Domain Twitter Data Analytics, NLP and Sentiment Analysis", IEEE international Conference օր Տրբ Տրթուդ ընկչ գրվ լիդությանն մասին 7, 25 թթ Francisco.









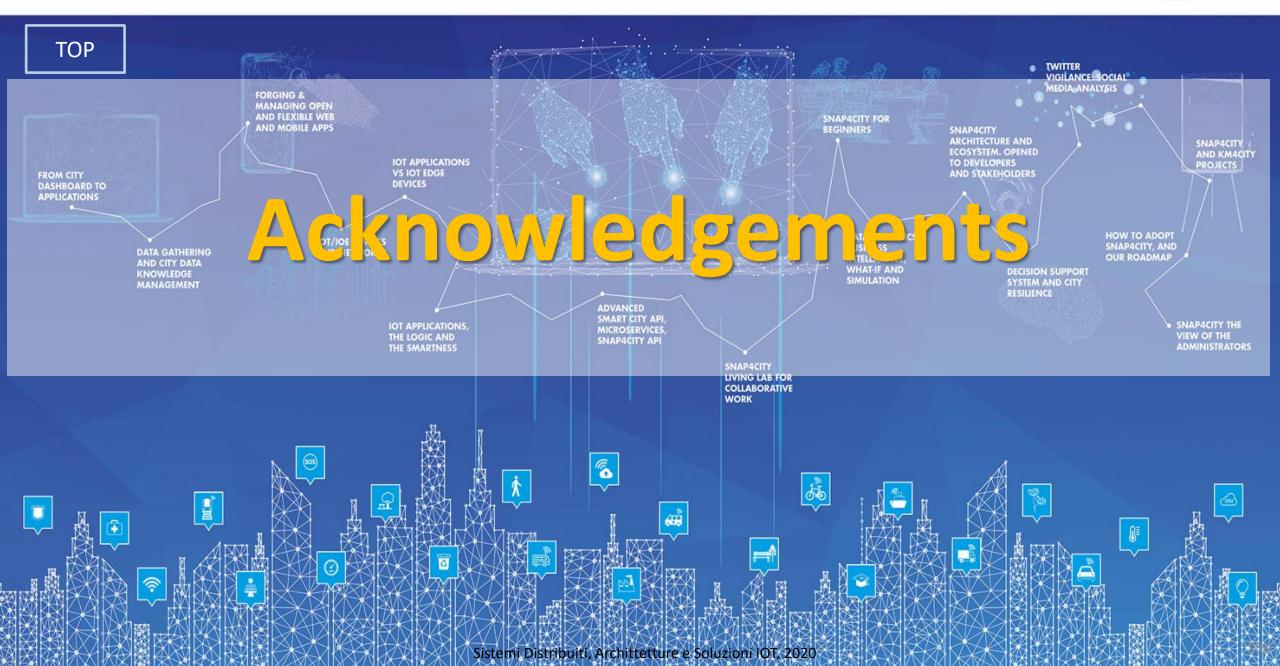


## references

- Https://www.snap4city.org
  - It contains about 30 articles, 20 video and 150 Tutorials about the platforms
- Https://www.km4city.org
  - If contains about video and a number of technical manuals

#### **SCALABLE SMART ANALYTIC APPLICATION BUILDER FOR SENTIENT CITIES**





## Acknowledgements

- Thanks to the European Commission for founding. All slides reporting logo of Snap4City <a href="https://www.snap4city.org">https://www.snap4city.org</a> of Select4Cities H2020 are representing tools and research founded by European Commission for the Select4Cities project. Select4Cities has received funding from the European Research Council (ERC) under the European Union's Horizon 2020 research and innovation Programme (grant agreement n° 688196)
- TRAFAIR is a CEF project. All slides reporting logo of TRAFAIR project are representing tools and research founded by the EC on CEF programme http://trafair.eu/
- Thanks to the European Commission for founding. All slides reporting logo of **REPLICATE H2020** are representing tools and research founded by European Commission for the REPLICATE project. **REPLICATE** has received funding from the European Research Council (ERC) under the European Union's Horizon 2020 research and innovation Programme (grant agreement n° 691735).
- Thanks to the European Commission for founding. All slides reporting logo of RESOLUTE H2020 are representing tools and research founded by European Commission for the RESOLUTE project. RESOLUTE has received funding from the European Research Council (ERC) under the European Union's Horizon 2020 research and innovation Programme (grant agreement n° 653460).
- Thanks to the MIUR for co-founding and to the University of Florence and companies involved. All slides reporting logo of **Sii-Mobility** are representing tools and research founded by MIUR for the Sii-Mobility SCN MIUR project.
- **Km4City** is an open technology and research line of DISIT Lab exploited by a number of projects. Some of the innovative solutions and research issues developed into projects are also compliant and contributing to the Km4City approach and thus are released as open sources and are interoperable, scalable, modular, standard compliant, etc.







Horizon 2020
European Union Funding
for Research & Innovation





INEA CEF-TELECOM Project funded by European Union





Horizon 2020 European Union Funding for Research & Innovation



























(2016-19)...2022 Sii-Mobility Km4City 1.6.6 IOT/IOE 2013 Km4City SII-MOBILITY SCN **Ontology 1.1 Km4City 1.6.2** - User engagement 2020 - Bike Sharing 8 - Tuscany - Infomobility - Data Analytics ++ Node-RED Road Graph - Mobile App Social Predictions - Smart Energy SELECT - Mobility - Routing OBD2 - Sustainable Mobility - culture, tourism - Multimodality SNAP4city Control Room 2018 - Events Dashboard - Parking 2016 SELECT H2020 - Services (2017-19) **MOSAIC** for Cities - Linked open graph - IOT/IOE, IOT App Km4City 1.5 (2018-20)- Mobility (2016-21)- Living Lab Reverberi Enetec 2014 Demand / Offer Maker Support H2020 **REPLICATE** (2015-18)Analytics and - IOT Edge - Smart City IOT Strategy resolute **Km4City 1.6.4** - Weather - GDPR bee smart city Forecast - Privacy & Security Sii-Mobility H2020 - Real Time Wi-Fi Origin-Destination (2018-21)(2017-20)- Entertainment - Resilience and trajectories 5G tech - Events **Decision Support** - Traffic Reconstruction Energy - LOD Smart First Aid - Offer Analysis - Smart Waste GREEN FIELD PEAS Industry 4.0 **Y**ckan User Behaviour Soda4.0 - OBU, smart devices **Synoptics** Analysis, predictions 2017 - Risk Analysis Traffic and Mobility EØ15 - Twitter Vigilance (2016-19) Impact on Pollution TRAFAIR CEF - Social Media 0000 digital ecosystem - NOX predictions (2018-21)Analytics, Sentiment 2015 **GHOST SIR** - Sardinia Region Analysis **Smart City GREEN IMPACT** Strategies and plan POR FESR 2014-2020 **S**FIWARE - Industry 4.0 Km4City 1.4 **EUROPEAN OPEN** - Critical Plant **SCIENCE CLOUD** DISIT lab roadmap vs model and tools' usage - Monitoring









#### CONTACT

DISIT Lab, DINFO: Department of Information Engineering Università degli Studi di Firenze - School of Engineering

Via S. Marta, 3 - 50139 Firenze, ITALY https://www.disit.org









Email: snap4city@disit.org

Office: +39-055-2758-515 / 517

Cell: +39-335-566-86-74 Fax.: +39-055-2758570









